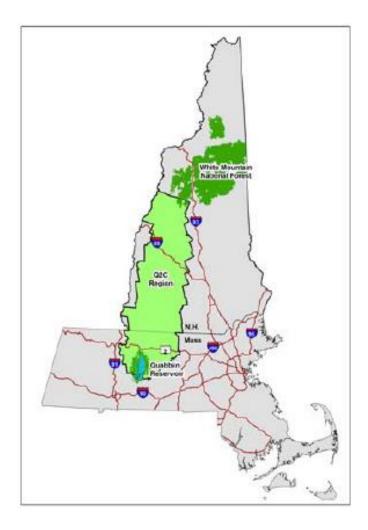
1	THE STATE OF NEW HAMPSHIRE
2 3	SITE EVALUATION COMMITTEE
4 5	Docket No. 2015 – 02
6 7	Do. Antein Wind Fnougy II C
8	Re: Antrim Wind Energy, LLC
9	
10	
11	
12	
13	
14	
15	
16	
17	
18	PRE-FILED TESTIMONY OF CHRIS WELLS, EXECUTIVE DIRECTOR
19	PISCATAQUOG LAND CONSERVANCY
20	
21	
22	
23	
24 25	
25 26	
20 27	
28	
29	
30	
31	
32	
33	
34	
35	
36	
37	
38	
39	
40	
41	
42	
43 44	
44 45	
4 <i>5</i> 46	
TU	

- 1 Q: Please state your name for the record.
- 2 A: Chris Wells
- 3 **Q:** Where do you live?
- 4 A: Wilmot, NH
- 5 Q: What is the purpose of this testimony?
- 6 A: To explain about the Quabbin to Cardigan Partnership as context for the site on
- 7 which the Antrim Wind project is being proposed.
- 8 Q: Do you or your organization have a position on the Antrim Wind proposal to
- 9 site a wind farm in Antrim?
- 10 A; No. I am testifying as a private citizen, and doing so solely to provide
- 11 information to the SEC.
- 12 Q: Did anyone help you develop your pre-filed testimony?
- 13 A: Yes, Charles Levesque assisted me in developing the testimony.
- 14 Q: Could you briefly outline your education?
- 15 A: I hold a B.A. in History from Wesleyan University (1989), and a Masters of
- 16 Urban Planning from CUNY-Hunter College (2001).
- 17 Q: What is the document found at the CW-Exhibit A?
- 18 A: Exhibit A is my resume.

- 1 Q: Are you presently employed?
- 2 A: Yes. I am the President/Executive Director of the Piscataquog Land
- 3 Conservancy.
- 4 Q: How long have you been with the Conservancy?
- 5 A: I have worked for the Conservancy since August 2014.
- 6 Q: What is the geographic scope of the Conservancy's work?
- 7 A: The Conservancy is a land trust that works in 23 municipalities that comprise the
- 8 watersheds of the Piscataquog, Souhegan and NashuaRivers in New Hampshire.
- 9 Q: Does this area include the Town of Antrim?
- 10 A: No.
- 11 Q: Where did you work before the Piscataquog Land Conservancy and for how
- 12 **long?**
- 13 A: I worked for the Society for the Protection of NH Forests (SPNHF) for twelve years
- prior to joining the Conservancy staff.
- 15 Q: During your time at the SPNHF, did you become familiar with the Quabbin to
- 16 Cardigan Partnership?
- 17 A: Yes, I became its Coordinator and held that position from 2003 to 2014.
- 18 Q: What did you do as Coordinator for the Partnership?
- 19 A: I facilitated the activities of the Partnership's member organization towards the
- organization's goals.
- 21 Q: What is the Quabbin to Cardigan Partnership all about?
- 22 A: Launched in 2003, the Quabbin-to-Cardigan Partnership (Q2C) is a collaborative,
- 23 landscape-scale effort to conserve the Monadnock Highlands of north-central

- 1 Massachusetts and western New Hampshire. The two-state region spans one hundred
- 2 miles from the Quabbin Reservoir northward to Mount Cardigan and the White Mountain
- 3 National Forest, and is bounded to the east and west by the Merrimack and Connecticut
- 4 River Valleys. Encompassing approximately two million acres, the Quabbin to Cardigan
- 5 region is one of the largest remaining areas of intact, interconnected, ecologically
- 6 significant forest in New England, and is a key headwater of the Merrimack and
- 7 Connecticut rivers. The Q2C region's forests collect and naturally filter drinking water
- 8 for nearly 200 cities and towns, including the City of Boston. Habitat conservation in the
- 9 region is a high priority for both the Massachusetts and New Hampshire Wildlife Action
- 10 Plans, and the region's interconnected forests could also prove an important north-south
- 11 corridor for wildlife adapting their ranges to a changing climate. Its managed timberlands
- are an important source of forest products and renewable energy, and are a highly-
- efficient carbon sink. The region contains numerous public and private recreation areas
- and several well-maintained long-distance hiking trails, including a portion of the 190-
- 15 mile Metacomet-Monadnock-Mattabesett Trail System, which has received National
- 16 Scenic Trail designation.
- 17 Q: Could you describe the area of the Quabbin to Cardigan with a map?
- 18 A: The following map shows the area:



Q: How does the Quabbin to Cardigan work towards its goal of conserving this

3 region?

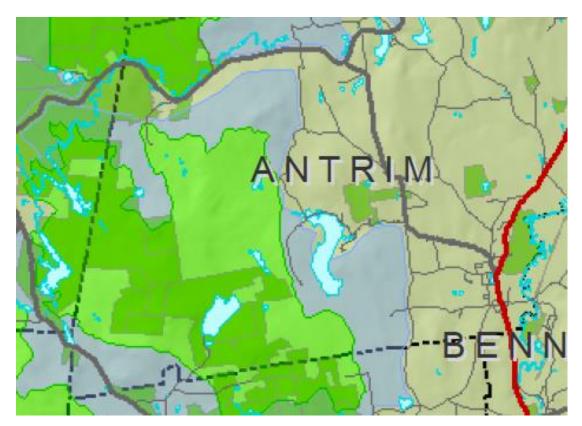
1

2

- 4 A: The Quabbin-to-Cardigan (Q2C) Partnership is a collaborative effort of 27 private
- 5 organizations and public agencies working on land conservation in the two Q2C states.
- 6 The Q2C partners meet quarterly to coordinate public and private finance efforts,
- 7 communications, conservation planning, and real estate work–including reviewing
- 8 projects seeking partnership endorsement. The Q2C Partnership also makes grants
- 9 (\$20,000 max per project) to fund land protection and trail projects in the region. The
- 10 Q2C Initiative does not protect land directly; its member organizations do. Land is
- conserved strictly on willing-seller basis through a combination conservation easements

- 1 and land acquisitions, managed by private owners, conservation organizations and public
- 2 agencies. The Q2C partners share a vision of consolidating the permanent protection of
- 3 the region's most ecologically significant forest blocks, and key connections between
- 4 <u>them</u> for wildlife passage and human recreation. Q2C partners worked for more than
- 5 three years to develop the Quabbin-to-Cardigan conservation plan, which combines state-
- 6 of-the-art natural resource science and the consensus vision of the Q2C partner
- 7 organizations.
- 8 Q: Is Antrim and the area being considered for a wind farm within the Quabbin to
- 9 Cardigan area?
- 10 A: Yes.
- 11 Q: Does the Quabbin to Cardigan Partnership identify priority lands that should be
- 12 protected within the area?
- 13 A: Yes. The Partnership has developed a set of priority lands for protection within the
- overall Quabbin to Cardigan area based on a sophisticated model that identifies the
- special resources contained in the lands of the area such as high value wildlife habitat,
- large unfragmented forest areas, watershed areas, scenic locations, productive forest areas
- and other attributes. Completed in 2007, the Quabbin to Cardigan conservation plan that
- is the result of this modeling and organizational consensus has identified approximately
- 19 600,000 acres of core conservation focus areas that represent the region's most
- 20 ecologically significant forests. These conservation focus areas represent about 30
- 21 percent of the two-million-acre region, and at the time of the Q2C plan's completion,
- were approximately 39 percent protected. An additional 400,000 acres, or another 21

- 1 percent of the region, have been identified as "supporting landscapes" that buffer and link
- 2 the core areas, and were at the time of the plan's completion about 26 percent protected.
- 3 Q: Is the area proposed for the Antrim wind farm one of the priority areas
- 4 identified for protection?
- 5 A: Yes. The area proposed for the wind farm is a core conservation focus area in the
- 6 plan.
- 7 Q: Do you have a map of that designation for the area in Antrim?
- 8 A: See below (light green is core, blue is supporting and darker green is protected lands):



- 10 Q: Why was this area identified for protection in Antrim?
- 11 A: Again, it is part of large area of unfragmented forest that stretches into Stoddard and
- has a combination of high value resources identified in the Quabbin to Cardigan
- 13 Conservation Plan.

9

1

Q: What will happen if the wind farm is built in this area?

2	A: Building a wind farm in this area could negatively affect the conservation attributes
3	of the area designated and identified in the Quabbin to Cardigan conservation plan.
4	Q: Do you have anything else to add to your testimony?
5	A: Yes, briefly, I want to point out that about half the core conservation area identified
6	in the Quabbin to Cardigan conservation plan in Antrim is already protected through the
7	efforts of the private and public sector and the investment of millions of dollars in
8	federal, state and private sector funding. This is further testament to the importance of
9	the area for permanent conservation.
10	Q: Is there anything else you would like to add?
11	A: No, that concludes my testimony.
12	
13	
14	
15	
16	
17	
18	
19	
20	
21	
22	
23	
24	
25 26	
20 27	
28	
29	
30	
31	
32	
33	
34	

2		
3		Exhibit List
4 <b>C</b>	W Exh A	Wells Resume
5 <b>C</b>	W Exh B	Quabbin to Cardigan Fact Sheet
6 <b>C</b>	W Exh C	Quabbin to Cardigan detailed brief
7 <b>C</b>	W Exh D	Q2C Conservation Plan map

#### **CHRISTOPHER WELLS**

Curriculum Vitae, May 2016

#### **EMPLOYMENT**

Aug 2014 -- PISCATAQUOG LAND CONSERVANCY

Regional Conservation Org.

New Boston, NH

President/Executive Director

Responsible for overall leadership and administration of the organization, project and operating fundraising, communications and outreach. Also plays a very active role in land conservation project selection, transaction

structure and funding strategy.

SOCIETY FOR THE PROTECTION OF NH FORESTS

Statewide Conservation Org.

Concord, NH

Dec 2010--July 2014

Present

Senior Director for Strategic Projects - Policy

Cross-departmental leadership position responsible for the overall design, funding and organizational execution of the Forest Society's regional land conservation strategies. Position included leadership and management of Quabbin-to-Cardigan and Merrimack conservation partnerships. Position also integrated several ongoing government relations functions including continued leadership of Forest Society's work

advocating for federal and state land conservation funding, wind energy policy, etc.

Nov 2002--

**Director of Policy** 

Nov 2010 Represented the Forest Society on legislation, budget items and other conservation policy issues at the federal,

state and local level, with an emphasis on public funding for land conservation. Acted as the Forest Society's lead on securing public funds for the organization's major land conservation projects, and coordinated cross-departmental work on these projects. Coordinated the Quabbin to Cardigan Partnership (Q2C), a public–private collaborative working on land protection in the Monadnock Highlands of western

New Hampshire and central Massachusetts.

Mar 1995--

TRUST FOR PUBLIC LAND

National Conservation Org.

New York, NY

Music & Arts School

Nov 2002 **Program Director, Conservation Finance** 

Oct 1999-Nov 2002—was responsible for Trust for Public Land's (TPL) state, county and local Conservation Finance program in 8-state Mid-Atlantic Region. TPL's Conservation Finance program uses political tools and methods to maximize public funding for land conservation, through both legislative lobbying and ballot

measure work.

Manager of Foundation Support

Mar 1995-Sept 1999— was responsible for managing foundation and corporate fundraising in Mid-Atlantic Region.

Mar 1993-- THIRD STREET MUSIC SCHOOL

Jan 1995 **Development Assistant** New York, NY

Oct 1991-- ABRAMS '92 US Senate Campaign

Dec 1992 **Deputy Administrative Director & Volunteer Coordinator** New York, NY

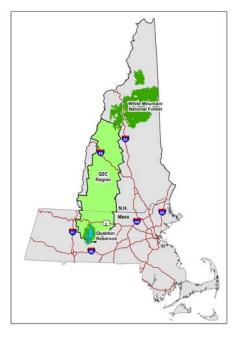
#### **EDUCATION**

Sep 1998-- HUNTER COLLEGE, CUNY New York, NY

Jun 2001 Master of Urban Planning

Sep 1985-- **WESLEYAN UNIVERSITY** Middletown, CT

Jun 1989 Bachelor of Arts--History



# Q2C

# The Quabbin-to-Cardigan Partnership

A Public-Private Partnership Conserving the Monadnock Highlands of New Hampshire & Massachusetts

Launched in 2003, the Quabbin-to-Cardigan Partnership (Q2C) is a collaborative, landscape-scale effort to conserve the Monadnock Highlands of north-central Massachusetts and western New Hampshire. The two-state region spans one hundred miles from the Quabbin Reservoir northward to Mount Cardigan and the White Mountain National Forest, and is bounded to the east and west by the Merrimack and Connecticut River Valleys. Encompassing approximately two million acres, the Quabbin to Cardigan region is one of the largest remaining

areas of intact, interconnected, ecologically significant forest in New England, and is a key headwater of the

Merrimack and Connecticut rivers. The Q2C region's forests collect and naturally filter drinking water for nearly 200 cities and towns, including the City of Boston. Habitat conservation in the region is a high priority for both the Massachusetts and New Hampshire Wildlife Action Plans, and the region's interconnected forests could also prove an important north-south corridor for wildlife adapting their ranges to a changing climate. Its managed timberlands are an important source of forest products and renewable energy, and are a highly-efficient carbon sink. The region contains numerous public and private recreation areas and several well-maintained long-distance hiking trails, including a portion of the 190-mile Metacomet-Monadnock-Mattabesett Trail System, which is currently under consideration for National Scenic Trail designation.



#### A Forest on the Edge

The predominately rural Q2C region is a last frontier in the suburbanization of central New England (see Forests on the Edge, USFS, 2005). The Q2C's private forests are undergoing widespread subdivision into smaller tracts; some areas are already experiencing significant development and unsustainable timber harvesting. If present trends continue with no parallel effort to conserve large forest ownerships while they are still relatively intact, the result will be the irreversible fragmentation of the region's forests, and degradation of its exceptional habitat, watershed, recreational and economic values.

#### Conserving a Landscape, Working Together

The Quabbin-to-Cardigan Partnership is a collaborative effort of 27 private organizations and public agencies working on land conservation in the two Q2C states. The Q2C partners meet quarterly to coordinate public and private finance efforts, communications, conservation planning, and real estate transaction work—including reviewing projects seeking partnership endorsement. The Q2C Initiative does not protect land directly; its member organizations do. Land is conserved strictly on a willing-seller basis through a combination of conservation easements and land acquisitions,



managed by private owners, conservation organizations and public agencies. The Q2C partners share a vision of consolidating the permanent protection of the region's most ecologically significant forest blocks, and key connections between them for wildlife passage and human recreation. Q2C partners worked for more than three years to develop the Quabbin-to-Cardigan conservation plan, which combines state-of-the-art natural resource science and the consensus vision of the Q2C partner organizations. Completed in 2007, the Q2C plan has identified approximately 600,000 acres of core conservation focus areas that represent the region's most ecologically significant forests. These conservation focus areas represent about 30 percent of the two-million-acre region, and are currently 39 percent protected. An additional 400,000 acres, or another 21 percent of the region, have been identified as "supporting landscapes" that buffer and link the core areas, and are currently 26 percent protected.



#### What You Can Do

As a purely voluntary conservation effort, the Quabbin-to-Cardigan Partnership can succeed only with the help and support of landowners who love their land and wish to see it conserved. In some cases, tax incentives and funding opportunities may be available to help private landowners protect their land. To learn more about your conservation options, contact one of the Quabbin-to-Cardigan partners listed below. Together, we can ensure that the forested landscape of the Monadnock Highlands will be here for generations to come.

#### To Learn More:

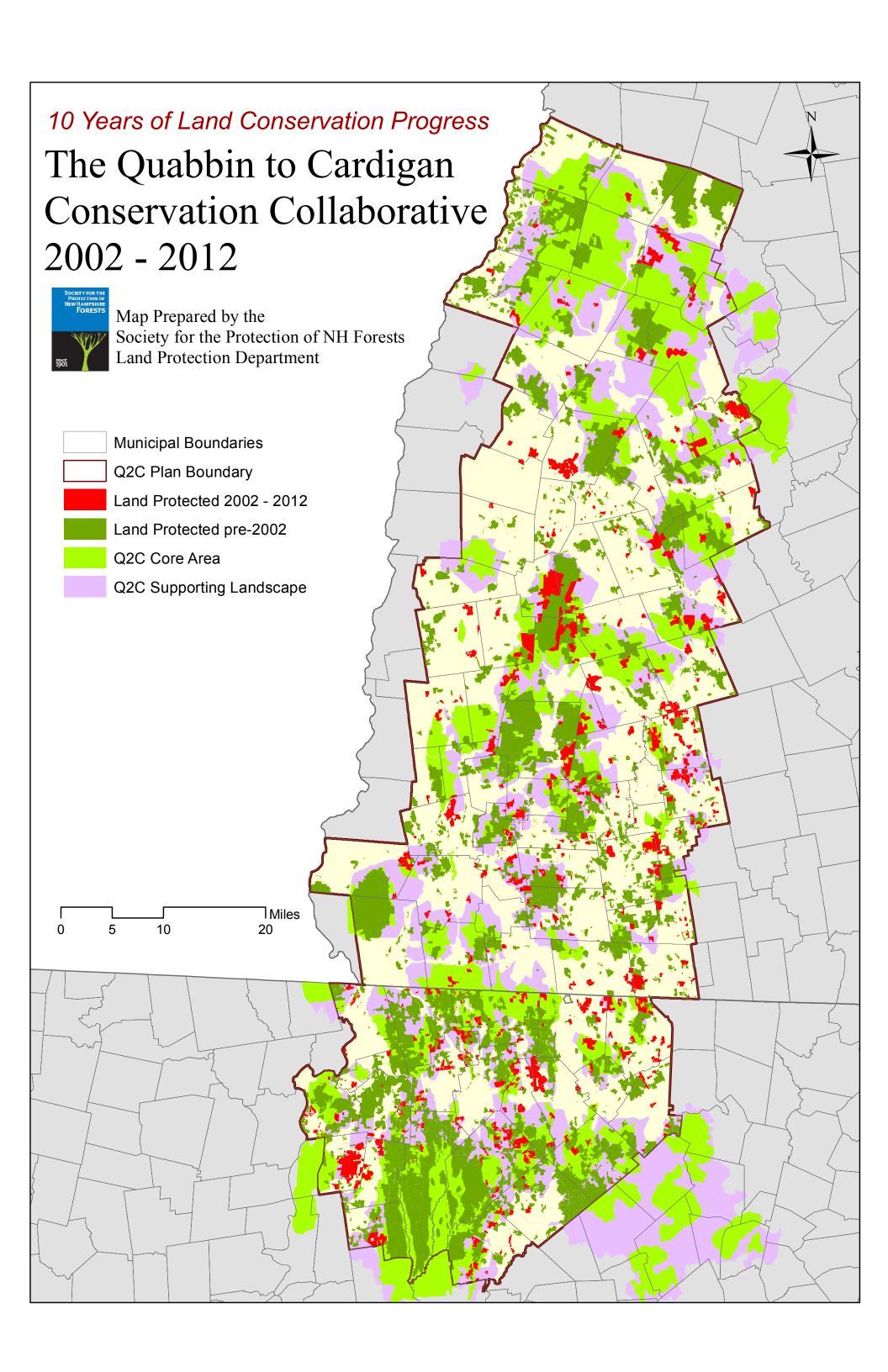
In NH: Chris Wells, Society for the Protection of NH Forests Phone: (603) 224-9945 x355 Email: <a href="mailto:cwells@forestsociety.org">cwells@forestsociety.org</a> In MA: Jay Rasku, North Quabbin Regional Landscape Partnership

Phone: (978) 248-2118 Email: info@nqpartnership.org

Q2C partner organizations include the Appalachian Mountain Club, Audubon Society of New Hampshire, Ausbon Sargent Land Preservation Trust (NH), East Quabbin Land Trust (MA), Franklin Regional Council of Governments (MA), Harris Center for Conservation Education (NH), Harvard Forest (MA), Highstead, Land Trust Alliance, Massachusetts Audubon Society, Massachusetts Dept. of Fish & Game, Massachusetts Dept. of Conservation & Recreation, Monadnock Conservancy (NH), Montachusett Regional Planning Commission (MA), Mount Grace Land Conservation Trust (MA), The Nature Conservancy, New England Forestry Foundation, New Hampshire DRED - Division of Forests & Lands, New Hampshire Fish and Game Department, North County Land Trust (MA), North Quabbin Regional Landscape Partnership (MA), Society for the Protection of New Hampshire Forests, Southwest Region Planning Commission (NH), Trust for Public Land, The Trustees of Reservations (MA), Upper Valley Land Trust (NH), U.S. Fish & Wildlife Service.

For downloadable maps and other information, visit <a href="www.q2cpartnership.org">www.q2cpartnership.org</a>.

Photo Credits: page 1: Jerry Monkman, Ecophotography.com; Page 2: Chris Wells





# **Quabbin to Cardigan Conservation Plan**

Technical Report 2008

Prepared for the Quabbin to Cardigan Partnership by Dan Sundquist, Director of Land Conservation Planning The Society for the Protection of NH Forests



#### **Introduction**

This document chronicles the development of the Quabbin to Cardigan strategic conservation plan. It begins in the early days of the Quabbin to Cardigan project in 2003 when an overarching vision was crafted by the stakeholders that distilled the shared goal of the Q2C conservation plan: "to identify and protect large forest blocks with significant embedded ecological features." In other words, the region's mosaic of intact forest blocks would provide the underlying structure for the plan, and that to the extent that other important natural resources co-occur within that mosaic, certain forest blocks would be elevated in priority as target areas for concerted conservation efforts. This later led to the delineation of final "conservation focus areas" and "supporting landscapes" — which were adopted by the Q2C Partnership in June 2007 — that reflect actual, on-the-ground geographies within which Q2C land protection projects should be focused.

#### PHASE I: Natural Resource Co-Occurrence Mapping, 2004-2005

### Overview of GIS Method

The regional scale study of important natural resources in the Q2C involved several discrete steps.

First, wide-ranging research was conducted to develop a database of digital information that could be used in the GIS for mapping and analysis purposes. It is important to note that funding and time limits did not permit the development of new and unique datasets; rather, the group agreed that "best available" data would be used as building blocks in this study. Data was obtained from both the Massachusetts and New Hampshire GIS data libraries (MassGIS and GRANIT, respectively), as well as from participating organizations with specialized data, e.g., The Nature Conservancy, and various state agencies. The data was evaluated for content and accuracy, and then was assembled into a list by resource type for review by the stakeholder group.

Second, from the list of potential data and illustrative mapping, the group selected a set of resource factors that best reflected the study goal above, and which are described in detail below. Some data, such as regional recreation trails, were deemed important to the planning effort, but not suitable for the next step in the study: the resource co-occurrence analysis. These datasets were set aside as reference datasets to be overlaid and compared to the results of the co-occurrence analysis in planning specific projects, or project approaches in the smaller regional venues within the Q2C. In fact, the regional trails were subsequently analyzed to identify trail segments that should be tagged as conservation priority targets; this study is detailed later in this report.

The third step in the process was to conduct a co- occurrence analysis of the data. A *co-occurrence model* is used in landscape-scale conservation planning to determine where a variety of natural resource factors are co-located, thus implying potentially higher conservation values. The diagram at the right shows schematically how this process works to build a database of spatial information about any particular location on the ground. This model is run in the GIS, using numerical values associated with each data

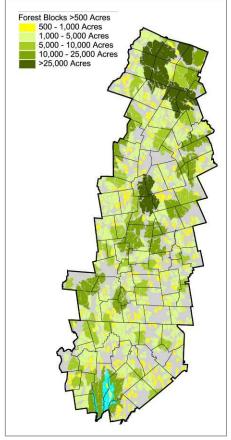
factor. The key to drafting a valid co-occurrence map is how the many data factors are weighted, especially in terms of the group process used in large stakeholder groups with many areas of natural resource expertise and interests represented. For the Q2C project, a consensus building process of anonymous voting termed a *Delphi process* was used to craft both a shared vision of the relative importance values associated with the range of natural resource factors being evaluated, which also results in the numerical values that can be used in the GIS.

#### Data Factors & Rationale

#### **Unfragmented Forest blocks**

A *forest block* is an area of intact forest with continuous canopy, without regard to ownership. Thus it functions as a structural matrix for wildlife habitat, with block-to-block connections being important for the movement of wildlife. Large forest blocks are also important for the natural management of water quality and quantity, and as an economic resource to sustainable forestry. Block edges are defined by highways and local roads, non-forest land uses, and/or by large water features.

The map at the right shows the mosaic of forest blocks within the Q2C region, and extending beyond into neighboring communities. The gray background shows where the forest cover is fragmented by transportation corridors and developed land uses, or forest blocks are less than 500 acres. A minimum block size of 500 acres was selected for the regional study in favor of larger blocks which reveal forest structure patterns at landscape scale. A block of 500 acres can also provide adequate wildlife habitat for some species, help protect water quality, allow for long-term economic forest management, and offer a relatively remote recreation experience.



Forest block size classes used in this study are shown in the table below, with the class size ranges approximating the "natural breaks" statistical groupings of all blocks in the study area. The count and total acres of blocks by class are also listed. Note that "total acreage" includes blocks extending beyond the study area boundary, versus acreage within the Q2C which is also included in the table.

Size Class	Count	Total Acreage	Q2C Acres
500 – 1,000 Acres	240	170,372	139,411
1,000 – 5,000 Acres	270	554,987	445,512
5,000 – 10,000 Acres	43	294,793	213,335
10,000 – 25,000 Acres	19	294,671	224,149
>25,000 Acres	5	205,396	136,652

As milestones of significance, blocks of 5,000 acres or more represent a minimum for sustainable economic forest management at regional scale, as well as a minimum size for long-term ecological

significance. Blocks greater than 10,000 acres, and especially greater than 25,000 acres, represent the best scale to ensure that ecological structure, function, and processes such as soil nutrient accumulation and formation of old growth forests have sufficient framework to foster true ecological stability over the long term.

Note in the map how the largest forest blocks work to anchor either end of the Q2C study area, with very large blocks to the north that link to the White Mountain National Forest and another large block surrounding the Quabbin Reservoir in Massachusetts. Scattered north to south are series of blocks greater than 10,000 acres in size that follow the height of land between the Connecticut and Merrimack River watersheds. In New Hampshire, four significant mountains -- Mt. Cardigan, Mt. Kearsarge, Mt. Sunapee, Mt. Mondanock – and their associated undeveloped forest blocks, serve as a bio-geographic island chain that links the large anchor blocks north and south.

Intact forest cover of this extent is not common in New Hampshire or Massachusetts, especially east of the Q2C interest area in both states where the influence of metropolitan Boston has pushed suburban and exurban development well west and north,

Land cover data from the USGS National Land Cover Dataset (1998) was used as a starting point to define forest blocks across the two states. This GIS data is developed from satellite imagery using a 30-meter grid; this results in a resolution of about 1/5<sup>th</sup> of an acre, but is quite suitable for regional land use analysis. The land cover data is classified using remote sensing technology to depict a range of natural land cover types (forest, wetlands, water, etc.) and human uses of the land (transportation, built-up areas, disturbed areas, etc.). However, the land cover grids are only as good as the spectral energy seen in the satellite imagery, and therefore represent best approximations of actual conditions on the ground. An example, important to understanding forest blocks, is that roads with tree canopy overhead will not be "seen" as transportation features. Therefore, the land cover data needed to be further processed to define forest blocks.

To do this, data on the road and highway networks for both Massachusetts and New Hampshire were "burned into" the NLCD land cover grid. To be as accurate as possible, only roads classified as "traveled" were used in processing the data, with the idea that discontinued rural roads which are common in New England, and many private roads (actually driveways) included in the GIS data see little or no disturbance, and therefore do not have a fragmenting effect. However, it was found early on in evaluating and applying these official state road and highway data that mistakes had been made in classifying discontinued (so-called Class 6 roads) as functional segments of the local road system. It was not within the scope of the study to vet the road data in all 3,000 square miles of study area, so it was agreed to work with the existing data. One exception to that was an effort made by the North Quabbin Partnership to review and mark up mapping in the Massachusetts portion of the Q2C study area, and revisions were made to the digital data.

This is an important note because the edges of forest blocks were largely defined by traveled roads and highways, versus other land uses or large water bodies. This in turn effects the calculation of block size and classification in the co-occurrence model. But this is also an example of the limits of best available data in regional studies such as this, and acceptable range of error in the data. Also see the *Core Focus Area Delineation* section later in this report for more detail on forested habitat and the role of forest blocks in the *NH Wildlife Action Plan*.

#### **Important Forest Soils**

Apart from the obvious economic values noted above, forests are also directly linked to the quality of other natural resources typically considered in natural resource inventory and conservation planning. The structure, composition, and ecological processes at work in forests are critical to a myriad of wildlife habitat values. Forests are also integral to maintaining water quality and regulating water quantity as they relate to both the natural world and to human uses.

While long-term forest management plans seek to maximize all the benefits and uses of our forests, the innate productivity of any forest is dependant in large part on landscape position (elevation, topography, etc.), and especially on soil types. These relationships have been well-studied in New Hampshire, and we are fortunate to have soils mapping that includes groupings of soil types according to general productivity and forest type.

Three important forest soil groupings are of special note, and are described as follows. These soils groupings can be thought of as our "*most productive forest soils*" for the given forest types, although forest management can and does produce significant economic results on less productive soils. The characterization of important forest groups varies by county in New Hampshire. Information on each county soil survey can be found at this link <a href="http://www.nh.nrcs.usda.gov/Soil\_Data/soil\_data.html">http://www.nh.nrcs.usda.gov/Soil\_Data/soil\_data.html</a>. Within each soil survey, a "data dictionary" discusses typical soils characteristics and forest cover types for each NH forest soil grouping. The relevant soil surveys for the N.H. portion of the Q2C are Cheshire, Sullivan, Grafton, Hillsborough and Merrimack counties.

New Hampshire Classification System

The most productive forest soils in New Hampshire are characterized as follows:

- **Group IA** consists of the deeper, loamy, moderately well drained and well drained soils. Generally, these soils are more fertile and have the most favorable soil moisture relationships. Successional trends on these soils are toward climax stands of shade tolerant hardwoods, such as sugar maple and beech. Early successional stands frequently contain a variety of hardwoods such as sugar maple, beech, red maple, yellow, gray, and white birch, aspen, white ash, and northern red oak in varying combinations with red and white spruce, balsam fir, hemlock, and white pine. The soils in this group are well suited for growing high quality hardwood veneer and saw timber, especially, sugar maple, white ash, yellow birch, and northern red oak.
- Group IB generally consists of soils that are moderately well drained and well drained, sandy or loamy over sandy, and slightly less fertile than those in group 1A. Soil moisture is adequate for good tree growth, but may not be quite as abundant as in group1A. Successional trends and the trees common in early successional stands are similar to those in group IA. However, beech is usually more abundant on group IB and is the dominant species in climax stands. Group IB soils are well suited for growing less nutrient and moisture demanding hardwoods such as white birch and northern red oak. Softwoods generally are scarce to moderately abundant and managed in groups or as part of a mixed stand.

• **Group IC** soils are derived from glacial outwash sand and gravel. The soils are coarse textured and are somewhat excessively drained to excessively drained and moderately well drained. Soil moisture and fertility are adequate for good softwood growth but are limiting for hardwoods. Successional trends on these soils are toward stands of shade-tolerant softwoods, such as red spruce and hemlock. White pine, northern red oak, red maple, aspen, gray birch, and paper birch are common in early successional stands. These soils are well suited for high quality softwood saw timber, especially white pine, in nearly pure stands.

#### Important Forest Soils in Massachusetts

The soil groupings classification described above are unique to New Hampshire, and do not exist in Massachusetts. Therefore, an analysis was made of soils in the Massachusetts portion of the Q2C to approximate the 1A, 1B, and 1C groupings. Digital data for use in the GIS are not yet available for Franklin County, so mapping and analysis in the GIS were not possible; the missing data are evident in the map to the right. A small amount of soils data are also missing within the White Mountain National Forest at the northern end of the Q2C region. Soils in adjacent New Hampshire counties were used as a baseline for comparison in Massachusetts counties since they most closely relate across the state boundary. Where differing soil map units were found state-to-state, the physical characteristics described for N.H. soils was used to classify Massachusetts soils using the N.H. system.

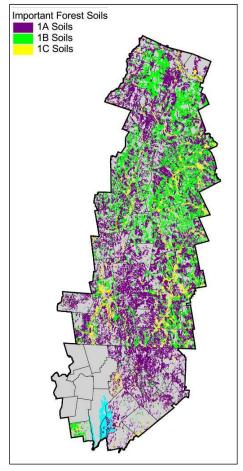
The map at right shows the extent and distribution of the three most important forest soils in the Q2C region, and which are discussed below.

#### Analysis

Of the soils mapped within the Q2C, approximately 573,000 acres (57%) are classed 1A, 350,000 acres (35%) are in group

1B, and 80,000 acres (8%) are 1C soils. This leaves about 973,000 acres (~50%) of the overall Q2C region either unmapped, or distributed among less productive soils not considered in this analysis.

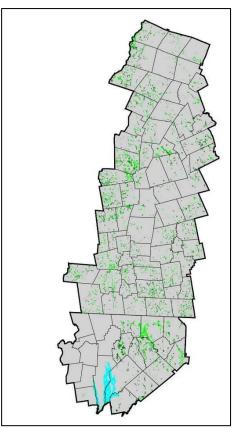
As a check, in N.H. where the important forest soils groups are complete for most of the Q2C region, about 60% of soils are 1A, 1B, or 1C, with approximately the same shares noted above for soils mapped in this study. Therefore, somewhat less than 40% of soils are rated less productive, allowing for the lack of soils data within the White Mountain National Forest in N.H. The same ratios should apply in the Massachusetts portion of the Q2C if the Franklin County data were available.



#### **Important Agricultural Soils**

The Farmland Protection Policy Act of 1981 was established to assure that Federal programs are administered in a manner that will be compatible with state and local governments and private programs and policies to protect farmland. The NRCS uses the following criteria in New Hampshire for the purpose of carrying out the provisions of this Act.

- Prime agricultural soils: interpreting from technical soils data, prime agricultural soils have sufficient available water capacity to produce the commonly grown cultivated crops adapted to N.H., with high nutrient availability, generally low slope and low landscape position, not frequently flooded, and with less than 10% rock fragments in the top six inches. Corn fields and other row crops would be an example.
- Soils of statewide importance: land that is not prime but is considered farmland of statewide importance for the production of food, feed, fiber, forage or oilseed crops. Hay meadows not normally in row cropping would be an example.
- Soils of local importance: farmland that is not prime or of statewide importance, but has local significance for the production of food, feed, fiber and forage. In The Q2C study area, this includes all land that is in active farm use, but does not qualify as prime or of statewide importance. Pasture land and hay meadows would be examples.



For the purposes of the regional resource analysis in the Q2C interest area, only the first two categories were included due to elevated importance for food and feed production activities typical and important to agriculture in New England.

Prime agricultural and soils of statewide importance are classified uniformly in both Masschusetts and New Hampshire, so no interpretation was made state-to-state. However, no soils data were available digitally for Franklin County, as noted above.

It should be noted that no agricultural land use data were considered in this study, for two reasons. First, with the exception of outdated land cover data from the USGS National Land Cover Dataset, no uniform digital data are available across the two states. Second, using the soils data gives a better sense of the potential for agricultural activity, versus actual land use which has been decreasing significantly across New England for decades.<sup>1</sup>

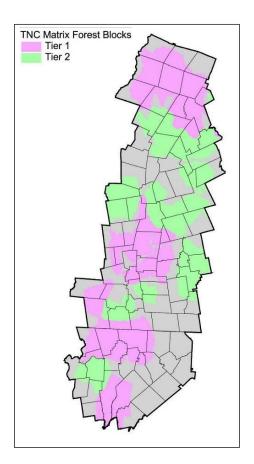
<sup>&</sup>lt;sup>1</sup> See data in the USDS National Agricultural Statistical Survey available online at \_\_\_\_\_.

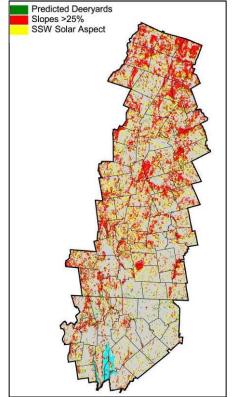
#### **Habitat Factors**

#### TNC Large Matrix Forest Blocks

At the time the regional natural resource study was designed and implemented, no wildlife habitat value ranking had been determined for large forest blocks, except for The Nature Conservancy's large matrix forest block classification system. Intended for a super-regional conservation portfolio planning exercise, the mapping of these blocks by TNC extends from New Brunswick to New Jersey. It is instructive that the length of Q2C interest area extending into Massachusetts is one of the most significant and contiguous southern extensions of this system of scientifically vetted forest block classification.

Tier 1 matrix forest blocks represent the most ecologically viable and best examples of forest occurrences in a particular ecoregion in the TNC analysis and are top-ranked conservation priority areas in TNC's planning portfolio. Tier 2 blocks are also viable matrix forest occurrences, but are not critical to meeting best and most viable conservation goals. However, Tier 2 blocks do serve as protective buffers and connecting structure in many cases. In a sense, these large matrix forests represent the best examples of forest structure upon which the Q2C conservation vision is predicated.





*Deeryards, Steep Slopes* >25% & South-facing Slopes

Additional proxies for habitat-specific GIS data include predictive modeling for deeryards, and relatedly, steep and south-facing slopes. Steep and sunny slopes are important for many animal species for refuge and winter habitat; bobcat and deer are only two examples. Steep, complex slopes also create nutrient-rich pockets of soil important to certain plant communities. Because much of the terrain of the Q2C region is dominated by steep, hilly-to-mountainous slopes with south-facing slopes, this habitat factor is a significant conservation planning consideration.

Terrain slope and solar aspect data were derived from 30-meter digital elevation models available from USGS. Deeryards were modeled by overlaying hemlock forest land cover data on south-facing slopes of approximately 10% to 25% slope gradient.

The three factors are grouped together in the map at the left. Steep slopes are given precedence in the map over south-facing slopes. The deeryard data display as small, scattered green dots fairly uniformly distributed over the study area.

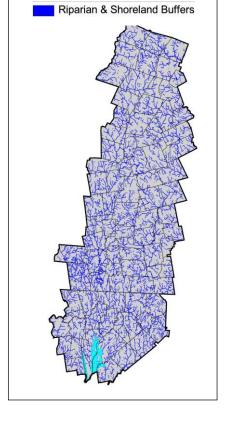
#### Riparian & Shoreland Zones

It is well known in ecological science that stream networks and shoreline areas functional as critical wildlife corridors and serve a number of habitat functions for wildlife. Obviously, shorelines offer multiple human benefits as well, including aesthetic enjoyment and recreation activities.

For this study, a riparian and shoreland buffer zone has been established around all perennial watercourses (brooks, streams, rivers) as well as ponds and lakes. The buffer zone extends 300' either side of a stream, or back from shorelines along rivers, lakes and ponds. This distance is well established in the scientific literature as a sound working minimum distance within which natural land cover should be maintained in order to function as wildlife corridor and maintain habitat quality, plus act as a filter for soil erosion and control for stream sedimentation.

The map at right shows the entire riparian and shoreland buffer system in the Q2C, including all Order 1 streams and higher,

based on the National Hydrography Dataset.



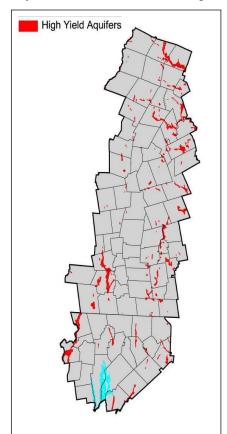
#### Water Resources

#### High Yield Aquifers

Underlying many of the major river valleys in the Q2C region are extensive aquifers of sand and gravel layers, also known as a stratified drift aquifer formation. The aquifers are functionally important to many wetlands complexes in terms of maintaining constant groundwater levels, as well as home to several important natural plant communities occurring on river floodplains.

The concept of "high yield" relates to the fact that these aquifers also supply much of the municipal drinking water to public water supplies in Q2C communities. High yield aquifers can deliver adequate water supply to a municipal well over long periods of time. They also tend to enhance the ecological functions noted above simply due to groundwater water flow and primary recharge to the aquifer.

The map at left shows the primary high yield aquifers in the Q2C.

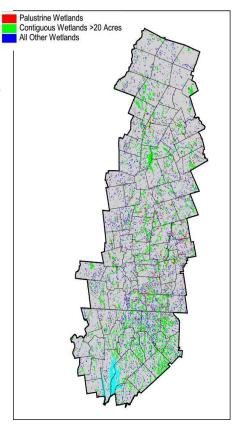


#### Wetlands

Wetlands of various types are well recognized for multiple habitat values, maintenance of water quality in natural aquatic systems, and flood storage and control. The primary data source for wetlands mapping at regional scale is the National Wetlands Inventory (NWI), which is based on delineations done by the US Fish and Wildlife Service using aerial photography. While some minor inaccuracies are know to exist in these data, they continue to serve as the baseline reference data in locating wetlands. For the purposes of the Q2C regional study, three aspects of the NWI data were considered:

- Any NWI wetland, regardless of size or type;
- Contiguous wetlands greater than 20 acres in size, as a placeholder for large, multi-function wetlands, and;
- Palustrine wetlands (marshes, bogs, fens) which are recognized as limited in size but very important for biodiversity and water quality.

These classifications are shown in the map above, in tiered format since they are all taken from the same master NWI dataset.



#### Co-Occurrence Model

A *co-occurrence model* is used in landscape-scale conservation planning to determine where a variety of natural resource factors are co-located, thus implying potentially higher conservation values. In its most simple form, a co-occurrence model simply overlays all spatial data and records the number of times resource coincide by using an additive arithmetic 1+1+1...n. However, no relative values among resource factors are reflected in this method. To discriminate resource value, the data layers need to be scored in the GIS according to a weighted set of values reflecting more or less importance in the total scheme of factors being considered.

How the weighted values are decided is important. In some co-occurrence models, a team of scientific experts rates and ranks each factor, with an emphasis on mathematic modeling and statistical analysis. Because of the broad group of stakeholders and viewpoints in the Q2C Conservation Collaborative, a "shared vision" of relative values was generated by way of a Delphi process of voting and group consensus-building.

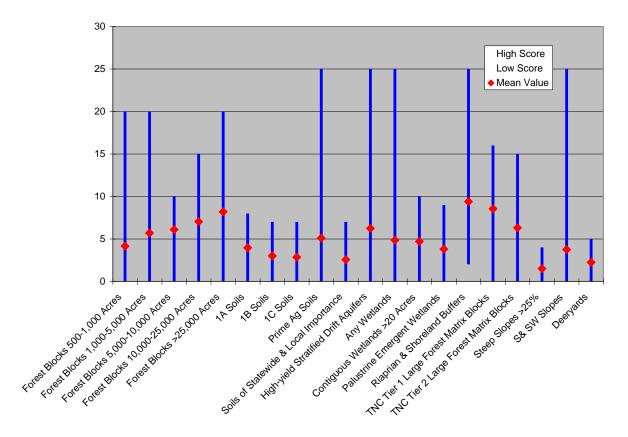
The process is simple once the ground rules are understood. First, the group discusses the list of data layers to be rated; this is to be sure that everyone agrees that what needs to be on the list is there, and that everyone understands the information displayed in the mapping process. Then the group engages in anonymous voting to distribute a budget of 100 points across the data layers in the list, according to their own sense of relative worth and importance to conservation planning. The individual votes are pooled and summarized, ideally by a neutral third party – in this case, Forest

Society staff. A mean (average) value is calculated for each data layer, and fed into the GIS model to produce a first-run co-occurrence map.

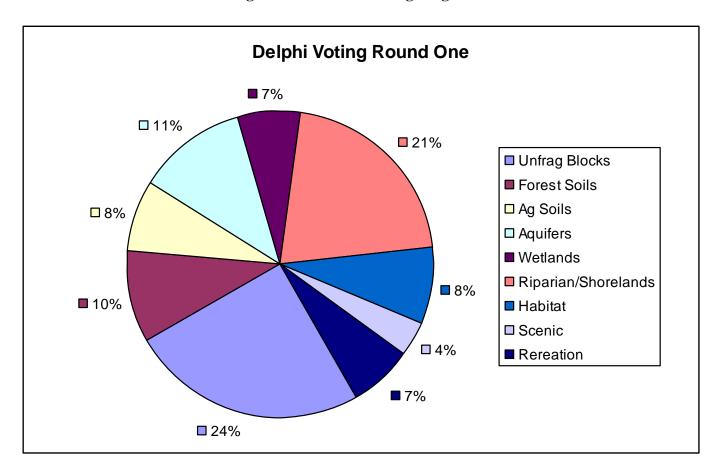
At this point, the group has an opportunity to review the anonymous vote/value range, along with the map, and questions or comments can be posed that serve to clarify each person's understanding of the result of the first-round voting. The point of the anonymous voting is to eliminate the usual group dynamic where the most skilled debater wins the point, so the results are not intended to be debated. Each participant then has a second chance to vote, perhaps shifting points with better understanding or changed viewpoint. With the Delphi process, consensus is usually reached in two rounds of voting.

The mean values (red pips) and the high-low range (blue bars) of votes on the Q2C co-occurrence map are shown in the chart and table below. The data factors are grouped by forest blocks, then productive soils groups and important agricultural soils, high-yield aquifers, several wetlands categories, TNC large matrix forest blocks, and habitat features such as steep and south-facing slopes, and deeryards. As can be seen, the group ranked riparian and shoreland buffers highest in conservation value, and emphasized large, intact forest in both the forest block classes and the TNC large matrix forest data factor groups. On the other end of the scale, habitat factors such as steep slopes and deeryards, along with various productive soils evidently hold less value overall to the group.

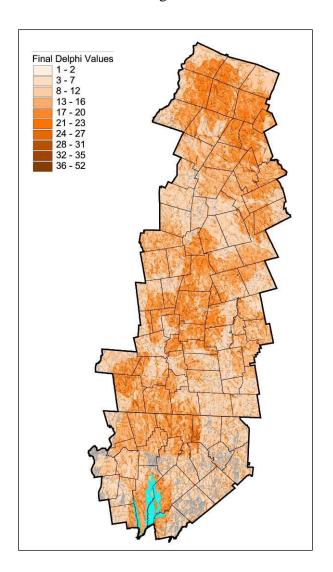
#### **Q2C Data Factor Scores from Delphi Process**

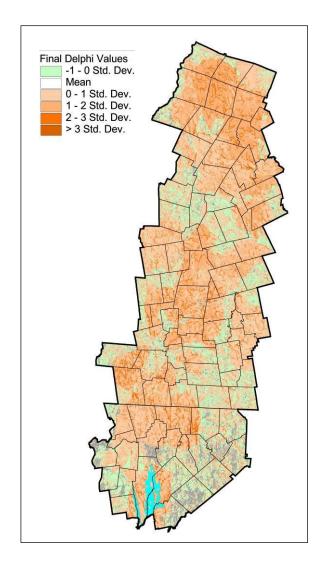


## **Regional Data Factor Weighting**

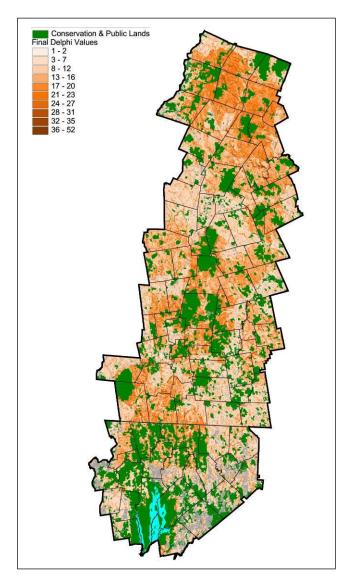


The map below to the left displays the results of the Delphi voting. Note that in this map the data is clipped to the study area boundary to eliminate the effect of data outside the area when using the GIS to classify and display values within the study area. The data in this map are classified along a color gradient of continuous value, i.e., high to low, based on a natural breaks statistical analysis within the GIS. This method display natural groupings of values along a continuum. Gray indicates a non-scoring area due to lack of data factors used in the analysis.





Another way to look at the same data is shown in the map above to the right by classification according to standard deviation, which is a statistical technique translated into the GIS that shows the *average value* of all data, as well as the lowest values versus the highest values with a two-color gradient. The average value here is ~7.7, while the range in points is 0 to 52; the higher the scores rise, though, the fewer grid cells occur, so the average is driven down. As can be seen, the orange color gradient represents the above average scores across all 20 data layers, while the green tones descend down to the lowest scores. As before, gray in this map equal a "0" score. This map is useful to quickly identify where the "best of the best" resources are found.



#### **Protection Status**

In the map to the left, conservation and public land is overlaid in green on the value gradient to show relative protection status. It is interesting to note that in certain places, such as northern Massachusetts and the Mt. Monadnock-to-Mt. Sunapee corridor, darker, high-value areas in the co-occurrence analysis are relatively well protected. In other areas, such as the northern Q2C, very sizeable high-value areas appear with low levels of protection.

#### <u>Interpretation</u>

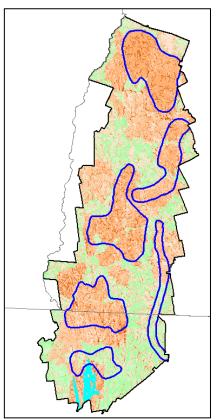
Why do the high-to-low conservation value patterns manifest as they do in these map displays? Referring back to the mean values chart and table of Delphi values, it is important to note that the TNC large forest matrix blocks received very high scores in the voting, as did the larger sized forest blocks. In combination, this boosts the weight of forest blocks in general, and raises the both the actual and the apparent value of the overall forest block structural mosaic in a very visible way in the maps. Keep in mind, however, that the riparian and shoreland buffers received the highest mean value in the voting. While spatially extensive across the Q2C interest area, the impact of that

high conservation valuation is not readily apparent until close inspection is made. Other data factors which are spatial scattered and/or small in scale also do not tend to be apparent in the regional scale co-occurrence mapping.

Thus, while the mosaic of high-scoring forest blocks do reflect the strategic emphasis of the Q2C conservation collaborative on protecting large forest blocks with significant embedded ecological features, the patterns apparent in the co-occurrence map are highly complex and risk overlooking smaller elements of high conservation importance. To remedy this situation, a second step of refinement of the co-occurrence analysis has been conducted, using a GIS focal mean analysis and further delineation techniques to identify core conservation focus areas that are both scientifically vetted and practical to protect on-the-ground. This step is detailed in the next section of this report.

#### PHASE II -- Identifying Conservation Focus Areas, 2005-2006

The Quabbin to Cardigan Conservation Initiative strategic plan has been actively evolving for three years. During 2005 and 2006, the regional planning process has been scaled down from its original 3,000 square mile extent, with the idea of a developing parcel-based conservation focus area (CFA) for each of several generalized "core areas" identified by Q2C collaborators.



As an orientation device and a first step, the Q2C collaborative sought to identify regional plan focus areas by reviewing the results of the co-occurrence analysis and discussing organizational project priorities – both ongoing and planned. This round robin process culminated in a "hot dot" voting process in which each stakeholder placed colored dots on a large map to identify the location of top priority project areas. Then, using transparent acetate overlays, groupings of "votes" were outlined with felt tip pens. Adjustments to boundaries were made based on a second round of group comments and suggestions as to expansion or linkages of areas, was well as discussion of relative importance in terms of large forest blocks with significant embedded ecological features.

The six first approximation focus areas are shown in the map to the left, with the total hot dot votes within each area. The co-occurrence map has been classified and colored as with a standard deviation scheme which reveals areas of high conservation values (orange) versus area of relatively low values (green). As can be seen, there is a strong match between the blue focus area boundaries and the higher values, but this was intentional in the delineation process.

While a classic approach to selecting focus areas, the process outlined above suffers from a high degree of subjectivity and is prone to individual and group bias. It did serve as a warm-up exercise for a complex GIS-based analytical process which resulted in a more scientific and precise delineation of a series of core focus areas and supporting landscapes within the Q2C interest area, described below.

#### **Integrating New Data and New Approaches**


Shortly after the effort outlined above, the science of core focus area selection and prioritization advanced significantly in parallel strategic planning projects in New Hampshire. The first such effort is found in the *Ashuelot River Watershed* study conducted by The Nature Conservancy (TNC) in 2005, which evaluated and ranked the ecological integrity of forest blocks and small watershed catchments across a regional watershed. A majority of this watershed is located within the Q2C study area.

The second, and perhaps more sophisticated approach to delineating core focus areas emerged from the *Coastal Watershed Land Conservation Plan*, released in 2006; for more detail refer to <a href="http://www.nhep.unh.edu/programs/community-assistance.htm#lcp">http://www.nhep.unh.edu/programs/community-assistance.htm#lcp</a>

Working with regional resource co-occurrence mapping similar to that of the Q2C regional plan,

TNC and the Forest Society developed a more refined methodology for the 1,000 square mile coastal watershed of New Hampshire.

That has now been replicated in the Q2C region, with some modifications appropriate to the goals of the Q2C project, and the particular resources addressed in the study (discussed below). In the case of strategic conservation planning in the Q2C interest area, taking a landscape-scale approach is imperative to the success of the model. While incorporating local knowledge and town-wide data is important when available, at this broad resolution it is not the main focus of this exercise. Taking a "big picture" approach has resulted in the most unbiased and meaningful results.



When the Q2C regional conservation planning project was first conceptualized, the available GIS datasets were limited, especially in the realm of watershed-scale water quality data and wildlife habitat. Since then, two significant additions have been added to the conservation planning toolkit:

- the USGS SPARROW water quality model released in 2004, which generated very high resolution watersheds for each stream catchment in New England, and characterized water quality in each catchment; and,
- the release of new ecologically-based wildlife data as part of the generation of *Wildlife Action Plans* in both New Hampshire and Massachusetts.

Instead of revamping the entire regional study to accommodate the availability of new data in 2006, the Q2C collaborative chose to build from the base of the strategic regional plan data developed to date, starting with the Q2C co-occurrence mapping with its weighted resource values, and then bringing in the WAP and *SPARROW* data as overlays and reference datasets. In this way, the integrity of all preceding GIS planning work (and the investment in consensus-building) has been preserved, while leaving open the option to incorporate "value-added" information from more recent sources that reinforces the central goals and mission of the Q2C Partnerhsip.

#### **Definitions**

The following working definitions are offered as context in the following discussion. As indicated above, we followed a similar methodology adapted from the recent *Land Conservation Plan for NH's Coastal Watershed* study, so these definitions are adapted from that plan.

#### Conservation Focus Area (CFA):

An area that is considered to be of exceptional significance for the protection of large forest blocks with significant embedded ecological features (Q2C mission).

#### Core Area:

A contiguous geographic area that contains a high concentration of natural resource values for which the conservation focus area was identified, typically defined by major natural features such as large forest blocks, near-pristine stream watersheds, and highest-ranked habitat features identified by the NH *Wildlife Action Plan*.

#### Supporting Landscape:

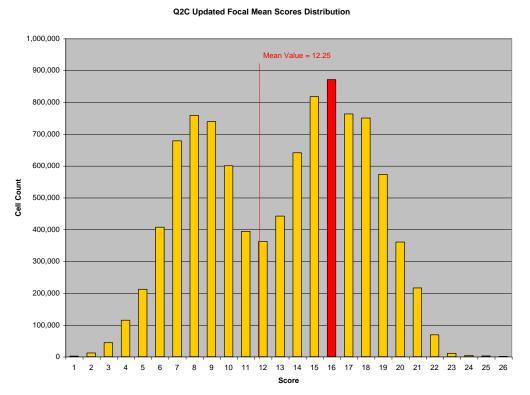
The surrounding area that helps to safeguard the core area, typically composed of forest blocks >1,000 acres, relatively high quality stream watersheds, and second rank WAP habitat features.

#### **CFA Delineation Process**

#### Focal Mean Analysis

As indicated above, we followed a targeting methodology adapted from the recent *Land Conservation Plan for NH's Coastal Watershed* involving feature-based delineation of conservation focus areas. We first generated "statistical contouring" of the regional Q2C co-occurrence mapping, using a focal mean GIS processing technique that averages scores within a moving analytical window. This has the effect of smoothing the complex spatial mosaic of score variances in the original co-occurrence map product by creating a continuous surface of relative values (it is important to keep in mind that these are statistical values, not conservation values).

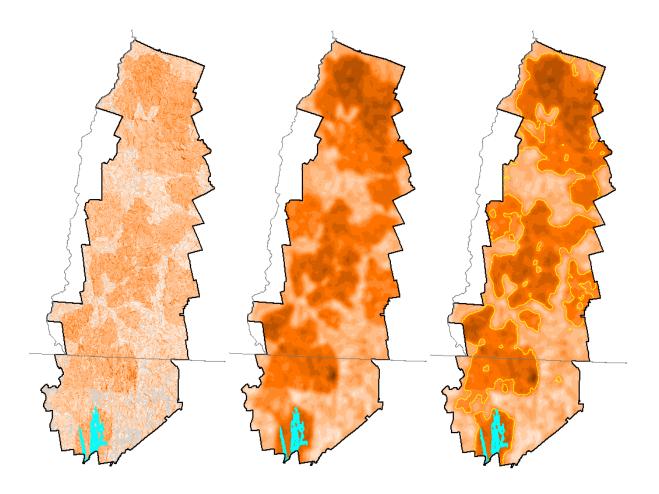
From this intermediate step, contours of the surface are generated and cell counts are analyzed in a histogram to find a logical threshold or break point from which to begin delineating core focus areas. The following histogram shows the contour (point value) distribution for the Q2C focal mean analysis. While the mean value for the entire focal mean analysis is ~12 points, note how the



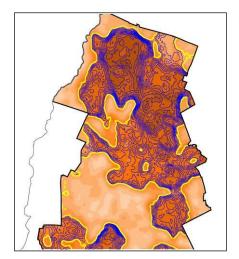
values are distributed in a "camelback" form, and that the mean value occurs in a low-scoring valley in the data. Use of a mean value was set aside in favor of a threshold that embraces a highscoring set of values, with a target of about 25% to 30% of the O2C land area set as guidance by the stakeholder group. After testing several focal mean values. contour 16 (shown in red in the

histogram) was selected as having the best balance between score and workable land area.

Representing approximately the top 20% of the regional land base, this value served as an initial targeting device for feature selection.



The maps above show the three stages in moving from the regional co-occurrence map to the focal mean surface with smoothed values, and finally, to the initial target areas defined by contour 16.



The accompanying inset map shows the typical contour values associated with contour 16 (yellow) in a large portion of the northern Q2C. Note the plateau-like topography within the yellow line, with a steep escarpment then a relatively flat summit. This indicates strong edge definition in the data which is desirable for targeting delineation of CFA.

#### **Core Focus Area Structural Elements**

The next step in the processing delineating CFA's was to assemble key datasets in the GIS and begin a process of comparing spatial relationships of key features in the landscape that would allow real edges to be selected as CFA boundaries. These features need to be of relatively large size, given the scale of the Q2C region, and important structural features in the scheme of natural resource values being evaluated. This process was also used in the Coastal Plan, but again was adapted for the scale and natural resource features evaluated in the Q2C interest area.

#### In New Hampshire:

- Forest Blocks >1,000 acres (from TNC and NH WAP)
- USGS SPARROW high quality stream watersheds
- N.H. Fish and Game Wildlife Action Plan
- N.H. Natural Heritage Bureau Element Occurrences Database

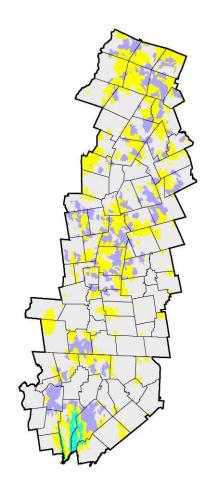
#### In Massachusetts:

- TNC Roadless Forest Blocks
- USGS SPARROW high quality stream watersheds
- Outstanding Resource Waters data
- Massachusetts Fisheries and Wildlife BioMap Project (MA WAP)

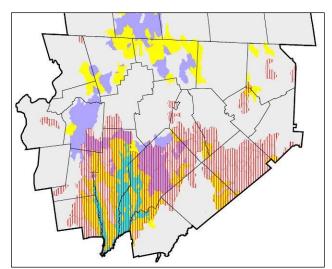
The forest blocks data used in the CFA delineation represent updated and upgraded block data compared to that available at the time the regional co-occurrence model was run. This is largely due to data acquisition and development generated for the N.H. WAP. TNC worked with the N.H. Fish and Game Department to refine forest block data using a newer dataset (GRANIT land cover 2001) and a broader range of fragmenting features, e.g., major transmission lines, railroads, etc.. Due to the statewide scale of the WAP analysis and planning effort, and the fact that habitat values increase typically with block size, a minimum block size of 1,000 acres was used.

New data also became available on high quality stream watersheds, thanks to the USGS *SPARROW* water quality model, after the regional co-occurrence analysis was completed. *SPARROW* was developed to predict where high amounts of phosphorous and nitrogen loading occur, indicating watersheds with low water quality and in need of remediation. As part of the project, small stream catchments, or watersheds, were defined using GIS processing of digital elevation models. The resulting watersheds represent the first high-resolution, statewide watershed database keyed to water quality.

For the purposes of the Q2C CFA delineation, these watersheds



were "reverse-engineered" to show the stream catchments that have the highest water quality. The original *SPARROW* data were calibrated using 1992 land cover and 1990 census data. Using 2000 census and land cover data in both NH and MA, we updated the original *SPARROW* thresholds for the three parameters used by USGS to rate watershed quality: population density, percent land cover in agriculture, and percent of developed land. The stream watersheds were then broken into three classes, the highest quality being an "EPA Reference Reach" – developed in the original SPARROW study -- constituting a near pristine wilderness-quality watershed. The other two classes differ from the reference reach only slightly in terms of population density, and are referred to as "low density rural" and "high density rural" watersheds. Taken together, the three classes are taken to mean "high quality stream watersheds". Reference reaches are shown in yellow in the accompanying map; other high quality watersheds are colored purple.



In Massachusetts, we also made use of the *Outstanding Resource Waters (ORW)* data, which served as an important supplement and additive to the updated *SPARROW* model in the Massachusetts portion of the Q2C. The *ORW* classification primarily includes drainage basins contributing to a public surface water supply, but also state-designated areas of critical environmental concern (unique natural and cultural waters) and watersheds feeding protected scenic rivers and protected wetlands areas. *ORW* designation takes many factors into consideration, including: socio-economic, recreational, ecological and aesthetic value. Of

particular interest in the southern Q2C, is the Quabbin Reservoir watershed which provides clean drinking water to the City of Boston. *ORW* watersheds are shown in the map inset with red hatch overlaying the USGS *SPARROW* data from the previous map.

The new Wildlife Action Plans (WAP) in both New Hampshire and Massachusetts also added important baseline and priority-setting wildlife habitat data not available in the regional co-occurrence plan. The two plans differ somewhat in the methods and data used in their production, but for the purposes of the CFA delineation process they are considered on par with each other in terms of the intent of the WAP nationally, and in terms of data inputs. In Massachusetts, the *BioMap* project became the core of the Mass WAP, while in New Hampshire a different ranking approach generated tiered habitat condition/quality mapping, and conservation focus areas.

In addition, thanks to the inherent scaling capability of the NH WAP that allows the model to be run for regions and communities, the NH Fish and Game staff graciously re-ran the data using the protocol in the statewide WAP mapping to generate a unique habitat condition analysis for the NH portion of the Q2C. This data has been important in delineating CFA boundaries, and will be integrated in later connectivity studies for the Q2C.

Finally, in New Hampshire, preliminary selection of CFA's were reviewed by TNC to determine whether any significant rare, threatened or endangered plant and animal element occurrences, or exemplary natural communities, appear in the N.H. Natural Heritage Bureau database within those areas. This step was not needed in Massachusetts since the presence of similar element occurrences

had already been considered as part of the BioMap evaluation process. A similar review for special habitat feature occurrences was made by the NH Fish and Game staff responsible for the WAP.

#### **Delineation Decision Process**

#### Background

Forest blocks and *SPARROW* watersheds that were contained or mostly contained within the 20% threshold contour discussed above were selected as the basis for CFAs in the Q2C study area. The areas where these two feature types overlapped created the basis for our **core areas**. Abutting forest blocks and high quality watersheds that extended beyond the initial core areas were accounted for as **supporting landscapes**.

The intersection of large roadless blocks with *BioMap* core areas and high quality watersheds created the bulk of the foundation for the core areas in Massachusetts. *BioMap* data was found to be highly precise, extensively ground-truthed, and of the appropriate level resolution for application.

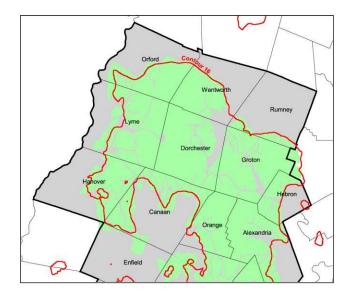
After initial roughing out of CFA's, three refinements added to the CFA delineation methodology were implemented to finalize CFA boundaries:

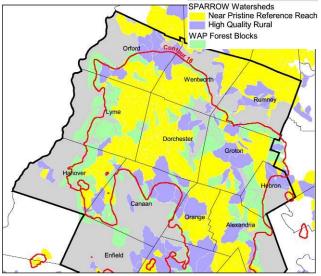
- The presence of NHB element occurrences that fall within forest blocks of any size and that contribute to the greater system of CFA. In New Hampshire, this review was conducted by The Natural Conservancy;
- BioMap core areas and other known occurrences in Massachusetts; and,
- Areas of special consideration that fall outside of the forest block thresholds, but were deemed important in a review made by NH and MA Fish and Game Departments, consistent with the NH WAP or the BioMap plan in Massachusetts.

#### Process Vignette

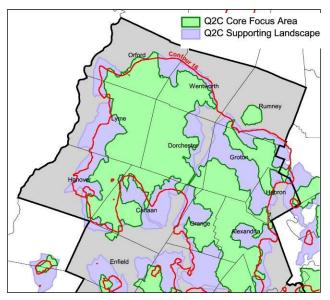
To more fully illustrate the decision model used in delineating CFA and supporting landscapes for the Q2C region, the following series of map insets lay out the series of data factors used for the northern portion of the Q2C study area. The first two maps represent the foundation data factors – forest blocks and high quality stream watersheds -- followed by other important data sets that serve to guide refinement of the CFA and supporting landscape boundaries. The final map points out specific areas where a professional judgment was made in deciding the final outlines.

Contour 16 (the 20% factor) from the focal mean analysis is shown in the first few maps as the starting point for CFA delineation. The later maps shift to the actual CFA boundary.



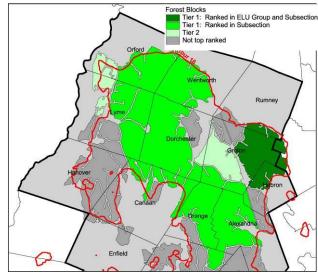


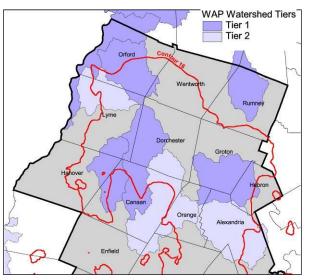
The map above shows the NH WAP forest blocks that intersect contour 16; these blocks form the most basic structure of the CFA. The next map shows USGS *SPARROW* watersheds overlaid on the forest blocks. Near pristine, EPA-defined reference reaches are shown in yellow, with contiguous high quality rural stream watersheds in lavender. Taken together, these watersheds form the core of the CFA where they overlap the forest blocks (see map on following page).



This map shows how the forest blocks and high quality watershed combine to form CFA and supporting landscapes, in green and lavender, respectively. This first step in defining CFA then moves onto secondary, qualitative considerations that may cause adjustments to the preliminary boundaries, typically reaching out to include additional areas. This second step is outlined below.

Some forest blocks are ranked more important than others in the WAP process, as shown in the map at the right where tiered ratings are color-coded. The darkest green block holds the highest habitat value ranking in this inset map because it ranked high in its ecological land unit (ELU) group and subsection. The bright green is also ranked Tier 1, and is important within its more narrow ELU subsection definition. These two tier ranks were carried forward in the delineation process, with higher rankings given more consideration in deciding CFA boundaries, especially for core areas.

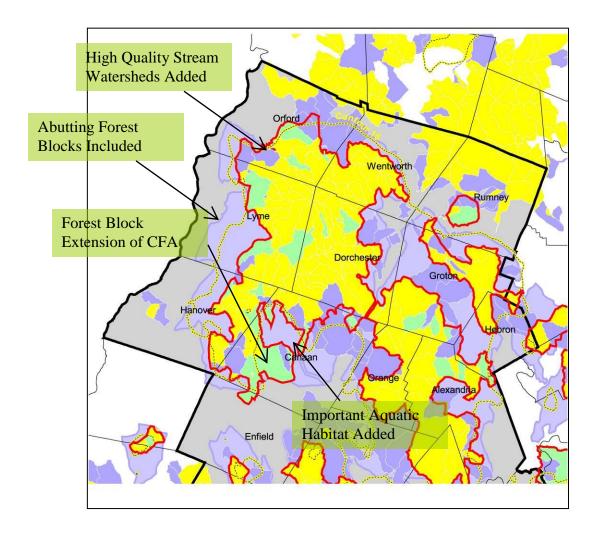




additional WAP reference dataset for HUC 12 watersheds was used similar to WAP forest block tier rankings as a consideration in delineating CFA and supporting landscape boundaries. These watersheds are more extensive and lower spatial resolution than the SPARROW stream watersheds, and are based on larger watershed groups with physical characteristics (geology, topography, elevation) and ecological factors (climate, connectivity). Tier 1 watersheds represent entire HUC 12 watersheds ranked in the top 15% by area of a watershed group; Tier 2 watersheds represent the top 30% by area and

focus on a 100 meter riparian and shoreland buffer network. These watersheds do not match the SPARROW watersheds due to widely different modeling intent and resolution, but were used in the second step of refinement to identify areas of important water quality where CFA and supporting landscape boundaries should be expanded.

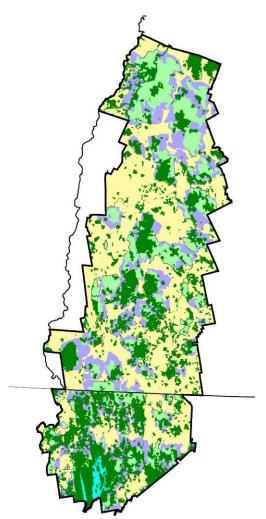
The map below illustrates a few examples of how professional judgment in subsequent steps in refined the delineation of the CFA and supporting landscapes adjusted the boundaries. Contour 16 is shown for reference, and the red outline shows the final CFA. SPARROW watersheds appear in yellow and darker lavender. The green color shows areas of forest blocks not overlaid by high quality stream watersheds. The lighter lavender color polygons are supporting landscape zones.



#### **Regional CFA Statistical Overview**

The final delineations yielded a total of 70 core focus areas and 182 supporting landscape polygons for the Q2C database. Of these, 64 core focus areas are totally within the Q2C project area, or overlap significantly into it; 166 supporting landscape polygons do the same. However, due to high conservation values, CFA and supporting landscape were investigated to the immediate northeast and southeast of the Q2C project boundary during the delineation phase, and have been retained in the database.

Core focus areas and supporting landscapes "within" the project boundary total 486,577 acres and 418,347 acres, respectively. All the CFA taken together total 698,560 acres, and all supporting landscapes total 552,007 acres. Within the Q2C project boundary, the mean size of CFA is about 9,810 acres, while the median size is 4,140 acres. Supporting landscapes are more amorphous, and are shared among several CFA, so mean and median data are not significant.

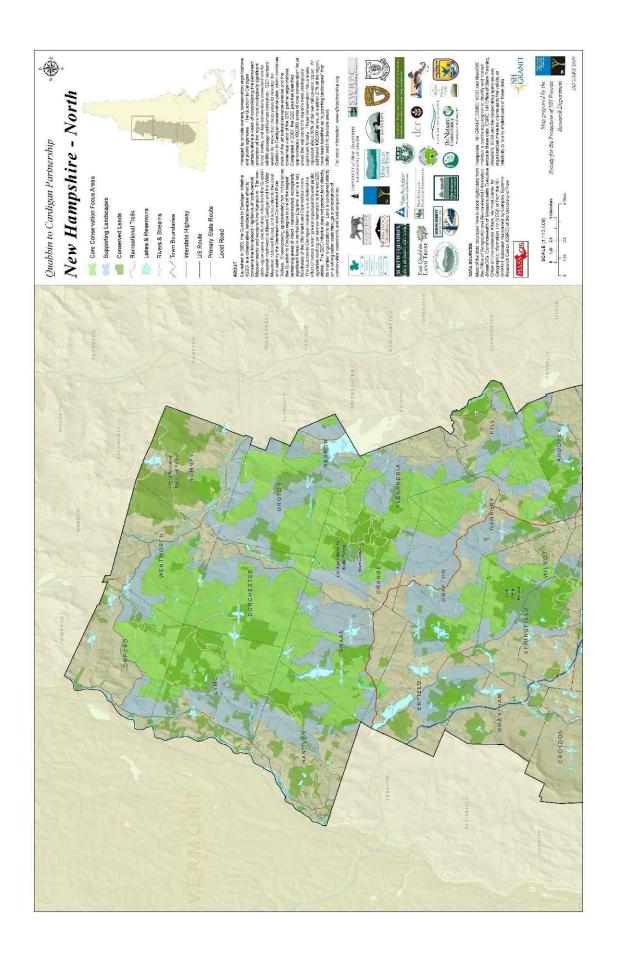


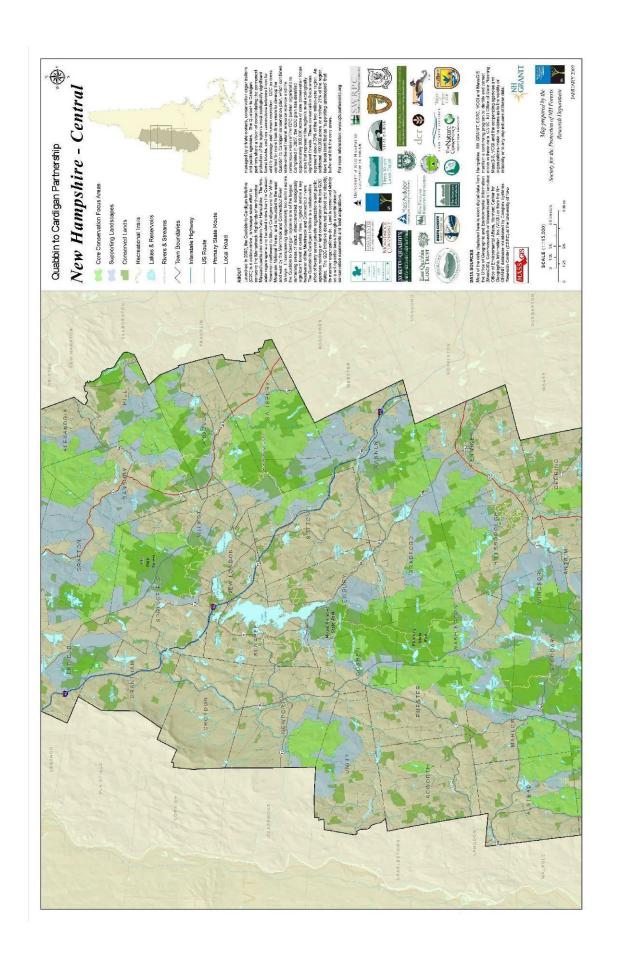
Within the Q2C, about 47%, or 229,776 acres, of the suite of CFA are currently protected, as are 26%, or 108,946 acres, of the associated supporting landscapes. However, as can be seen in the map to the left, the distribution of protected land (dark green) within the combined CFA (light green) and supporting landscapes (lavender) varies considerably along the length and breadth of the project area.

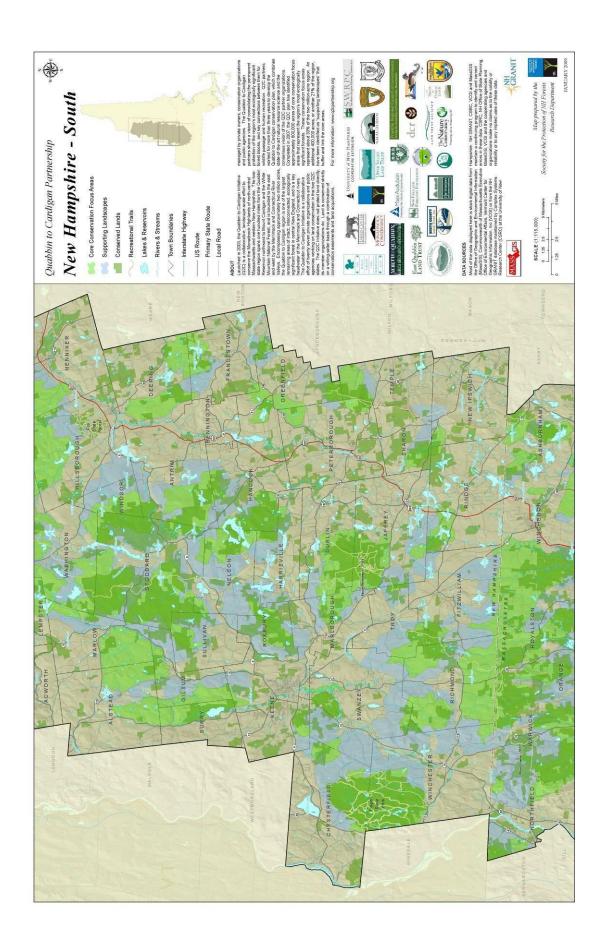
The level of protection in the Massachusetts portion of the Q2C is quite high due to the lands surrounding the Quabbin Reservoir and the extent of land protected recently by the commonwealth and private land trusts in north of the Quabbin Reservoir. In New Hampshire, large areas of protected land exist in the Mt. Monadnock, Mt. Sunapee and Mt. Cardigan regions, and at Pisgah State Park in the southwestern quarter. However, permanently protected land is more scarce in the large CFA in the northern Q2C project area, and in a series of connecting CFA among the mountain peaks noted above.

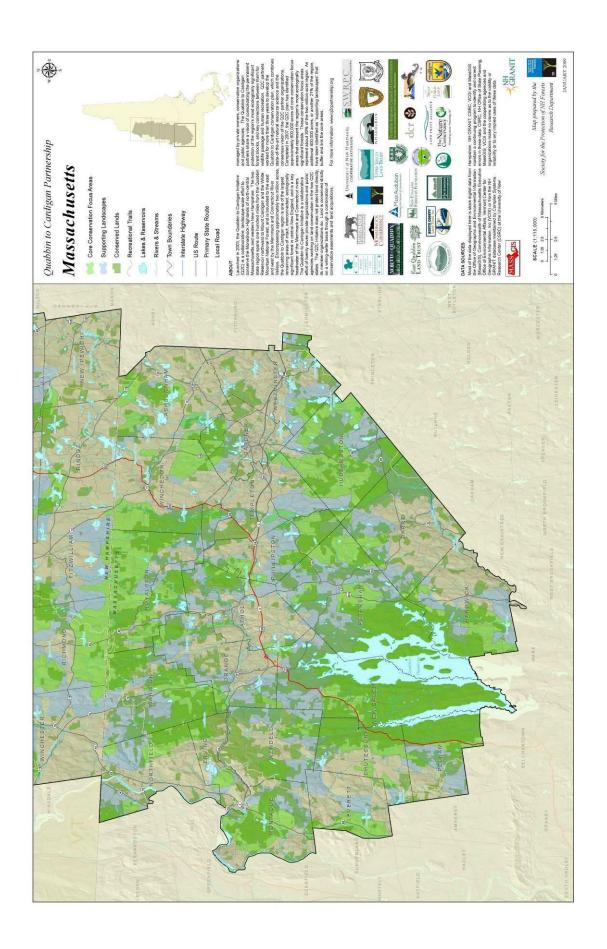
### Maps

Detailed maps of the Q2C project area are provided on the following four pages, broken into four map frames north to south.









1	
2	
3	
4	
5	
6	
7	
8	
9	
10	The State of New Hampshire
11	Site Evaluation Committee
12	Docket # 2015-02
13	Application of Antrim Wind Energy, LLC
14	Pre-Filed Testimony of Charles A. Levesque
15	
16	May 23, 2016
17	
18	
19	
20	
21	
22	
23	
24	
25	
26	
27	

- 1 Q: Please state your name for the record.
- 2 A: Charles A Levesque
- 3 Q: Where do you live?
- 4 A: 37 Old Pound Road, Antrim, NH.
- 5 Q: What is the purpose of this testimony?
- 6 A: To fulfill its requirements under RSA 162-H and Administrative Rules, the SEC needs to
- 7 understand the Antrim Master Plan, Zoning Ordinances, Site Plan Review and Subdivision
- 8 regulations as well as the history and local efforts related to the proposed wind farm by Antrim
- 9 Wind. My testimony will be covering these topics.
- 10 Q: What major points are you covering in your pre-filed testimony?
- 11 A: I am covering the following issues:
- That the Town of Antrim, represented and demonstrated by its legislative body (Town
- Meeting) does not support the Antrim Wind proposed project;
- That under Antrim zoning, the proposed wind farm is <u>not</u> a permitted use and that Town
- Meeting had three opportunities to change that and did not;
- That the PILOT agreement signed by the Antrim Selectmen with Antrim Wind is not in the
- best interest of the Town of Antrim and its taxpayers because it gives away over \$5,000,000
- of tax revenue over the life of the project; and
- That the Town of Antrim, through a Town meeting vote in 2006, approved a plan to
- conserve the entire area proposed for the wind farm from development.

- 1 Q: How long have you lived at your present home?
- 2 A; 18 years.
- 3 Q Is your residence located within sight or hearing of the proposed wind tower
- 4 development that is the subject of this Docket?
- 5 A: Not to my knowledge.
- 6 Q: Could you briefly outline your education?
- 7 A: I received a Bachelor of Science in Forestry (Magna cum laude) in 1979 from the University
- 8 of New Hampshire. I was also a graduate of Leadership New Hampshire in the class of 1994-95
- 9 and attended the Institute for Participatory Management & Planning in 1992. Other courses and
- training are listed on my resume.
- 11 Q: Are you presently employed?
- 12 A: Yes. I am the founder, President and partner of Innovative Natural Resource Solutions
- 13 LLC. I am also a licensed forester in New Hampshire and certified forester with the Society of
- 14 American Foresters and certified lead environmental auditor.
- 15 Q: What sort of work does that involve?
- 16 A: Our firm has offices in New Hampshire and Maine and specializes in assisting business,
- 17 non-profit and government clients in resolving today's complex natural resource management and
- business challenges. We specialize in forests, forestry, the forest products industry with a specialty in
- renewable energy issues, with an emphasis in biomass energy. Our firm has also worked for the
- solar and wind industries. I am not representing my firm in these proceedings.

- 1 Q: Have you worked for Antrim Wind Energy, LLC or any of its affiliates and/or partners as
- 2 described in the application and supporting materials from Antrim Wind Energy, LLC in
- 3 this Docket?
- 4 A: No. I have never worked for any of these entities.
- 5 Q: Have you had any official Town of Antrim affiliations?
- 6 A: Yes, I was the appointed chair of the Antrim Open Space Committee that completed its work in
- 7 2006 and was an elected member of the Antrim Planning Board from 2011-2014.
- 8 Q: Have you ever been elected or appointed to any other town positions?
- 9 A: Yes, I was an appointed member to the Master Plan Committee and Conservation Commission
- 10 (and chair) in the Town of Deering and was also the elected Town Moderator in Deering for 5 years.
- 11 Q: Do you believe that the citizens of Antrim support the building of an industrial scale
- 12 wind farm such as what Antrim Wind is proposing on the Tuttle Mt. ridge?
- 13 A: No. The facts show that the majority of Antrim voters do not support the development of a
- wind farm on the Tuttle Hill. ridge.
- 15 Q: Why do you say that?
- 16 A: In a Town Meeting form of government such as that which governs Antrim, the highest decision
- 17 making body is the legislative body or Town Meeting. The selectmen, the local governing body,
- can only proceed on most matters approved by Town Meeting. The legislative body decision
- 19 making trumps all other boards or employee decision making. Relative to the proposed wind farm
- 20 that is the subject of this docket, four separate Town Meeting votes prove that this project is not

1 supported by the legislative body – again – the highest decision making body in the Town of

Antrim.

When the first version proposal to develop a wind farm on the Tuttle Hill ridge was proposed back around 2010 and later taken up by the SEC in the first docket, the Planning Board, of which I was a member at the time, noted that the current zoning did not allow an industrial scale wind farm to be located in the Town. The Planning Board went through great efforts at that time to develop a change to the zoning ordinance of Antrim that would have permitted an industrial scale wind farm to be legally sited in the Town under local zoning. In November of 2011, the Planning Board, with the support of the Selectmen to schedule a special Town Meeting, put forth the first zoning ordinance amendment that would have allowed an industrial scale wind farm as a permitted use. That ordinance proposal, that would have changed the zoning ordinance that did not permit an

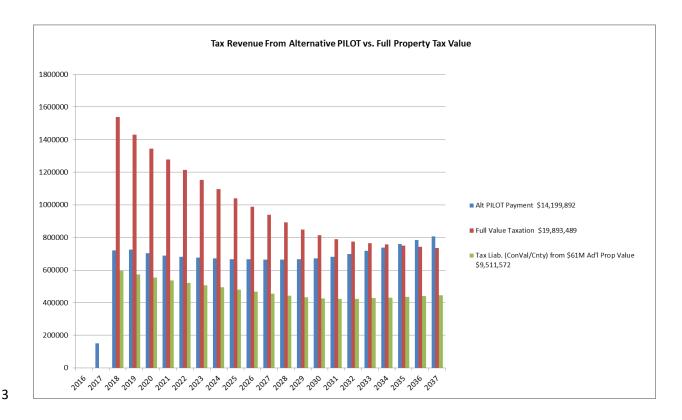
Following that vote, the Planning Board continued to work on the ordinance and put forth a second proposal at Town Meeting in March of 2012. That proposal was also defeated. A third proposal put forth in a citizen petition, and written by the principals of Antrim Wind, went to the voters in March of 2014. It too was defeated. The full history of these votes is as follows (more details can be found in Exhibit E:

industrial wind farm to a permitted use, was defeated.

- Vote #1 November 8, 2011, ordinance submitted by Planning Board 309 yes 501 no
- Vote #2 March 13, 2012, ordinance submitted by Planning Board 244 yes 350 no
- Vote #3 March 11, 2014, ordinance submitted by citizen petition 278 yes 390 no

Additionally, at the March 12, 2013 Town Meeting, Antrim voters approved a change to 1 2 the zoning ordinance removing the words "Public Utility" from the ordinance. This was 3 the suggestion of Town Counsel after a ZBA Court case on the Antrim Wind farm met 426 yes 317 no 4 tower. 5 The most recent vote, in 2014 and which failed 278 yes to 390 no, read as follows on the 6 ballot (other language can be found in Exhibit E): 7 "Amendment #5: Are you in favor of the adoption of Amendment No. 5 as 8 submitted by petition for the Town of Antrim Zoning Ordinance which would provide for 9 the development of Wind Farms in the Rural Conservation District and the Highway 10 Business District and establish specific development standards, including standards on 11 proper construction, public health and safety, noise, environmental and visual impacts, and 12 require operational agreements with the Town?". 13 The result of all of these votes is that voters chose to leave the zoning ordinance unchanged - i.e. it does not permit industrial wind farms in any zone in the Town of Antrim. The legislative 14 body does not support a change to the zoning ordinance that would allow industrial scale wind 15 16 farms as a permitted use. Q: Can you tell us what the property tax ramifications are if the Antrim Wind proposed wind 17 18 farm is built as a result of the PILOT agreement signed by the Antrim Board of Selectmen? A: Yes, the projection for property taxes is that if there was no PILOT agreement signed, the Town 19 20 of Antrim would receive approximately \$ 19,900,000 in property tax revenue over the 20 year life of the project while with the PILOT in place, the projected property tax revenue will be \$ 14,200,000. 21

- 1 That is a loss of approximately \$5,700,000 over the life of the project and must be made up by the
- 2 other taxpayers in the Town of Antrim. The following graph explains this difference:



- 4 Q: Does Antrim have a Master Plan?
- 5 A: Yes.

9 10

11

12 13

14

15

16

- 6 Q: What is the purpose of the Master Plan?
- 7 A: The NH law states the purpose of the Master Plan:
  - "674:2 Master Plan; Purpose and Description. -
  - I. The purpose of the master plan is to set down as clearly and practically as possible the best and most appropriate future development of the area under the jurisdiction of the planning board, to aid the board in designing ordinances that result in preserving and enhancing the unique quality of life and culture of New Hampshire, and to guide the board in the performance of its other duties in a manner that achieves the principles of smart growth, sound planning, and wise resource protection. [bold emphasis added]
  - II. The master plan shall be a set of statements and land use and development principles for the municipality with such accompanying maps, diagrams, charts and descriptions as to give legal standing to the implementation ordinances and other measures of the planning board. Each section

11

12

22 23

17

29

34

35

41

- of the master plan shall be consistent with the others in its implementation of the vision section. The master plan shall be a public record subject to the provisions of RSA 91-A. The master plan shall include, at a minimum, the following required sections:
- (a) A vision section that serves to direct the other sections of the plan. This section shall contain a set of statements which articulate the desires of the citizens affected by the master plan, not only for their locality but for the region and the whole state. It shall contain a set of guiding principles and priorities to implement that vision.
- (b) A land use section upon which all the following sections shall be based. This section shall translate the vision statements into physical terms. Based on a study of population, economic activity, and natural, historic, and cultural resources, it shall show existing conditions and the proposed location, extent, and intensity of future land use.
  - III. The master plan may also include the following sections:
- (a) A transportation section which considers all pertinent modes of transportation and provides a framework for both adequate local needs and for coordination with regional and state transportation plans. Suggested items to be considered may include but are not limited to public transportation, park and ride facilities, and bicycle routes, or paths, or both.
- (b) A community facilities section which identifies facilities to support the future land use pattern of subparagraph II(b), meets the projected needs of the community, and coordinates with other local governments' special districts and school districts, as well as with state and federal agencies that have multi-jurisdictional impacts.
- (c) An economic development section which proposes actions to suit the community's economic goals, given its economic strengths and weaknesses in the region.
- (d) A natural resources section which identifies and inventories any critical or sensitive areas or resources, not only those in the local community, but also those shared with abutting communities. This section provides a factual basis for any land development regulations that may be enacted to protect natural areas. A key component in preparing this section is to identify any conflicts between other elements of the master plan and natural resources, as well as conflicts with plans of abutting communities.
- (e) A natural hazards section which documents the physical characteristics, severity, frequency, and extent of any potential natural hazards to the community. It should identify those elements of the built environment at risk from natural hazards as well as extent of current and future vulnerability that may result from current zoning and development policies.
- (f) A recreation section which shows existing recreation areas and addresses future recreation needs.
- (g) A utility and public service section analyzing the need for and showing the present and future general location of existing and anticipated public and private utilities, both local and regional, including telecommunications utilities, their supplies, and facilities for distribution and storage.
- (h) A section which identifies cultural and historic resources and protects them for rehabilitation or preservation from the impact of other land use tools such as land use regulations, housing, or transportation. Such section may encourage the preservation or restoration of stone walls, provided agricultural practices, as defined in RSA 21:34-a, are not impeded.
- (i) A regional concern section, which describes the specific areas in the municipality of significant regional interest. These areas may include resources wholly contained within the municipality or bordering, or shared, or both, with neighboring municipalities. Items to be considered may include but are not limited to public facilities, natural resources, economic and housing potential, transportation, agriculture, and open space. The intent of this section is to

promote regional awareness in managing growth while fulfilling the vision statements.

- (j) A neighborhood plan section which focuses on a specific geographical area of local government that includes substantial residential development. This section is a part of the local master plan and shall be consistent with it. No neighborhood plan shall be adopted until a local master plan is adopted.
- (k) A community design section to identify positive physical attributes in a municipality and provide for design goals and policies for planning in specific areas to guide private and public development.
- (l) A housing section which assesses local housing conditions and projects future housing needs of residents of all levels of income and ages in the municipality and the region as identified in the regional housing needs assessment performed by the regional planning commission pursuant to RSA 36:47, II, and which integrates the availability of human services with other planning undertaken by the community.
- (m) An implementation section, which is a long range action program of specific actions, time frames, allocation of responsibility for actions, description of land development regulations to be adopted, and procedures which the municipality may use to monitor and measure the effectiveness of each section of the plan.
- (n) An energy section, which includes an analysis of energy and fuel resources, needs, scarcities, costs, and problems affecting the municipality and a statement of policy on the conservation of energy."

#### 21 Q: When was the Antrim Master Plan adopted?

- A: It was adopted by the Planning Board in 2010. The previous version of the Master Plan was
- 23 adopted in 2001.

1

2

4

5

6

7

8

9 10

11

12 13

14

15 16

17

18 19

- Q: What kind of process was used in the update of the Antrim Master Plan leading to its re-
- 25 adoption in 2010?
- A: The recent update, overseen by a subcommittee of the Planning Board, included an eight-step
- 27 process that began with a Visioning process facilitated by a consultant that included significant
- 28 community involvement. From the Master Plan Visioning section:
- 29 "This step involved engaging Antrim's citizens and getting their input to develop community
- 30 supported vision statements, goals and objectives. To solicit input from the citizens, the master plan
- 31 committee developed a comprehensive survey which was mailed to the residents, available for pick
- 32 up at the town hall, and available on the town's website. The surveys were collected over an 8 week
- period and resulted in 232 responses. The Master Plan committee also retained the firm of Jeffrey
- 34 H. Taylor and Associates who conducted a visioning session at the town hall on June 6<sup>th</sup>, 2006. This
- 35 session was well attended with approximately 75 residents providing input on their vision for the

- 1 future of Antrim. A second visioning session was held in August of 2006. In addition to the above
- 2 outreach programs, the Master Plan Subcommittee also conducted several visioning sessions with
- 3 community groups to solicit their members' views on Antrim's future. All of the information
- 4 gathering sessions were very widely advertised, and gave residents ample opportunity to voice their
- 5 opinion on what kind of town they want Antrim to be in the future."
- 6 Q: What did Antrim residents say during the Master Plan Visioning process when asked the
- 7 questions "What do you like about Antrim?" and "What community characteristics are
- 8 important to you?"
- 9 A: The top responses included the following:
- Small town atmosphere i.e. knowing your neighbors
- Safety i.e. low crime rate; good emergency services
- People/community spirit i.e. volunteerism/strong social capital
- Rural character i.e., open space; natural beauty; distinct villages/housing clusters.
- Affordability i.e. modest housing prices; low property taxes.
- 15 Q: When asked about their top concerns, what did Antrim residents say?
- 16 A: The top concerns were:
- Concern about the loss of rural character and hope that the Open Space Committee
   recommendations be implemented.
- Worry that Antrim may lose its small town atmosphere, with the concomitant desire that
- "sprawl" be limited and planning and zoning controls and regulations be used to manage
- 21 growth.
- 22 The desire that the town codes be enforced for reasons of safety and to protect property
- values. For example, the issue of unregistered "junk" vehicles on property was cited by a
- 24 number of residents.
- Increasing Main Street traffic and the lack of public transit was a concern for many,
- indicating both transportation and safety issues.
- 27 High taxes and unaffordable housing was another concern expressed by the respondents.
- 28 Q: What is the Vision in the Antrim Master Plan resulting from this community
- 29 involvement?

A: The Antrim Master Plan Vision says "The citizens of Antrim want a town with the following 1 2 characteristics: 3 Safe – A place where all people are reasonably free of fear of injury or loss of property. A place where help, when needed, is readily accessible. 4 Rural - A community that preserves its small town character through open 5 6 landscapes and preservation of its historical and cultural resources. 7 Affordable– A community where the cost of living allows people of modest means to enjoy a reasonable quality of life. 8 9 Community spirit – A place where neighbors know and care for each other. A place with strong social institutions, citizen participation, and volunteerism. 10 A diverse economy – A town with a broad economic base that is not tied to any 11 particular industry or business and with opportunities for earning a living within a 12 13 supportive, modern infrastructure. Pride in ownership – Home and business owners are vested in the long term success 14 15 of the community. Local ownership of property creates a stable and committed citizenry that is invested in the town's future. 16 17 Effective local government – A town government that listens and is responsive to its citizens and efficiently delivers services. 18 19 Sustainable – Effective planning and wise use of resources will ensure the long term viability of the community. A town whose future is secure." 20 21 22 Q: What are the Chapters of the Antrim Master Plan? A: The Antrim Master Plan (full version in Appendix exhibits) includes the following Chapters: 23 I. Introduction 24 25 VIII. Future Land Use 26 II. A Vision for Antrim 27 IX. Population and housing III. Natural Resources and Conservation 28 29 X. Community Facilities IV. Energy Usage and Conservation 30 XI. Historic and Cultural Resources 31 32 V. Water Resources

33

XII. Economic Development

- 1 VI. Earth Excavation Sites
- 2 XIII. Traffic and Transportation
- 3 VII. Current Land Use
- 4 XIV. Implementation
- 5 Appendix
- 6 Q: What is the relationship between the master plan and the zoning ordinances in Antrim
- 7 and other communities in New Hampshire?
- 8 A: NH RSA 674:2 says that the purpose of the Master Plan relative to zoning is "to aid the
- 9 [planning] board in designing ordinances that result in preserving and enhancing the unique quality
- of life and culture of New Hampshire...". The Planning Board designs zoning ordinances based on
- the Master Plan but, ultimately, the voters in the town decide what the zoning will be because they
- vote on the zoning ordinances and decide whether the proposals put forward should be law in the
- town or not.
- 14 Q: If the Master Plan suggests something should be zoned a certain way or suggests a
- policy or approach to an issue but the zoning ordinance does not say the same thing, which
- document governs how development must proceed in Antrim?
- 17 A: The Master Plan is a guidance document only. The voters of the town decide how development
- should proceed based on their wishes and through their approval of zoning ordinances by voting.
- 19 Q: What does the Antrim Master Plan say about renewable energy and, particularly, wind
- 20 energy?
- 21 A: Though the citizen visioning process did not result in a vision voicing concerns about energy and
- 22 climate change, the Antrim Master Plan includes a detailed 15-page section on this topic. Concerns
- for the consequences of climate change resulting from greenhouse gas emissions on our planet are
- 24 the driver behind this section of the Plan. The Energy Usage and Conservation section of the
- 25 Master Plan discusses the need for energy conservation through efficiency actions and reduction in

- 1 energy use and encouragement of renewable energy to reduce fossil fuel use and reduce greenhouse
- 2 gas emissions.
- 3 The recommendation of the Energy Usage and Conservation section of the Master Plan are:
- 4 "The Energy Committee has begun an energy audit for the public buildings in town to see where
- 5 energy waste may be occurring and how to make them more efficient. Other steps the town can take
- 6 include:

12

13

14

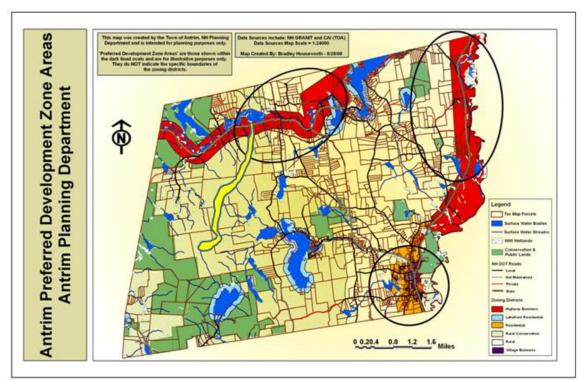
15

16

20 21

- Offer incentives in the form of property tax exemptions for residents or businesses who
   install renewable energy systems such as wind turbines and photovoltaic panels.
- Install the EPA Portfolio Manager software or the RETSCREEN software to manage the
   data from energy audits and to set goals for energy reduction over time.
  - Thoroughly explore all the various programs listed in this document and any others that come to light so that the town can make intelligent choices about energy conservation and planning and take advantage of any grants or financial help that may be available.
  - Conduct a feasibility study for creating a Community Choice Aggregate (CCA) to improve energy efficiency services, expand renewable energy and stabilize energy costs.
  - Consider entering into a Performance Contract with an energy service company (ESCO).
- Establish point standards similar to those set up by the U.S. Green Building Council LEED
   certification to promote energy efficiency in future construction. Also, see the discussion
   above about Epping's modification of the point system to fit its own needs.
  - Encourage smart growth principles such as mixed use, centralized development, higher density, and alternative transportation to reduce energy use.
    - Reevaluate using biodiesel fuel for Antrim's diesel engines."
- 23 Q: What does the Antrim Master Plan say about what kind of development is appropriate for
- 24 Antrim in the future?
- 25 A: The purpose of the Future Land Use section of the Antrim Master Plan as stated in the plan is:

- 1 "...spelled out in RSA 674:2 II (b) which requires the master plan to include, "A land use section
- 2 ... [that addresses] the proposed location, extent, and intensity of future land use." While
- 3 addressing future land use topics this section will provide guidance to the Planning Board for the
- 4 establishment of ordinances and regulations that will guide development in Antrim as envisioned by
- 5 its citizens.
- 6 The plan is intended to achieve the following results:
- 7 i. Protect Antrim's valuable natural resource areas by directing future growth toward land that
- 8 can accommodate it.
- 9 ii. Provide adequate areas for light industrial, commercial, residential, and public service
- 10 (infrastructure) growth.
- 11 iii. Encourage the protection of open space in unfragmented forest lands, wildlife corridors,
- scenic and historic areas. (See Open Space Conservation Plan for Antrim, September 26, 2005,
- 13 Appendix 2.)
- 14 iv. Protect and preserve Antrim's rural and small town character.
- 15 v. Provide incentives to create a range of housing types for a range of household incomes.
- vi. Direct higher density development toward areas with existing infrastructure (highways,
- 17 roads, utilities) in order to minimize the cost of providing public services."
- 18 Q: What areas of Antrim are recommended for future development in the Future Land Use
- 19 section of the Master Plan?
- 20 A: There are three Potential Preferred Development Zone Areas listed in the Antrim Master Plan: in
- 21 the Antrim village area; the Route 202 corridor and the Route 9 corridor. These are embodied in the
- 22 following map and are noted with circles identifying the zones where the future development should
- occur (note that the area for the proposed Antrim Wind development is superimposed on this map):



Map VIII-1: Antrim Potential Preferred Development Zone Areas

AWE Project area



- 2 Q: What does the Future Land Use section of the Master Plan say about the area where the
- 3 proposed Antrim Wind Energy road and tower locations are proposed for?
- 4 A: In a sub-section entitled "Outside Preferred Development Zones (rural area development)" the
- 5 Plan says:

- 6 "The bulk of the undeveloped land in Antrim is in the western portion of the town. This area is
- 7 already subject to substantial conservation ownership or restrictive easements, and has few roads.
- 8 The constraints on future development in this area arise from steep slopes, lack of infrastructure,
- 9 and preservation of wetlands and wildlife habitats.
- 10 i. Large areas of the rural land in Antrim are unsuited for high intensity uses such as homes,
- 11 roads, and commercial buildings. Many of these areas have remained undeveloped due to their
- economic limitations but contribute to the quality of life enjoyed by the citizens of Antrim as open
- 13 space.

- 1 ii. Open Space Conservation Plan for Antrim (see Appendix 2): This plan identifies priority
- 2 areas for conservation and recommends the use of conservation easements to permanently protect
- 3 these areas. The major areas identified in the plan cover much of the part of the town west of Gregg
- 4 Lake from the Hillsborough and Windsor town lines south to the Hancock town line. [Note: This
- 5 Plan was adopted at Town Meeting unanimously in 2006.]
- 6 iii. Development of the rural areas of Antrim pits the desires of the citizens to protect the small
- 7 town and rural character of Antrim against the interest and property rights of land holders.
- 8 Therefore, care must be taken by the Planning Board when managing growth in this area so that the
- 9 rights of the property owners are not excessively restricted. However, there are several tools the
- 10 Planning Board may use to encourage the property owners and developers to use their property in a
- way that is consistent with the vision of the citizens as put forth in the master plan.
- 12 a. Conservation Easements: Land under a conservation easement remains in private ownership
- and on the tax rolls but is prevented from being developed. Conservation easements can be acquired
- 14 through purchase or donation from landowners.
- 15 b. Open Space Development: This development tool involves the grouping of homes on one
- part of the property while the remaining land is left as open space. This space may be used for
- agriculture, recreation, or managed woodland. The open space is then permanently protected by a
- 18 conservation easement. Adequate provisions for sewage disposal, water, and roadways must be
- 19 made. This method is very successful in protecting land for open space and allows owners to retain
- 20 the economic value of their land. Incentives for the developer may involve allowing more units to be
- built than would otherwise be available under traditional regulations.
- 22 c. Settlement Density: The rural areas of Antrim vary as to their ability to support homes,
- 23 roads, and septic systems. Since these areas are not generally serviced by public utilities, the impact
- of housing on the land should be minimized. This impact should be managed primarily by requiring
- 25 appropriate minimum lot sizes and frontages in the rural and rural conservation districts. The
- 26 Planning Board should review this requirement from time to time to ensure it adequately supports
- 27 the intent of the citizens to protect the town's rural character.
- 28 d. Home Occupations and Home Based Business: Since the rural areas of town generally do
- 29 not have the infrastructure to support mid- to large scale commercial activity, it is important that

- 1 these areas allow Home Occupations and Home Based Businesses. Small scale businesses bring vital
- 2 local services to the citizens (business services, building trades, traditional crafts, law services, etc.),
- 3 attract people with a long-term commitment to the town, and create a diversified economic base for
- 4 commercial activity in town. However, these businesses are constrained by the need to remain fairly
- 5 small and unobtrusive to the neighborhood. Reasonable restrictions should be developed to allow
- 6 for the development of small to medium sized new businesses in the rural areas as well as the
- 7 growth of existing businesses, while protecting the property rights of the residential owners.
- 8 Agricultural based businesses and businesses that use the land in its open state will be encouraged.
- 9 e. Infrastructure Improvements: In the rural areas the town should refrain from over-building
- 10 roads and other infrastructure which will encourage the over development of these areas. The town
- should also be wary of accepting privately built roads as town roads in these areas as it will lead to
- fragmented assets that are expensive and inefficient to maintain and repair."
- 13 Q: What does the Economic Development section of the Master Plan say about wind
- 14 development in Antrim?
- 15 A: In the Infrastructure Recommendations of this section of the Plan, it says:
- 16 "Explore the use of alternative energy sources including geothermal, solar, wood pellets, wind, and
- water power in providing long-term improvements in a sustainable fashion."
- 18 Q: What is the purpose of zoning ordinances in New Hampshire towns?
- 19 A: RSA 674:17 says that the purpose of zoning in NH towns and cities is:
- 20 "I. Every zoning ordinance shall be adopted in accordance with the requirements of RSA 674:18.
- 21 Zoning ordinances shall be designed:
- 22 (a) To lessen congestion in the streets;
- 23 (b) To secure safety from fires, panic and other dangers;
- 24 (c) To promote health and the general welfare;
- 25 (d) To provide adequate light and air;
- 26 (e) To prevent the overcrowding of land;
- 27 (f) To avoid undue concentration of population;

- 1 (g) To facilitate the adequate provision of transportation, solid waste facilities, water, sewerage, schools, parks, child day care;
  - (h) To assure proper use of natural resources and other public requirements;
  - (i) To encourage the preservation of agricultural lands and buildings and the agricultural operations described in RSA 21:34-a supporting the agricultural lands and buildings; and
  - (j) To encourage the installation and use of solar, wind, or other renewable energy systems and protect access to energy sources by the regulation of orientation of streets, lots, and buildings; establishment of maximum building height, minimum set back requirements, and limitations on type, height, and placement of vegetation; and encouragement of the use of solar skyspace easements under RSA 477. Zoning ordinances may establish buffer zones or additional districts which overlap existing districts and may further regulate the planting and trimming of vegetation on public and private property to protect access to renewable energy systems.
- II. Every zoning ordinance shall be made with reasonable consideration to, among other things, the character of the area involved and its peculiar suitability for particular uses, as well as with a view to conserving the value of buildings and encouraging the most appropriate use of land throughout the municipality.
- III. Except as provided in RSA 424:5 or RSA 422-B or in any other provision of Title XXXIX, no city, town, or county in which there are located unincorporated towns or unorganized places shall adopt a zoning ordinance or regulation with respect to antennas used exclusively in the amateur radio service that fails to conform to the limited federal preemption entitled Amateur Radio Preemption, 101 FCC 2nd 952 (1985) issued by the Federal Communications Commission."
- 22 Q: Does Antrim have zoning?
- 23 A: Yes.

4

5

6

7 8

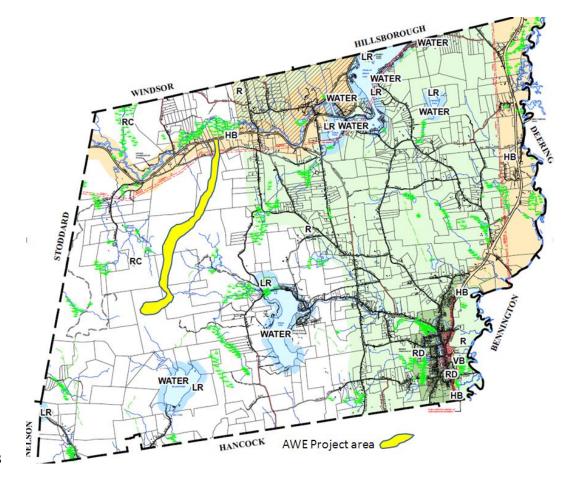
9

10

- 24 Q: When did Antrim adopt zoning ordinances?
- 25 A: Antrim first adopted zoning ordinances in 1974.
- 26 Q: Have amendments to the zoning ordinances been adopted since 1974?
- 27 A: These ordinances have been amended twenty times since initial adoption.
- 28 Q: What does the Antrim Zoning Ordinance cover?
- 29 A: The sections of the Antrim Zoning Ordinance are:
- 30 ARTICLE I GENERAL PROVISIONS
- 31 ARTICLE II ZONING DISTRICTS

- 1 ARTICLE III DEFINITIONS
- 2 ARTICLE IV VILLAGE BUSINESS DISTRICT (VB)
- 3 ARTICLE V HIGHWAY BUSINESS DISTRICT (HB)
- 4 ARTICLE VI RESIDENTIAL DISTRICT (R)
- 5 ARTICLE VII RURAL DISTRICT (RA)
- 6 ARTICLE VIII LAKEFRONT RESIDENTIAL DISTRICT (LR)
- 7 ARTICLE IX RURAL CONSERVATION DISTRICT
- 8 ARTICLE X STEEP SLOPES DISTRICT
- 9 ARTICLE XI WETLANDS DISTRICT
- 10 ARTICLE XI-A SHORELAND PROTECTION DISTRICT
- 11 ARTICLE XI-B AQUIFER AND WELLHEAD PROTECTION DISTRICT
- 12 ARTICLE XII FLOODPLAIN DEVELOPMENT DISTRICT (FDD)
- 13 ARTICLE XII-A INSTITUTIONAL DISTRICT
- 14 ARTICLE XIII SPECIAL EXCEPTION
- 15 ARTICLE XIV SUPPLEMENTAL REGULATIONS
- 16 ARTICLE XIV-A HOME BASED BUSINESSES
- 17 ARTICLE XIV-B PERSONAL WIRELESS SERVICE FACILITY
- 18 ARTICLE XIV-C OPEN SPACE RESIDENTIAL DEVELOPMENT (OSRD)
- 19 ARTICLE XIV-D SMALL WIND ENERGY SYSTEMS
- 20 ARTICLE XV OFF-STREET PARKING, LOADING AND UNLOADING REGULATIONS
- 21 ARTICLE XVI NON-CONFORMING USES, STRUCTURES AND LOTS
- 22 ARTICLE XVII SIGN ORDINANCE "Purpose and Intent"
- 23 ARTICLE XVIII ADMINISTRATION AND ENFORCEMENT
- 24 ARTICLE XIX ZONING BOARD OF ADJUSTMENT
- 25 ARTICLE XX AMENDMENTS

- 1 ARTICLE XXI APPEALS TO THE BOARD OF ADJUSTMENT
- 2 ARTICLE XXII VALIDITY/SEVERABILITY
- 3 ARTICLE XXIII REPEALER
- 4 ARTICLE XXIV REMEDIES
- 5 ARTICLE XXV PENALTIES
- 6 ARTICLE XXVI EFFECTIVE DATE
- 7 Q: What are the zoning districts that cover the area of Antrim being proposed for wind
- 8 developed by Antrim Wind Energy?
- 9 A: Most of the wind development proposed by Antrim Wind Energy (i.e. over 90% of the access
- 10 road and all of the wind towers) is in the Rural Conservation Zone. The entrance of the access
- road from Route 9 (approximately 1,100 feet), including the proposed sub-station, is in the Highway
- Business District. The following zoning map shows an approximation of this:



- 1 Q: What are the principal permitted uses, accessory uses and special exception uses in the
- 2 Highway Business District?
- 3 A: The Highway Business District principal permitted uses, accessory uses and special exception
- 4 uses are:
- 5 1. Principal permitted uses:
- 6 a. Single family dwellings
- 7 b. Duplex dwellings
- 8 c. Multi-family dwellings
- 9 d. Public and private schools
- 10 e. Churches
- 11 f. Public utilities
- g. Home-based businesses
- 13 h. Retail businesses
- i. Convenience stores
- 15 j. Restaurants
- 16 k. Business and professional office
- 17 1. Veterinary clinics
- 18 m. Kennels, boarding and/or breeding
- 19 n. Banks and financial institutions
- 20 o. Personal services (Deleted March 13, 2001)
- 21 p. Hospitals and nursing homes
- 22 q. Motels, hotels, motor inns, tourist homes and bed and breakfast

- 1 r. Funeral homes
- 2 s. Social clubs
- 3 t. Automotive sales, service and rental
- 4 u. Gasoline service stations
- 5 v. Laundromats and dry cleaning establishments
- 6 w. Wholesale, warehouse and storage facilities
- 7 x. Motor freight (truck) terminals, bulk storage, warehousing truck repair facilities, and outside
- 8 parking for tractor-trailers and employees
- 9 y. Truck, recreational vehicle, marine and heavy equipment sales and service
- 10 z. Mini-warehouse/storage facilities
- 11 aa. Beverage and bottling distribution
- bb. Laboratories
- 13 cc. Industrial parks
- 14 dd. Printing and publishing establishments
- ee. Building materials supply
- 16 ff. Recreational vehicle park
- 17 gg. Recreational facilities
- 18 hh. Farms and agricultural activities excluding pelt ranching and raising of more than (20) swine
- 19 ii. Roadside stands
- 20 jj. Stables and riding academies
- 21 kk. Condominiums and cluster housing developments

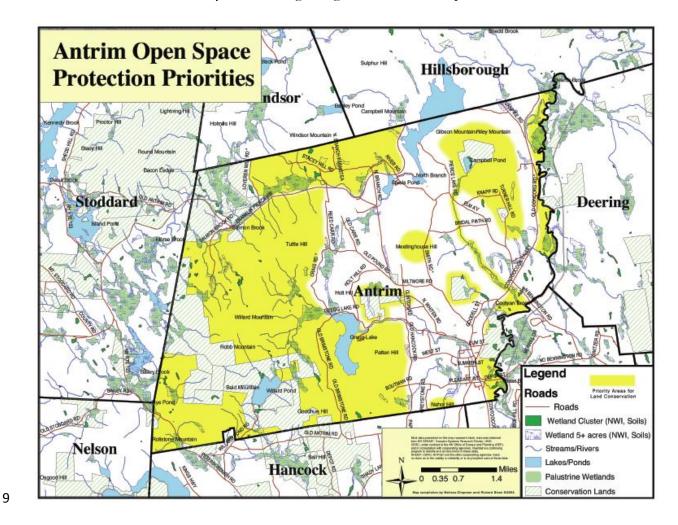
- 1 ll. Light manufacturing
- 2 mm. Farm employee housing
- 3 nn. Manufactured Housing Units
- 4 oo. Mixed Use (Any combination of residential, commercial, public, etc.) (as listed under primary
- 5 uses)
- 6 pp. Personal Wireless service Facility
- 7 2. Accessory uses:
- 8 a. Any use accessory to a principal permitted use
- 9 b. Signs as permitted in Article XVII.
- 10 c. Fences as permitted in Article XIV.
- 11 d. Parking and loading areas as permitted in Article XV.
- 12 e. Storage and parking of major recreation equipment as permitted in Article XIV
- 13 f. Private swimming pools, tennis courts and greenhouses.
- 3. <u>Special Exception uses</u> (as permitted in Article XIII):
- a. Conversion apartments
- 16 b. Elderly housing
- 17 c. Manufactured housing parks
- 18 Q: What are the permitted uses in the Rural Conservation District?
- 19 A: Rural Conservation District principal permitted uses, accessory uses and special exception uses
- **20** are:
- 21 1. <u>Principal permitted uses</u>:
- 22 a. Single-family dwellings.

- 1 b. Duplex dwellings (Deleted March 10, 2005)
- 2 c. Public and private schools (all levels)
- 3 d. Churches (see Article XIV Supplemental Regulations)
- 4 e. Public utilities
- 5 f. Home-based businesses (see Article XIV Supplemental Regulations)
- 6 g. Kennels, boarding and/or breeding
- 7 h. Public and private recreational facilities
- 8 i. Farms and agricultural activities excluding pelt ranching and raising of more than twenty (20)
- 9 swine
- 10 j. Roadside stands
- 11 k. Stables and riding academies
- 12 1. Farm employee housing
- m. Manufactured Housing Units
- 14 n. Personal Wireless Service Facilities
- 15 2. <u>Accessory uses:</u>
- 16 a. Any use accessory to a principal permitted use
- 17 b. Signs as permitted in Article XVII
- 18 c. Fences as permitted in Article XVI
- 19 d. Parking and loading facilities as permitted in Article XV
- 20 e. Storage or parking of major recreation equipment as permitted in Article XIV
- 21 f. Private swimming pools, tennis courts and greenhouses as permitted in Article XIV

- 1 g. Retail sales of antiques, arts and crafts, handiwork and garden produce when an accessory use
- 2 to a residence
- 3 3. <u>Special Exception uses:</u>
- 4 a. Multi-family dwellings (Site Plan Review required) (Deleted March 10, 2005)
- 5 b. Bed and breakfast establishments
- 6 c. Recreational vehicle park
- 7 d. Manufactured housing parks
- 8 e. Raising animals for their pelt or pelt ranches
- 9 f. Accessory Living Units
- 10 Q: Under the zoning ordinance in Antrim, is it possible to build an industrial scale wind
- 11 farm in Antrim as being proposed by Antrim Wind Energy?
- A: It is not a permitted use so under state law, if a variance is granted by the Zoning Board of
- Adjustment, then it could be built but only if it also successfully undergoes major site plan review
- 14 before the Planning Board.
- 15 Q: What are the criteria that must be met for the Zoning Board of Adjustment to grant a
- 16 variance?
- 17 A: Article XIX of the Antrim Zoning Ordinance is Zoning Board of Adjustment. The criteria for
- granting a variance in this section of the ordinance is (as authorized in RSA 674:33):
- 19 "Grant Variances: The Zoning Board of Adjustment may authorize, upon appeal in specific cases,
- such variance from the terms of the Zoning Ordinance as will not be contrary to the public interest.
- 21 A Variance may be granted if, owing to special conditions, a literal enforcement of the provisions of
- 22 the ordinance will result in unnecessary hardship, and so that the spirit of the ordinance shall be
- observed and substantial justice done. In granting any Variance, the Board may attach such
- reasonable conditions and safeguards as it may deem necessary to implement this Ordinance and to

- 1 protect the public interest. The board may grant a Variance provided the following conditions have
- 2 been satisfied:
- 3 a. No diminution in value of surrounding properties would be suffered.
- 4 b. Granting the permit would be of benefit to the public interest.
- 5 c. Denial of the permit would result in unnecessary hardship to the owner
- 6 seeking it.
- 7 d. By granting the permit substantial justice would be done.
- 8 e. The use must not be contrary to the spirit of the Ordinance."
- 9 Q: What does state law require of local zoning regulations relative to renewable energy?
- According to RSA 674:17(j), planning boards should, in their zoning ordinances, "...encourage the
- installation and use of solar, wind, or other renewable energy systems." RSA 674:36(k) also
- encourages "the installation and use of solar, wind, or other renewable energy systems and protect
- access to energy sources by the regulation of orientation of streets, lots, and buildings...and
- encouragement of the use of solar skyspace easements under RSA 477."
- 15 Q: Does the Antrim zoning ordinance allow wind energy to be developed in town?
- 16 A: Yes. The Antrim Zoning Ordinance includes Article XIV-D Small Wind Energy Systems. This
- ordinance, adopted in 2009, is designed to "...accommodate small wind energy systems in
- 18 appropriate locations, while protecting the public's health safety and welfare." This ordinance is for
- 19 wind energy system with a rated capacity of 100 kilowatts or less. So the Antrim zoning ordinance
- allows for small wind but not large industrial scale wind.
- 21 Q: Does Antrim have an Open Space Conservation Plan?
- A: Yes, in 2005 the Antrim Board of Selectmen asked me to chair an Open Space Committee
- whose purpose it was to develop an Open Space Conservation Plan for Antrim.
- 24 Q: What kind of process did the committee use to develop the Open Space Conservation
- 25 Plan?

- 1 A: The Committee held several public hearings, conducted a survey of citizens, and deliberated
- 2 within the Committee to come up with the Plan.
- 3 Q: What does the Antrim Open Space Conservation Plan say about the area of Antrim
- 4 proposed for the industrial wind farm?
- 5 A: Citizens in town made it clear that this entire area should not be developed and the plan states
- 6 this. Further, the Open Space Conservation Plan was adopted unanimously at Town Meeting in
- 7 2006 and is also part of the Master Plan. The following map from the Open Space Conservation
- 8 Plan shows the entire area in yellow designating it as desirable for permanent conservation.



#### Q: What Exhibits are contained your testimony?

- 11 A: My resume, The Antrim Master Plan, Zoning Ordinance, Open Space Conservation Plan and the
- various zoning votes at Town Meeting from 2011 to 2014.

1	Q: Do you have anything to add to this testimony?
2	A: No, that concludes my testimony.
3	
4	
5	
6	
7	
8	
9	
10	
11	
12	
13	
14	
15	
16	
17	
18	
19	
20	
21	

1	Appendix - Exhibit List
---	-------------------------

2 CAL Exhibit A Levesque Resume

3 CAL Exhibit B Antrim Master Plan

4 CAL Exhibit C Antrim Zoning Ordinance

5 CAL Exhibit D Antrim Open Space Conservation Plan

6 CAL Exhibit E Zoning Ordinance votes

# TOWN OF ANTRIM NEW HAMPSHIRE

## ZONING ORDINANCES

ADOPTED MARCH 5, 1974

AMENDED MARCH 8, 1977 MARCH 14, 1978

ADOPTED (PREVIOUS VERSIONS & AMENDMENTS REVOKED)
MARCH 14, 1989

#### AMENDED

MARCH 13, 1990	MARCH 11, 2003	
NOVEMBER 6, 1990	MARCH 9, 2004	
MARCH 12, 1991	MARCH 10, 2005	
MARCH 10, 1992	MARCH 14, 2006	
MARCH 9, 1993 MARCH 8, 1994	MARCH 13, 2007	
	MARCH 11, 2008	
MARCH 14, 1995	MARCH 10, 2009	
MARCH 10, 1998	MARCH 9, 2010	
MARCH 14, 2000	MARCH 10, 2015	
MARCH 13, 2001	MARCH 8, 2016	

## TOWN OF ANTRIM

## **ZONING ORDINANCE - TABLE OF CONTENTS**

	PAGE NO.
ARTICLE I - GENERAL PROVISIONS	I - 1
Short Title	I - 1
Purpose	I - 1
Scope	I - 1
Application	I - 2
Warning and Disclaimer of Liability	I - 2
ARTICLE II - ZONING DISTRICTS	П - 1
Zoning Districts	II - 1
Official Zoning Map	II - 1
Boundaries of Zoning Districts	II - 1
ARTICLE III - DEFINITIONS	III - 1
General Interpretation	III-1
Definitions	III-1
ARTICLE IV - VILLAGE BUSINESS DISTRICT (VB)	IV - 1
Purpose	IV - 1
Principle Permitted Uses	IV - 1
Accessory Uses	IV - 2
Special Exception Uses	IV - 2
Lot, Yard and Height Requirements	IV - 3
Special Setback (Buffer Strip) Provisions	IV - 5
ARTICLE V - HIGHWAY BUSINESS DISTRICT (HB)	V - 1
Purpose	V-1
Principle Permitted Uses	V-1
Accessory Uses	V-3
Special Exception Uses	V-3
Lot, Yard and Height Requirements	V-3
Special Setback (Buffer Strip) Provisions	V-4

ARTICLE VI - RESIDENTIAL DISTRICT (R)	VI - 1
Purpose	VI-1
Principle Permitted Uses	VI-1
Accessory Uses	VI-1
Special Exception Uses	VI-1
Lot, Yard and Height Requirements	VI-2
ARTICLE VII - RURAL DISTRICT (RA)	VII - 1
Purpose	VII-1
Principle Permitted Uses	VII-1
Accessory Uses	VII-1
Special Exception Uses	VII-2
Lot, Yard and Height Requirements	VII-2
ARTICLE VIII - LAKEFRONT RESIDENTIAL DISTRICT (LR)	VIII - 1
Purpose	VIII-1
Principle Permitted Uses	VIII-1
Accessory Uses	VIII-1
Special Exception Uses	VIII-1
Lot, Yard and Height Requirements	VIII-2
ARTICLE IX - RURAL CONSERVATION DISTRICT	IX - 1
Purpose	IX-1
Principle Permitted Uses	IX-1
Accessory Uses	IX-1
Special Exception Uses	IX-2
Lot and Area Requirements	IX-2
ARTICLE X - STEEP SLOPES DISTRICT	X - 1
Purpose	X-1
Overlay Map	X-1
Permitted Uses	X-1
Minimum Lot Size	X-1
ARTICLE XI - WETLANDS DISTRICT	XI - 1
Purpose	XI-1
Permitted Uses	XI-3
Special Provisions	XI-3

Minimum Lot Size	XI-4
Special Use Permit	XI-4
ARTICLE XI-A - SHORELAND PROTECTION DISTRICT	XI-A-1
Authority	XI-A-1
Purpose	XI-A-1
Definitions	XI-A-1
Shoreland Protection District	XI-A-4
Prohibited Uses	XI-A-4
Restricted Uses	XI-A-4
Natural Wood Buffer	XI-A-5
Subsurface Waste Water Disposal Systems	XI-A-6
Erosion & Siltation Control	XI-A-6
Minimum Lot Requirements	XI-A-7
Water Dependant Uses & Structures	XI-A-7
Cluster of Open Space Developments	XI-A-8
Non Conforming Lots of Record	XI-A-8
Non Conforming Structures	XI-A-9
Non Conforming Uses	XI-A-9
Commonly Used Water Front Parcels or Lots	XI-A-9
Land Clearing for Agriculture Purposes	XI_A-10
Relationship Between State & Local Requirements	XI-A-10
Saving Clause	XI-A-10
Effective Date	XI-A-10
ARTICLE XI-B - AQUIFER AND WELLHEAD PROTECTION DISTRICT	XI-B-1
Authority	XI-B-1
Purpose	XI-B-1
Definitions	XI-B-1
Aquifer Protection District Boundaries	XI-B-3
Applicability	XI-B-4
Performance Standards	XI-B-4
Spill Prevention, Control, and Countermeasure (SPCC) Plan	XI-B-5
Permitted Uses	XI-B-6
Prohibited Uses	XI-B-6
Conditional Uses	XI-B-7
Existing Nonconforming Uses	XI-B-8
Exemptions	XI-B-8
Relationship Between State and Local Requirements	XI-B-9
Maintenance and Inspection	XI-B-9
Enforcement Procedures and Penalties	XI-B-9
Saving Clause	XI-B-9

ARTICLE XII - FLOODPLAIN DEVELOPMENT DISTRICT (FDD)	XII - 1
Purpose	XII-1
Definitions	XII-1
Permits	XII-5
Water & Sewer Systems	XII-5
Certification of Flood Proofing	XII-5
Permits from State & Local Agencies	XII-6
Alteration of Relocation of a Watercourse	XII-6
Construction in a Flood Hazard Area	XII-6
Variances & Appeals	XII-8
ARTICLE XII-A - INSTITUTIONAL DISTRICT	XII-A-1
Purpose	XII-A-1
Permitted Uses	XII-A-1
Lot Requirements	XII-A-1
ARTICLE XII-A - INSTITUTIONAL DISTRICT	XII-A-1
Purpose	XII-A-1
Permitted Uses	XII-A-1
Lot Requirements	XII-A-1
ARTICLE XIII - SPECIAL EXCEPTIONS	
Special Exception Uses	XIII-2
Conversion Apartments	XIII-2
Elderly Housing	XIII-2
Manufactured Housing Park	XIII-4
Recreation Vehicle Parks & Campgrounds	XIII-6
Junk Yards & Automobile Graveyard	XIII-6
Accessory Living Units	XIII-6
ARTICLE XIV - SUPPLEMENTAL REGULATIONS	XIV - 1
Additional Dwellings	XIV-1
Cellar Dwellings	XIV-1
Clear Sight Triangle	XIV-1
Accessory Building	XIV-1
Essential Services	XIV-1
Fences and Hedges	XIV-1
General Storage	XIV-2
Height Regulation Exceptions	XIV-2

Junk Yards	XIV-2
Patios	XIV-3
Private Swimming Pools	XIV-4
Recreational Vehicles and Recreational Equipment	XIV-4
Temporary Uses	XIV-5
Yard Requirements	XIV-6
Home Occupations	XIV-7
Ruins	XIV-7
Light Manufacturing	XIV-7
Back Lots	XIV-8
Recreation Facilities	XIV-8
Farm Employee Housing	XIV-8
Manufactured Housing Units	XIV-9
Duplex Housing	XIV-9
Multifamily Dwellings	XIV-9
ARTICLE XIV-A HOME BASED BUSINESSES	XIV-A-1
Purpose	XIV-A-1
Definitions	XIV-A-1
Criteria for Home Based Businesses	XIV-A-1
Constraints	XIV-A-1
Administration and Enforcement	XIV-A-2
ARTICLE XIV-B PERSONAL WIRELESS SERVICE FACILITY	XIV-B-1
Purpose and Intent	XIV-B-1
Applicability	XIV-B-1
Definitions	XIV-B-1
District Regulations	XIV-B-3
Use Regulations	XIV-B-4
Dimensional Requirements	XIV-B-5
Performance & Design Standards	XIV-B-6
Verification, Monitoring & Maintenance	XIV-B-10
Abandonment or Discontinuation of Use	XIV-B-12
Timing of Operation	XIV-B-13
ARTICLE XIV-C OPEN SPACE RESIDENTIAL DISTRICT (OSR	D) XIV-C-1
Authority	XIV-C-1
Purpose	XIV-C-1
Background	XIV-C-1
Benefits	XIV-C-1
Definitions	XIV-C-2

XIV-C-4
XIV-C-4
XIV-C-6
XIV-C-7
XIV-C-7
XIV-C-8
XIV-D-1
XIV-D-1
XIV-D-2
XIV-D-3
XIV-D-6
XIV-D-6
XIV-D-7
XV - 1
XV-1
XV-2
XV-5
XV-6
XV-6
XV-6
XV-7
XVI - 1
XVI-1
XVI-1
XVI-2
XVI-2
XVI-3
XVI-3
XVII - 1
XVII-1
XVII-2
XVII-3
XVII-3
XVII-4
XVII-4

Signs Permitted as Special Exceptions	XVII-4
Additional Sign Requirements	XVII-5
Non-Conforming Signs	XVII-5
Requirements for Permit from Building Inspector	XVII-5
Requirements for Special Exception Applications for Signs	XVII-6
Exemptions	XVII-6
ARTICLE XVIII - ADMINISTRATION AND ENFORCEMENT	XVIII - 1
Authority	XVIII-1
Office of Zoning Officer	XVIII-1
Duties and Powers of the Board of Selectmen or the Zoning Officer	XVIII-1
Application for a Building Permit and a Certificate of Use & Occupancy	XVIII-2
Action on Building Permits & Certificate of Use & Occupancy	XVIII-3
Fee Schedule	XVIII-3
Notice of Violation	XVIII-3
Prosecution of Violation	XVIII-3
ARTICLE XIX - ZONING BOARD OF ADJUSTMENT	XIX - 1
Creation	XIX-1
Powers of the Zoning of Adjustment	XIX-1
ARTICLE XX - AMENDMENTS	XX - 1
ARTICLE XXI - APPEALS TO THE BOARD OF ADJUSTMENT	XXI - 1
ARTICLE XXII - VALIDITY/SEVERABILITY	XXII - 1
ARTICLE XXIII - REPEALER	XXIII - 1
ARTICLE XXIV - REMEDIES	XXIV - 1
ARTICLE XXV - PENALTIES	XXV - 1
ARTICLE XXVI - EFFECTIVE DATE	XXVI - 1
PERMITTED LISES BY DISTRICTS	APPENDIX A

Updated 3/20/08

# ARTICLE I - GENERAL PROVISIONS (Adopted March 14, 1989)

## A. Short Title

This Ordinance shall be known as the "Antrim Zoning Ordinance."

The accompanying map is a part of this Ordinance and shall be known as the "Antrim Zoning Map". The official map for administrative purposes is on record at the Town Hall.

## B. <u>Purpose</u>

The regulations of the "Zoning Ordinance" are made in accordance with the Town's Master Plan and designed:

- 1. To secure safety from fire, panic and other dangers.
- 2. To promote health and the general welfare.
- 3. To provide adequate light and air.
- 4. To prevent the overcrowding of land.
- 5. To avoid undue congestion of the population.
- 6. To facilitate the adequate provision of transportation, water, sewerage, schools, parks and other public requirements.

Such regulations are also made with consideration to the character of the districts set forth and their suitability for particular uses, and encouraging the most appropriate use of land throughout the Town.

#### C. Scope

The "Zoning Ordinance" regulates within the boundaries of the Town of Antrim, New Hampshire:

- 1. The height and size of buildings and other structures.
- 2. The percentage of the lot that may be occupied.
- 3. The size of yards, courts, and other open spaces.
- 4. The density of population.

- 5. The location and use of buildings, structures and land for trade, industry, residence or other purposes.
- 6. The establishment of building lines upon any or all public roads or highways.
- 7. The amount, location and size of parking and loading facilities required for business, industry, residence or other purposes.
- 8. Establishes standards for development and review and approval processes for same.

## D. Application

In applying the provisions of the Zoning Ordinance they shall be held to be the minimum requirements as they shall apply to the use and/or occupancy of all buildings, other structures and/or lots. Where the Zoning Ordinance imposes greater restriction than those of any statute, other ordinance or regulation, the provisions of the Zoning Ordinance shall govern. The Zoning Ordinance is not intended to interfere with any covenant or other agreement between private parties. However, where the Zoning Ordinance imposes greater restrictions than those imposed by any such easement, covenant or agreement, the provisions of the Zoning Ordinance shall govern. Where any such easement, covenant or other agreement imposes greater restrictions than those imposed by the Zoning Ordinance, those shall govern.

## E. Warning and Disclaimer of Liability

This Ordinance is enacted to protect and promote the public health and general welfare. Accordingly, it is and is hereby declared to be the intent of the Planning Board that no private rights of any kind or nature shall be created by this Ordinance or any permit issued hereunder. The issuance of any such permit is not to be relied upon by the applicant or any other person as a finding that the work and method or manner of performing the same complies with all applicable safety standards, laws, rules, codes and regulations governing same, nor shall such approval be relied upon for any other reason whatsoever, except as expressly set forth in this Ordinance. A permit issued as required by this Ordinance is not intended and shall not, in any manner be construed or held to be an approval, guarantee, warranty or representation of any kind on the part of the Town or any officer, agent or employee thereof, concerning the efficiency, adequacy, suitability and safety of that which is authorized by said permit.

This Ordinance shall not create any liability to any person on the part of the Town, or any officer, agent or employee thereof for any and all injuries and damages that may result from reliance on this Ordinance or any permit issued or decision made hereunder.

Updated 12/2/03

# ARTICLE II – ZONING DISTRICTS (Adopted March 14, 1989)

## A. Zoning Districts

The Town of Antrim is hereby divided into the following Zoning Districts:

- 1. VB Village Business
- 2. HB Highway Business
- 3. R Residential
- 4. RA Rural
- 5. LR Lakefront Residential
- 6. RC Rural Conservation
- 7. SS Steep Slopes
- 8. W Wetlands
- 9. FDD Floodplain Development District
- 10. I Institutional District
- 11. SPD Shoreland Protection District

## B. Official Zoning Map

The location and boundaries of the aforementioned zones are established as shown on the Zoning Maps for the Town of Antrim dated January 1, 1988, January 4, 1990, January 3, 1994, and January 5, 1995. Any changes in the Route 9 Highway Business (HB) District shown on the January 5, 1995 Zoning Map supersedes those shown on the January 1, 1988, the January 4, 1990 and the January 3, 1994 map.

The Rural Conservation District shall include the land north of Route 9 bounded on the west and north by the Town line, on the south by the Highway Business District, on the east by a line running approximately north/south located a distance of 1,000 feet to the west of Liberty Farm Road as shown on the Antrim Addendum dated December 13, 1989. (Adopted March 13, 1990)

## C. Boundaries of Zoning Districts

- 1. Where a Zoning District Boundary Approximately Follows The Centerline of a Street or Alley: The centerline of such street or alley shall be interpreted to be the Zoning District Boundary.
- 2. Where a Zoning District Boundary Approximately Parallels a Street Lot Line or Alley Lot Line: The boundary shall be interpreted as being parallel to it and at such distance from it as indicated on the Zoning Map. If no distance is given, such dimension shall be determined by the use of the scale shown on the official Zoning Map.
- 3. Where a Zoning District Boundary Approximately follows a Lot Line: The lot line shall be interpreted to be the Zoning District Boundary

- 4. Where a Zoning District Boundary Follows a Body of Water: The boundary shall be interpreted to be the centerline of a river, creek, stream, or as dimensioned on the Zoning Map.
- 5. <u>Submerged Areas:</u> In all areas within the Town which are under water and are bounded by two or more Zoning Districts, the boundary lines of these districts shall be extended to the center of the body of water.
- 6. <u>Classification of Annexed or Unzoned Lands</u>: For zoning purposes, all areas which are discovered to be unzoned due to administrative oversight or a change in municipal boundaries shall be classified as "RA" Rural until such time as the Ordinance and Map are officially amended to include the excluded areas and classify them in accordance with the Town's Master Plan
- 7. <u>Vacating of Public Ways</u>: Whenever any street or alley is vacated, the Zoning District or Districts adjoining such street or alley shall be automatically extended to the center of such vacated area.
- 8. <u>Boundary Determination Problems</u>: Where it is not possible or practical for the Board of Selectmen to determine the location of a Zoning District Boundary line, or if a petitioner contests the Board's determination of the boundary, the Zoning Board of Adjustment, upon appeal, shall determine and establish the location of said boundary line.
- 9. All distances pertaining to the delineation of Zoning Districts as shown on the Zoning Map shall be measured from the existing road right-of-way line when such distance is measured from a public road.
- 10. <u>Lots in Two Zoning Districts</u>: When a Zoning District Boundary divides a parcel or lot held in single or separate ownership, the regulation as to the use in the less restrictive district shall extend over the portion of the lot in the more restrictive district a distance of not more than fifty (50) feet beyond the district boundary line.
- 11. <u>Uses by Districts:</u> Permitted uses and uses permitted by Special Exception in the respective Zoning Districts are shown in Appendix A.

Updated 12/2/03

#### **ARTICLE III - DEFINITIONS**

(Adopted March 14, 1989; Amended March 11, 2008; Amended March 9, 2010)

## A. General Interpretation

For the purpose of the Antrim Town Ordinances, certain terms and words used herein shall be interpreted or defined as follows:

- 1. Words used in the present tense shall include the future.
- 2. Words used in the singular shall include the plural.
- 3. The word "person" includes a corporation as well as an individual.
- 4. The word "lot" includes the words "plot" or "tract" or "site".
- 5. The term "shall" is always mandatory.
- 6. The term "may" is always permissive.
- 7. The words "used" or "occupied" as applied to any land or buildings shall be construed to include the words intended, arranged or designated to be used or occupied.
- 8. The word "building" includes the word "structure".
- 9. Unless otherwise specified, all distances shall be measured horizontally.
- 10. Words not specifically defined herein shall have their common meaning.

#### B. Definitions

For the purpose of this ordinance, the following definitions are, for the most, placed in alphabetical order. However, due to amendments, changes, additions, etc., some definitions may not be in alphabetical order but listed at the end of this section, non-alphabetically.

ABUTTER: Any person whose property is located in New Hampshire and adjoins or is directly across the street or stream from the land under consideration by the Planning Board. For purposes of receiving testimony only, and not for purposes of notification, the term "abutter" shall include any person who is able to demonstrate that his land will be directly affected by the proposal under consideration. For purposes of receipt of notification by the municipality of a planning board hearing, in the case of an abutting property being under a condominium or other collective form of ownership, the term abutter means the officers of the collective or association as defined in RSA 356—B:3,XII. (RSA 672:3)

ACCEPTANCE: An affirmative vote by a majority of the planning board at a public meeting that an application contains all of the items required by the regulations.

ACCESSORY BUILDING or STRUCTURE: A subordinate building or a portion of the main building on a lot, the use of which is customarily incidental to that of the main or principal building.

ACCESSORY LIVING UNIT: A separate dwelling unit where at least one member residing in the dwelling unit is related to the property owner by blood, marriage or adoption or be a family caregiver. The dwelling unit may not be rented to the general public, the owner of record must reside on the property, and the utilities are not separately metered. See Article XIII Special Exceptions. (Adopted March 13, 2007)

ACCESSORY USE: A use on the same lot with, and of a nature customarily incidental and subordinate to the principal use.

ADDITION: As applied to a building or structure, means any construction which increases the area or the height of any portion of the building or structure. (Adopted March 11, 2003)

AGRICULTURE: The utilization of the land for the production and/or raising and sale of livestock, aquaculture products, floricultural and horticultural crops and other animals and insects as permitted by RSA 21:34-a. (Amended March 11, 2003)

ALTERATIONS: As applied to a building or structure, means a change or rearrangement in the structural parts or in the existing utilities, or an enlargement, whether by extending on a side, front or back or by increasing height, or the moving from one location or position to another.

AMENDMENT: A change in the wording of an ordinance or regulation.

ANNEXATION: A sale, transfer or other conveyance which involves merely an exchange of land among two or more adjacent owners and which does not increase the number of lots.

ANIMAL HOSPITAL: See Veterinary Hospital.

ANTENNA: The arrangement of wires or metal rods used in the sending and receiving of electromagnetic waves. (Adopted March 11, 2003)

ANTENNA SUPPORT STRUCTURE: Any structure mast, pole, tripod, housing, or tower utilized solely for the purpose of supporting an antenna or antennas for the purpose of transmission or reception of electromagnetic waves. (Adopted March 11, 2003)

APPLICANT: The owner or agent of the owner of any land for which a change is proposed.

APPROVAL: An affirmative vote by a majority of the Planning Board at a public meeting that the project meets the requirements of the regulations and all other applicable ordinances.

APPROVED APPLICATION: Means a final plat and all accompanying materials and fees which are required by these regulations. (Adopted March 11, 2008)

AREA, BUILDING: The total area at the main grade level of the principal building and all accessory buildings, exclusive of uncovered porches, patios and steps.

#### **AUTHORIZED AGENT:**

Of the Planning Board: The person given authority by the Planning Board to carry out certain administrative functions, such as receiving an application when it is filed, logging it in, preparing and sending notices, setting the agenda, and keeping the records of the Board. The agent makes no decisions and does not commit the Board to a course of action.

Of the Owner: A person or persons designated by the owner of the property to act in their behalf. (Amended March 11, 2003)

AUTOMOBILE REPAIR SHOPS: Any commercial enterprise used for automotive and recreational vehicle repairs. (Amended March 11, 2003)

AUTOMOBILE GRAVEYARD: See Junk Yard.

AUTOMOTIVE SALES, SERVICE, AND RENTAL: Any premise used for selling, servicing, and the rental of automobiles, recreational vehicles, trucks and trailers. (Adopted March 11, 2003)

AWNING: A roof-like structure composed of fabric or metal to fit over a fixed or mechanical frame. (Adopted March 11, 2003)

BANKS AND FINANCIAL INSTITUTIONS: A financial facility which includes, but is not limited to, Savings & Loans institutions, Credit Unions, Commercial Banks and Savings Banks. (Adopted March 11, 2003)

BASEMENT: A story partly underground but having at least one-half of its height above the average level of the adjoining ground. A basement shall be counted as a story for living purposes and for purpose of height measurement if the vertical distance between the ceiling and the average level of the adjoining ground is more than five (5) feet.

BED & BREAKFAST: A commercial facility providing shelter and/or food to itinerant travelers, operated by a resident owner or resident manager. The operation is a secondary use to the residential function, and such use shall not change the physical character of the residence. (Adopted March 11, 2003)

BEVERAGE & BOTTLE DISTRIBUTION: A facility for the receipt, warehousing, sorting and disbursement of liquid beverages for human consumption which does not involve the formulation or packaging of the product. (Adopted March 11, 2003)

BOARD, PLANNING: The Planning Board of the Town of Antrim.

BOARD OF SELECTMEN: The local governing body of the Town of Antrim.

BOARDING HOUSE: A building containing rooms rented for sleeping purposes by permanent residents and where only a general kitchen and dining accommodations may be provided within the building or in any accessory building. Boarding houses may or may not provide private bathrooms. (Adopted March 13, 2007)

BOND: Any form of security, including cash deposit, security bond, collateral, property or instrument of credit.

BOUNDARY LINE AGREEMENT: Means the agreement between two adjacent property owners which sets an unknown or poorly defined lot line between the two properties. It is not a subdivision of land (and does not require Planning Board approval), but the agreement is filed with the Hillsborough County Registry of Deeds (see RSA 472). (Adopted March 11, 2008)

BREEZEWAY: A roofed open-sided passageway connecting two structures. (Adopted March 11, 2003)

BUILDING: See structure (Amended March 14, 2006)

BUILDING, FRONTLINE OF: The face of the structure nearest the front of the lot. This face includes sun parlors, decks and covered porches, whether enclosed, or unenclosed but does not include steps.

BUILDING, HEIGHT OF: The vertical distance measured from the average elevation of the proposed finished grade of the building to the highest point of the roof.

BUILDING, MATERIALS: See Building Materials and Supplies (Adopted March 11, 2003)

BUILDING MATERIALS AND SUPPLIES: Any materials or equipment used in the construction of residential or commercial buildings and accessory structures. (Adopted March 11, 2003)

BUILDING, PRINCIPAL OR MAIN: A building which houses the principle use of the lot on which it is located. (Amended March 11, 2003)

BULK FUEL, CHEMICAL or GRAIN STORAGE: Storage tank(s) used for the storage of liquids, chemicals, or grain which may be located below ground and/or partially or wholly above ground. (Adopted March 11, 2003)

BUSINESS & PROFESSIONAL OFFICES: A commercial operation not involving any manufacturing and which would not qualify as a home business or home occupation. (Adopted March 11, 2003)

CARPORT: An open structure for the storage of one or more vehicles in the same manner as a private garage.

CELLAR: A story partly underground having more than one-half of its clear height below the average level of adjoining ground. A cellar shall not be considered in determining the permissible number of stories.

CERTIFICATE OF OCCUPANCY: A statement, based on an inspection, signed by the Board of Selectmen or their designee that a building complies with all pertinent ordinances, and is certified for use.

CERTIFIED SOIL SCIENTIST: Means a person qualified in soil classification and mapping, which is certified by the State of New Hampshire. (Adopted March 11, 2008)

CHANGE OF USE: A change of use of property occurs when the commercial or domestic activity to be conducted on a property differs significantly from that which is the primary activity currently being conducted on the property. Such a change of use requires a site plan review by the Planning Board.

CHECKLIST: A list of requirements for a completed application for a subdivision or site plan review.

CHURCHES: Any building whose primary use is as a place of worship and has been documented as such by the Internal Revenue Service. (Adopted March 11, 2003)

CLEAR SIGHT TRIANGLE: A triangular area of unobstructed vision on corner lots formed by a one hundred (100) foot sight line along the centerline of a secondary or primary road, by a twenty five (25) foot sight line from the right-of-way along the centerline of a local street and by a line joining these two sight lines at the greatest distance from their intersection.

CLUSTER HOUSING DEVELOPMENT: An area of land, controlled by a landowner or landowners organization developed as a single entity for a number of dwelling units in accordance with Supplemental Regulations Article XIV, Paragraph O. (Amended March 11, 2003)

COMMERCIAL: Engaging in a business, enterprise or other undertaking for profit or non profit. An approved site plan review is required prior to the commencement of the proposed activity unless the enterprise (1) is a Home Occupation or (2) is not a 'Change of Use.' (Amended March 11, 2008)

COMMERCIAL VEHICLE: Any vehicle designed, intended or used for the transportation of people, goods or equipment other than private passenger vehicles and trailers for the private, non-profit transport of goods, equipment other vehicles and/or boats. Such vehicles shall include buses, commercially licensed trucks that have a capacity of one (1) ton or more and include trucks, tractor-trailers, tractors, trailers and construction and/or earthmoving equipment. Farm tractors and related farm equipment shall be excluded from this definition.

CONCEPTUAL CONSULTATION: An informal discussion which is non binding on all parties and which does not require a public hearing for a review of procedural requirements. (Amended March 11, 2003)

COMPLETED APPLICATION: An application, which contains sufficient information to allow the Board to proceed with consideration of the proposal and to make an informed decision. (Amended March 11, 2003)

CONDOMINIUM: Real property and any interests therein, lawfully submitted and recorded under the provisions of Condominium Act (RSA 356-B) in which undivided interests in the common area are vested in the unit owners.

CONDOMINIUM UNIT: A portion of the condominium designed and intended for individual ownership and use together with the undivided interest in the common area.

CONFLICT OF INTEREST: Direct or indirect pecuniary benefit to any person or member of the person's immediate family or to her/his employer or the employer of any member of the person's immediate family; or interest sufficient to tempt the member to serve his own personal interest to the prejudice of the interests of those for whom the law authorized and required him to act. (Adopted March 11, 2003)

CONFORMING USE: A use of buildings, structures, or land, which complies with all currently applicable provisions of this ordinance. (Adopted March 11, 2003)

CONSTRUCTED: Includes, built, erected, altered, reconstructed, moved upon or any physical operation on the premises which are required for construction. Excavation, fill, drainage, and the like, shall be considered a part of construction. (Adopted March 11, 2003)

CONTIGUOUS LOTS: Lots under the same ownership which share one or more common boundary lines. (Adopted March 11, 2003)

CONVALESCENT HOME: See Nursing Home.

CONVENIENCE STORE: A facility dedicated to the sale of sundries to the public. (Adopted March 11, 2003)

CONVERSION APARTMENT: The remodeling of a building to include two (2) dwelling units or the remodeling of a single-family dwelling into two separate dwelling units; where the dwelling unit(s) is/are rented to the general public as a residence. (Adopted March 13, 2007)

CUL-DE-SAC: A local street having only one (1) outlet and having a circular terminal for the safe and convenient reversal of traffic movement.

DAY CARE CENTER: An establishment not located in a dwelling unit which provides care for persons, which charges for their care and which holds all legally required licenses and approvals. (Adopted March 11, 2003)

DAY CARE HOME: A private home providing day care, which charges for their services and which holds all legally required licenses and approvals. A Day Care Home is operated as a home business. (Adopted March 11, 2003)

DECISION: The action taken by majority vote of the Planning Board to approve, conditionally approve, or disapprove an application.

DENSITY: A measure of the number of dwelling units, lots or individuals which may occupy an area of land.

DESIGN REVIEW: A preliminary, non-binding review of a proposed subdivision or site plan review which does not require a public hearing. (Amended March 11, 2003)

DISTRICT OR ZONING DISTRICT: An area constituted by or pursuant to the Zoning Ordinance and delineated by text and/or map as to location, extent, nature and contents.

DEVELOPER: The person or persons subdividing a parcel of land or constructing a commercial development or multifamily complex.

DUPLEX: A dwelling that was initially designed and constructed to contain two (2) dwelling units. The owner of the dwelling is not required to reside on the property and the dwelling units may be rented to the general public. See Article XIV Supplemental Regulations. (Adopted March 13, 2007)

DWELLING: A building containing one or more dwelling units.

DWELLING UNIT: Any building or portion thereof, which is designed and used exclusively for residential, purposes of one family, and includes complete kitchen and bathroom facilities.

EARTH: Means sand, gravel, rock, soil, or construction aggregated produced by quarrying, crushing or any other mining activity or such other naturally-occurring unconsolidated materials that normally mask the bedrock. (Adopted March 11, 2008)

EARTH-SHELTERED DWELLING: A dwelling specifically designed so most or all of the structure is situated below the average level of the adjoining ground.

EASEMENT: An interest in property owned by another that entitles its holder to a specific limited use. (Adopted March 13, 2007)

ELDERLY HOUSING: A dwelling or group of dwellings whose residency is restricted to persons fifty-five (55) years of age or older, or couples where one family member is at least fifty-five (55) years of age. The housing does not provide nursing care or medical care under the direction of licensed health care professionals. See Article XIII Special Exception. (Adopted March 13, 2007)

EXCAVATION: Means a land area which is used, or has been used, for the commercial taking of earth, including all slopes. (Adopted March 11, 2008)

EXCAVATION SITE: Means any area of contiguous land in common ownership upon which excavation takes place. (Adopted March 11, 2008)

EXCAVATION AREA: Means the surface area within an excavation site where excavation has occurred or is eligible to occur. (Adopted March 11, 2008)

FAMILY: The individuals who make up a single housekeeping unit.

FARM: Any parcel of land used for raising agricultural products.

FINAL SUBDIVISION PLAT or FINAL PLAT: The final map or drawing on which the subdivider's plan of subdivision is presented to the Planning Board.

FLOOR AREA, GROSS: The sum of the areas of several floors of a building including basement floor area.

FLOOD HAZARD AREA: The land in the floodplain within a community subject to a one-percent (1%) or greater possibility of flooding in a given year.

FRONT YARD: For the purpose of establishing setbacks, the front yard shall be determined by the 911 address. (Adopted March 13, 2007)

FRONTAGE: That side of a lot abutting on a street or way and ordinarily regarded as the front of the lot.

GASOLINE SERVICE STATION: Any retail establishment used for supplying gasoline, oil and minor accessories.

GENERAL LOCATION MAP: See Vicinity Sketch.

GRADE: The slope of a lot, road, street or other public way specified in percentage (%) terms.

GRANDFATHERED STRUCTURE: Non-conforming Structure

GROUP RESIDENCE FACILITY: An establishment that provides room and board to persons who are residents by virtue of receiving specialized services limited to health, social and/or rehabilitative services provided by a governmental agency, their licensed or certified agents or any other responsible nonprofit social service corporation. These services shall be provided in a family environment and only to persons who are children under 18 years of age, physically or mentally handicapped of any age, or elderly who are in need of specialized services.

HIGHWAYS (Town), Classification of: (Adopted March 9, 1993) Class V highways shall consist of all traveled highways which the Town has the duty to maintain regularly. Class VI highways shall consist of all other existing public ways, and shall include all highways discontinued as open highways and made subject to gates and bars, and all highways which have not been maintained and repaired by the Town in suitable condition for travel thereon for five (5) successive years or more.

HOME BASED BUSINESS: Any commercial activity engaged in by the resident or residents of a property that is clearly secondary to the use of the property as a residence and that meets at least one of the criteria for a Home Based Business listed in Article XIV-A Supplemental Regulations. (Requires Site Plan Review – Adopted March 13, 2007)

HOME OCCUPATION: Any commercial activity carried on entirely within a dwelling or other structure accessory to the dwelling by the resident thereof and does not meet any of the criteria for a Home Based Business listed in Article XIV-A Supplemental Regulations. (Does not require Site Plan Review – Adopted March 13, 2007)

HOME OFFICE: An office, used by the occupant of the home, which does not involve regular or frequent visitation by others.

HOTEL: A building containing rooms rented for sleeping purposes by itinerant travelers for short-term shelter and subject to the NH meals and room tax. (Adopted March 13, 2007)

HOSPITAL: An establishment for the diagnosis, treatment or other care of human ailments.

HOTEL: A building containing rooms or rented for sleeping purposes by guests and where only a general kitchen and dining room are provided within the building or in any accessory building.

ILLUMINATED SIGN: A sign lighted by or exposed to artificial lighting either by lights on or in the sign or directed toward the sign.

IMMEDIATE FAMILY: Means spouse, civil union partner, parent, child, brother, sister, mother-in-law, father-in-law, daughter-in-law, son-in-law, grandparents, grandchild, domestic partner, and significant other. (Adopted March 11, 2008)

IMPROVEMENTS: Improvements built by a subdivider during construction of a subdivision.

INDUSTRIAL PARK: A large tract of land that is operated as an integrated facility for a number of individual industries.

INN: See Hotel. (Adopted March 13, 2007)

INSTITUTIONAL USE: A public or private use or institution such as but not limited to a church, library, public or private school, hospital, shelter house or conference center.

JUNK YARD: An establishment or place of business which is maintained, operated, or used for storing, keeping, buying or selling junk or automobile parts.

KENNEL: An establishment for the raising, boarding or breeding of dogs and cats.

LAND DEVELOPMENT: The improvement of a lot or two or more contiguous lots, tracts or parcels of land.

LAUNDROMAT: A business equipped with individual clothes washing machines and/or dryers and dry-cleaning machines for the use of retail customers, exclusive of laundry facilities provided as an accessory use in an apartment house.

LIGHT MANUFACTURING: The manufacturing, compounding, assembling, processing, packaging or treatment of raw material or other products.

LOADING SPACE: An off-street space or berth on the same lot with a building or contiguous to a group of buildings, for the temporary stopping of commercial vehicles while loading or unloading merchandise or materials and which abuts upon an alley, street or other appropriate means of access.

LOCAL GOVERNING BODY: See Board of Selectmen.

LOCAL LEGISLATIVE BODY: The Town Meeting for the Town of Antrim and the body responsible for adopting and amending this Ordinance.

LOT: A tract or parcel of land designated for conveyance, or transfer of ownership, improvement or sale.

LOT AREA: The area of a lot which is situated within the property lines of said lot measured only to the right-of-way line of a street or road.

LOT CORNER: A lot situated at the intersection of two (2) streets.

LOT DEPTH: The horizontal distance between the front lot line and the rear lot line.

LOT, INTERIOR: A lot other than a corner lot.

LOT LINE ADJUSTMENT: The exchange or transfer of land between existing, adjacent lots.

LOT LINES: The lines bounding a lot as defined.

LOT OF RECORD: A tract or parcel of land which is described in a deed recorded at the Hillsborough County Registry of Deeds or which is shown on a subdivision plan recorded at the Hillsborough County Registry of Deeds.

LOT WIDTH: The horizontal distance across the lot, between the side lot lines.

MAJOR SUBDIVISION: All subdivisions not classified as minor subdivisions, including but not limited to subdivisions of four (4) or more lots, or any size subdivision requiring any new street or extension of the municipal utilities or the creation of any public improvements.

MANUFACTURED HOUSING: Any structure, transportable in one or more sections, which in the traveling mode is eight (8) body feet or more in width and forty (40) body feet or more in length, or when erected on site is three hundred twenty (320) square feet or more, and which is built on a permanent chassis and designed to be used as a dwelling with or without a permanent foundation when connected to required utilities, which include plumbing, heating and electrical systems required therein. Manufactured housing as defined in this Ordinance shall not include presite built housing as defined in RSA 674:31-a. (Adopted March 9, 1993)

MANUFACTURED HOUSING LOT: A parcel of land in a manufactured housing park, improved with the necessary utility connections and other appurtenances necessary for the erection thereon of a single manufactured housing unit.

MANUFACTURED HOUSING PARK: A parcel of land under single ownership which has been planned and improved for the placement of manufactured housing units for non-transient use.

MASTER PLAN: A comprehensive plan for development of the local community, prepared and adopted by the local Planning Board, pursuant to State Law and including any part of such plan separately adopted and any amendment to such plan, or parts thereof.

MAXIMUM LOT COVERAGE: That portion or percentage of the lot area covered by the total building area of all buildings and/or structures at ground level.

MINERAL EXTRACTION: Mineral extraction shall include all activity which removes from the surface or beneath the surface of the land some material, mineral resource or other element of economic value.

MINOR SUBDIVISION: Any subdivision containing not more than three (3) lots fronting on an existing street, not involving any new street or road, or the extension of municipal streets or utilities, or the creation of any public improvements.

MIXED USE: Any combination of residential, commercial, public, etc. (as listed under permitted uses.) (Adopted March 9, 2010)

MOTEL: Any group of attached or detached buildings containing individual sleeping or housekeeping units designed for transients.

MULTI-FAMILY: A building containing three (3) or more dwelling units and designed to be used or occupied as a residence by three (3) or more families living independently of each other and with each unit having its own exterior entrance, or an entrance from an interior hall. (Requires Site Plan Approval – Adopted March 13, 1990)

NONCONFORMING STRUCTURE: An entire structure, or a section or part of a structure, that does not fully comply with the requirements of the Antrim Zoning Ordinance or amendments heretofore and hereafter enacted, where such structure lawfully existed prior to the application of the Ordinance or amendments thereto. Such nonconforming structures include, but are not limited to, nonconforming signs. When only a section or part of the structure does not comply with the requirements of the Ordinance, only that section or part shall be subject to any restrictions or regulations concerning nonconforming structures.

NON-CONFORMING USE: A use, whether of land or structure, which does not conform with the use regulations of the district in which it is located as stated in the Antrim Zoning Ordinance or amendment heretofore and hereafter enacted, where such use is lawfully in existence prior to the enactment of the Ordinance or amendment thereto.

NURSING HOME: A proprietary or non-profit facility licensed by the State of New Hampshire for the accommodation of convalescents or chronically ill persons, in which nursing care and medical services are prescribed by, or are performed under, the general direction of persons licensed to provide such care or services in accordance with State law.

OPEN SPACE: An unoccupied space open from the ground to the sky.

OWNER: A person, group of persons, firm or firms, corporation or other legal entity having legal title to or sufficient proprietary interest in the land in question.

PARKING SPACE: A space for the temporary parking of automotive vehicles.

PATIO: An outdoor space generally used for dining, leisure, social gatherings, and/or recreation that often adjoins a residence and is typically paved with concrete, stone slabs, or paving bricks. (Amended March 11, 2008)

PERFORMANCE GUARANTEE: A cash deposit, irrevocable letter of credit, or performance bond in an amount and form satisfactory to the Planning Board. (Adopted March 11, 2008)

PLAN OR PLAT: The maps or drawings accompanying an application showing the specific location, lot boundaries and design of any proposed improvements.

PLANNING BOARD: The duly constituted Planning Board of the Town of Antrim, Hillsborough County, New Hampshire, in accordance with New Hampshire Statutes Annotated Chapter 673.

PORCH: A roofed-over structure projecting from the front, side or rear wall of a building.

PREMISE: Any lot, parcel or tract of land and any building constructed thereon.

PRESITE BUILT HOUSING (Modular Home): Any structure designed primarily for residential occupancy which is wholly or in substantial part made, fabricated, formed or assembled in offsite manufactured facilities in conformance with the United States Department of Housing and Urban Development minimum property standards and local building codes, for installation or assembly and installation, on the building site. for the purpose of this Ordinance, presite built housing shall not include manufactured housing as defined in RSA 674:31. (March 9, 1993) PRINCIPAL USE: The major, dominant use of the premises.

PRIVATE CLUB: An organization catering exclusively to members and their guests.

PROFESSIONAL OFFICE: The office of a member of a recognized profession.

PUBLIC HEARING: Means a meeting, notice of which must be given per RSA 675:7 and 676:4, I (d), at which the public is allowed to offer testimony. (Amended March 11, 2008)

PUBLIC IMPROVEMENT: Any drainage ditch, roadway, parkway, sidewalk, pedestrian way, or other facility for which the local government may ultimately assume the responsibility for maintenance and operation, or which may affect an improvement for which local government responsibility is established.

PUBLIC MEETING: Means the regular business meeting of the Planning Board as required per RSA 673:10. Notice must be posted at least 24 hours in advance and the meeting must be open to the public, although participation by the public is at the discretion of the Board. (Adopted March 11, 2008)

PUBLIC NOTICE: Notice requirements for public hearings required under the provisions of RSA 675:7 as amended.

RECREATION FACILITY (Adopted March 9, 1993): Classified as public, commercial, or non-commercial. They are defined as follows:

Public recreation facilities: Facilities or areas owned and/or operated by a local, county, or state government or school district for the use of the general public.

Commercial recreation facilities: Indoor and/or outdoor facilities that are operated as a business and where the facility is available to the general public.

Non-commercial recreation facilities: Buildings and related facilities owned or operated by a private, semi-public, or non-profit corporation, association, organization, institution, or group of individuals and established for fraternal, social, educational, recreational, or cultural enrichment of its members or patrons. Such facilities may include, but are not limited to: facilities providing temporary living quarters for recreation, education, or vacation purposes; summer camp facilities operated by a YM/WCA, scout organization or similar institution; retreat centers, private clubs or lodges, etc.; camps and retreat centers sponsored and/or owned by religious organizations; camps, recreation facilities, and other similar uses operated by a YM/WCA, United Way, or similar non-profit organization, agency or group.

RECREATIONAL VEHICLE: A temporary dwelling for travel, recreation, and vacation use.

REGISTERED CIVIL ENGINEER: A civil engineer properly registered and licensed in the State of New Hampshire.

REGISTERED LAND SURVEYOR: A land surveyor properly registered and licensed in the State of New Hampshire.

RETAIL STORE: Any enterprise whose primary business is the retail sale of purchased merchandise which involves regular frequent visits by others. (Adopted March 10, 1998)

RIDING ACADEMY: Any establishment where horses are kept for riding or driving or are incidental to the operation of any club, association, ranch or similar establishment.

RIGHT-OF-WAY: The entire width between the boundary lines of any public highway, street, avenue, or road.

RIGHT-OF-WAY WIDTH: The distance between property lines measured at right angles to the center line of any street.

ROAD, DEAD END: A road or portion of a street with only one (1) vehicular traffic outlet.

SCREENING: A material of sufficient height and density to conceal from view the structures and uses on the premises on which the screen is located.

SETBACK: The distance between a building and the nearest property line or the right-of-way of an adjacent road or street.

SEWAGE DISPOSAL SYSTEM (INDIVIDUAL): Means any onsite sewage disposal or treatment system that receives either sewage or other wastes, or both. For the purposes of this regulation, this means all components of the system, including the leach field. (Adopted March 11, 2008)

SHELTER HOUSE: See Group Residence Facility.

SIGN: Any device for visual communication that is used for the purpose of bringing the subject thereof to the attention of the public.

SINGLE-FAMILY: A dwelling containing one dwelling unit. (Adopted March 13, 2007)

SITE SPECIFIC PERMIT: A permit, which is issued when the surface area of soil is to be disturbed, as required by the State of New Hampshire Department of Environmental Services.

SPECIAL EXCEPTION: The granting of a modification of the provisions of the Antrim Zoning Ordinance as authorized in specific instances.

STEEP SLOPE: A slope in excess of fifteen percent (15%).

STOOP: A covered or uncovered area at a front, side or rear door not exceeding twenty-four (24) square feet in area.

STORY: That portion of a building included between the surface of any floor and the surface of the floor next above it; or if there be no floor above it, then the space between any floor and the ceiling next above it.

STORY, HALF: Space under a sloping roof which has a line of intersection of the roof and the wall face not more than three (3) feet above the floor level.

STRUCTURE: Any temporary or permanently constructed, erected or placed material or combination of materials in or upon the ground, including, but not limited to, buildings, garages, manufactured housing, radio towers, sheds and storage bins, storage tanks, trash disposal bins, portable carports, swimming pools and tennis courts. Signs, fences, driveways, roads, parking

areas, mailboxes, stonewalls, walkways, subsurface waste disposal facilities and essential services are exempt under this definition. (Amended March 14, 2006)

SUBDIVIDER: The owner of record of the land to be subdivided.

SUBDIVISION: The division of a lot, tract, or parcel of land into two (2) or more lots.

SWIMMING POOL, PRIVATE: A reasonably permanent pool or open tank used for swimming.

TOWN MEETING: The local legislative body of the Town of Antrim.

TOURIST HOME: A furnished dwelling unit rented to transients for a period of less than 180 days and subject to the NH meal and room tax. Tourist Homes provide private bathroom and kitchen facilities. Meals and cleaning services are on a self-service basis; Sometimes known as Corporate Housing. (Adopted March 13, 2007)

TRAILER: See Recreational Vehicle.

TRAVELED WAY: That portion of the right-of-way that is used for vehicular use.

USE: The specific purpose for which land or a building is designed or for which it is or may be occupied or maintained.

USE, MIXED: The occupancy of a building for more than one use.

VARIANCE: Permission granted by the Zoning Board of Adjustment for an adjustment to some requirement of the Zoning Ordinance.

VETERINARY OR ANIMAL HOSPITAL: A building used for the treatment, housing or boarding of domestic and farm animals by a veterinarian; also includes veterinary clinic.

VICINITY SKETCH: A map upon which the location of a proposed subdivision in the Town of Antrim is shown in relation to the streets, roads, and surface waters of the Town.

WETLAND: Areas of land where water is so abundant that it is a major factor dictating the nature of plant growth on the site.

WETLAND SCIENTIST: A person qualified in wetland classification that is certified by the State of New Hampshire. (Adopted March 11, 2008)

YARD: A space that is open to the sky and unoccupied and located on the same lot with a building or structure.

ZONING: A legal and administrative process whereby a municipality divides its territory into Districts and applies to each District a number of regulations to control the use of land.

ZONING BOARD OF ADJUSTMENT: The Zoning Board of Adjustment of the Town of Antrim duly constituted by and established pursuant to the provisions of RSA 673:1 and 673: 3.

ZONING OFFICER: The individual authorized by the Board of Selectmen to be the administrator of the daily application of the provisions contained in this Zoning Ordinance.

Updated 4/05/10

## ARTICLE IV - VILLAGE BUSINESS DISTRICT (VB)

(Adopted March 14, 1989, Amended March 9, 2010)

## A. <u>Purpose</u>

The Village Business District is intended to be a district comprised mainly of small businesses, community and municipal buildings, other public and semi public uses, and residences.

- B. Permitted Uses (Adopted March 8, 1994)
- 1. Principal permitted uses:
  - a. Single family dwellings
  - b. Duplex dwellings
  - c. Multifamily dwellings (requires Site Plan Review)
  - d. Public and private schools (all levels)
  - e. Churches (see Article XIV Supplemental Regulations)
  - f. Home-based businesses (see Article XIV Supplemental Regulations)
  - g. Retail business
  - h. Convenience stores
  - i. Restaurants
  - j. Business and professional offices
  - k. Veterinary clinics
  - 1. Banks and financial institutions
  - m. Personal services (Deleted March 13, 2001)
  - n. Hospitals and nursing homes
  - o. Motels, hotels, motor inns, tourist homes and bed and breakfast establishments
  - p. Funeral homes
  - q. Social clubs

- r. Gasoline service stations
- s. Laundromats and dry cleaning establishments
- t. Wholesale, warehouse and storage facilities
- u. Mini-warehouse/storage facilities (Deleted March 14, 2000)
- v. Laboratories
- w. Printing and publishing establishments
- x. Building materials and supply
- y. Recreational facilities
- z. Roadside stands
- aa. Condominiums and cluster developments (requires Site Plan Review)
- bb. Elderly housing (requires Site Plan Review)
- cc. Light Manufacturing (requires Site Plan Review)
- ee. Mixed Use (Any combination of residential, commercial, public, etc.) (as listed under primary uses) (Adopted March 9, 2010)
- 2. Accessory uses: (Adopted March 8, 1994)
  - a. Any use accessory to a principal permitted use
  - b. Signs as permitted in Article XVII.
  - c. Fences as permitted in Article XIV
  - d. Parking and loading facilities as permitted in Article XV.
  - e. Storage or parking of major recreation equipment as permitted in Article XIV
  - f. Private swimming pools, tennis courts and greenhouses (See Article XIV) (Adopted March 9, 1993)
- 3. Special exception uses (as permitted in Article XIII):
  - a. Conversion apartments.

## C. <u>Lot</u>, Yard and Height Requirements

## 1. Areas served by public sewer and water:

- a. Single-family detached dwelling units: The minimum lot size (area) shall be 20,000 square feet with a minimum frontage of 100 feet and minimum depth of 100 feet.
- b. Duplex dwellings: The minimum lot size (area) shall be 30,000 square feet with a minimum frontage of 125 feet and a minimum depth of 150 feet.
- c. Multi-family dwellings
  - (1) The required lot size (area) is 10,000 square feet per dwelling unit.
  - (2) The minimum required site (tract) for a multi-family dwelling is 40,000 square feet.
  - (3) The total number of dwelling units permitted on a site is calculated by dividing the size of the site by 10,000 square feet per dwelling unit, with a limit of six (6) units per dwelling.
  - (4) The minimum lot frontage is 200 feet and the minimum lot depth is 200 feet.

## d. Elderly housing:

- (1) The required lot size (area) is 3,600 square feet per dwelling unit.
- (2) The minimum required site (tract) for an elderly housing structure is 40,000 square feet.
- (3) The total number of dwelling units permitted on a site is calculated by dividing the size of the site by 3,600 square feet per dwelling unit.
- (4) The minimum lot frontage is 200 feet and the minimum lot depth is 200 feet.
- e. Non—residential structures/uses: The minimum lot size (area) shall be 20,000 square feet with a minimum frontage of 100 feet and a minimum depth of 100 feet.
- f. Back Lots (See Article XIV Supplemental Regulations)
- 2. Areas not served by public sewer and water:

- a. Single-family detached dwelling units: The minimum lot size (area) shall be 90,000 square feet with a minimum frontage of 200 feet and a minimum depth of 200 feet.
- b. Duplex dwellings: The minimum lot size (area) shall be 130,000 square feet with a minimum frontage of 300 feet and a minimum depth of 200 feet.
- c. Multi-family dwellings and elderly housing: Permitted only in cluster housing developments. (see Article XIV)
- d. Non-residential structures/uses: The minimum lot size (area) shall be 90,000 square feet with a minimum frontage of 200 feet and a minimum depth of 200 feet.
- e. Back lots (see Article XIV Supplemental Regulations)

## 3. Yard requirements:

- a. Minimum front yard depth for all uses and structures shall be 50 feet as measured from the street right-of-way.
- b. Minimum side yard depth shall be:
  - (1) Principal structures and accessory structures with more than 120 square feet of floor area 20 feet each side.
  - (2) Accessory structures with less than 120 square feet of floor area:
    - (a) Interior lot line 5 feet.
    - (b) Street side corner lot 20 feet.
- c. Minimum rear yard depth shall be:
  - (1) Principal structures and accessory structures with more than 120 square feet of floor area 20 feet.
  - (2) Accessory structures with less than 120 square feet of floor area 5 feet.
- d. Non-residential, multi-family and elderly units: The minimum side and rear yards shall be 20 feet from the lot line or 50 feet from the nearest adjacent residence, whichever is greater.
- e. Exceptions: Walls and fences shall be exempt from side and rear yard requirements as noted above. (See Article XIV)

- 4. Maximum lot coverage for principal and accessory structures shall be as follows:
  - a. Single family and duplex dwellings: 35 percent of total lot area.
  - b. Multi-family/elderly units: 30 percent of total lot area.
  - c. Non-residential uses: 40 percent of total lot area.
- 5. <u>Maximum height for all buildings</u>: 2 1/2 stories or 35 feet, whichever is less.
- D. Special Setback (Buffer Strip) Provisions

An establishment engaged in commercial activity shall maintain as green space fifty percent (50%) of the front, side and rear yard setback areas. The front yard setback shall be landscaped and the side and back yard setbacks shall be maintained to provide a reasonable measure of protection to the adjacent properties as determined by a Site Plan Review.

Updated 4/05/10

## ARTICLE V - HIGHWAY BUSINESS DISTRICT (HB)

(Adopted March 14, 1989, Amended March 9, 2010)

## A. <u>Purpose</u>

The Highway Business District is intended to foster the development of commercial and light manufacturing uses, public and semi-public uses and residential uses in the Route 202, Route 9 and the area just north of Route 9 in the vicinity of North Branch Village.

## B. Permitted uses

## 1. Principal permitted uses:

- a. Single family dwellings
- b. Duplex dwellings
- c. Multi-family dwellings (requires Site Plan Review)
- d. Public and private schools (all levels)
- e. Churches (see Article XIV Supplemental Regulations)
- f. Home-based businesses (see Article XIV Supplemental Regulations)
- g. Retail businesses
- g. Convenience stores
- i. Restaurants
- j. Business and professional office
- k. Veterinary clinics
- 1. Kennels, boarding and/or breeding
- m. Banks and financial institutions
- n. Personal services (Deleted March 13, 2001)
- o. Hospitals and nursing homes
- p. Motels, hotels, motor inns, tourist homes and bed and breakfast

r. Social clubs Automotive sales, service and rental s. t. Gasoline service stations Laundromats and dry cleaning establishments u. Wholesale, warehouse and storage facilities v. Motor freight (truck) terminals, bulk storage, warehousing truck repair facilities, w. and outside parking for tractor-trailers and employees (see Article XIV Supplemental Regulations) Truck, recreational vehicle, marine and heavy equipment sales and service X. y. Mini-warehouse/storage facilities Beverage and bottling distribution z. Laboratories aa. bb. Industrial parks Printing and publishing establishments cc. dd. Building materials supply Recreational vehicle park ee. ff. Recreational facilities Farms and agricultural activities excluding pelt ranching and raising of more than gg. (20) swine Roadside stands hh. ii. Stables and riding academies Condominiums and cluster housing developments jj. Light manufacturing kk.

Funeral homes

q.

- II. Farm employee housing as permitted in Article XIV Supplemental Regulations
- mm. Manufactured Housing Units (per Article XIV, Section W)(Adopted March 13, 2001)
- oo. Mixed Use (Any combination of residential, commercial, public, etc.) (as listed under primary uses) (Adopted March 9, 2010)

## 2. Accessory uses:

- a. Any use accessory to a principal permitted use
- b. Signs as permitted in Article XVII.
- c. Fences as permitted in Article XIV.
- d. Parking and loading areas as permitted in Article XV.
- e. Storage and parking of major recreation equipment as permitted in Article XIV
- f. Private swimming pools, tennis courts and greenhouses. (See Article XIV) (Adopted March 9, 1993)
- 3. Special Exception uses (as permitted in Article XIII):
  - a. Conversion apartments (Adopted March 9, 1993)
  - b. Elderly housing
  - c. Manufactured housing parks
- C. Lot, Yard, and Height Requirements
- 1. Lot Requirements: Areas not served by public sewer and water:
  - a. Minimum lot size: 90,000 square feet
  - b. Minimum lot frontage: 200 feet
  - c. Minimum lot depth: 200 feet
  - d. Minimum front yard setback: 50 feet from the street or highway right-of-way line.
  - e. Minimum side yard setback: 20 feet

- f. Minimum rear yard setback: 20 feet.
- g. Maximum lot coverage for principal and accessory structures: 40 percent.
- h. Maximum height for all buildings: 2 1/2 stories or 35 feet whichever is less.
- i. Duplex dwellings: see Article IV Section C Lot, Yard and Height requirements.
- j. Multi-family and elderly dwellings: see Article IV Section C Lot, Yard and Height requirements.
- k. Back Lots (see Article XIV Supplemental Regulations)

## Lot Requirements:

- 2. <u>Lot Requirements:</u> Areas served by public sewer and water:
  - a. Same as required in Article IV Section C.1.

## D. <u>Special Setback (Buffer Strip) Provisions</u>

An establishment engaged in commercial activity shall maintain as green space fifty percent (50%) of the front, side and rear yard setback areas. The front yard setback shall be landscaped and the side and back yard setbacks shall be maintained to provide a reasonable measure of protection to the adjacent properties as determined by Site Plan Review.

Updated 4/05/10

# ARTICLE VI - RESIDENTIAL DISTRICT (R) (Adopted March 14, 1989)

# A. Purpose

The Residential District is intended to be a district that provides a diversity of housing types to meet the needs of various age and interest groups. The district essentially encompasses the residential portion of the Town served by the sanitary sewer and water systems.

# B. Permitted Uses

# 1. <u>Principal permitted uses</u>:

- a. Single-family dwellings
- b. Duplex dwellings
- c. Home-based businesses (see Article XIV Supplemental Regulations)

# 2. Accessory uses:

- a. Any use accessory to a principal permitted use
- b. Signs as permitted in Article XVII
- c. Fences as permitted in Article XIV
- d. Parking and loading facilities as permitted in Article XV
- e. Storage or parking of major recreation equipment as permitted in Article XIV
- f. Private swimming pools, tennis courts and greenhouses as permitted in Article XIV (Adopted March 9, 1993)
- g. Retail sales of antiques, arts and crafts, handiwork and garden produce when an accessory use to a residence (requires Site Plan Review)

# 3. <u>Special Exception uses</u> (as permitted in Article XIII):

- a. Multi-family dwellings (require Site Plan Review)
- b. Public and private schools (all levels)
- c. Churches (see Article XIV Supplemental Regulations)
- d. Social clubs

- e. Condominiums and cluster housing developments (requires Special Exception and Site Plan Review)
- f. Conversion apartments
- g. Elderly housing (requires Special Exception and Site Plan Review)
- h. Bed and Breakfast

# C. <u>Lot, Yard and Height Requirements</u>

- 1. Areas served by public sewer and water:
  - a. Single-family detached dwelling units: The minimum lot size (area) shall be 20,000 square feet with a minimum frontage of 100 feet and a minimum depth of 100 feet.
  - b. Duplex dwellings: The minimum lot size (area) shall be 30,000 square feet with a minimum frontage of 125 feet and a minimum depth of 150 feet.
  - c. Multi-family dwellings:
    - (1) The required lot area is 10,000 square feet per dwelling unit.
    - (2) The minimum required site (tract) for a multi-family dwelling is 40,000 square feet.
    - (3) The total number of dwelling units permitted on a site is calculated by dividing the size of the site by 10,000 square feet per dwelling unit, with a maximum of six (6) units per dwelling building. Amended March 14, 2006)
    - (4) The minimum lot frontage is 200 feet and the minimum lot depth is 200 feet.

# d. Elderly housing:

- (1) The required lot area is 3,600 square feet per dwelling unit.
- (2) The minimum required site (tract) for an elderly housing structure is 40,000 square feet.
- (3) The total number of dwelling units permitted on a site is calculated by dividing the size of the site by 3,600 square feet per dwelling unit.

- (4) The minimum lot frontage is 200 feet and the minimum lot depth is 200 feet.
- e. Back Lots (see Article XIV Supplemental Regulations)

# 2. <u>Areas not served by public sewer and water:</u>

- a. Single-family detached dwelling units: The minimum lot size (area) shall be 90,000 square feet with a minimum frontage of 200 feet and a minimum depth of 200 feet.
- b. Duplex dwellings: The minimum lot size (area) shall be 130,000 square feet with a minimum frontage of 300 feet and a minimum depth of 200 feet.
- c. Multi-family dwellings and elderly housing: Permitted only in cluster housing developments. (see Article XIV)
- d. Back Lots (see Article XIV Supplemental Regulations)

# 3. <u>Yard requirements</u>:

- a. Minimum front yard depth for all uses and structures shall be 50 feet as measured from the street right-of way line.
- b. Minimum side yard depth shall be:
  - (1) Principal structures and accessory structures with more than 120 square feet of floor area--20 feet each side.
  - (2) Accessory structures with less than 120 square feet of floor area:
    - (a) Interior lot line 5 feet.
    - (b) Street side corner 20 feet
- c. Minimum rear yard depth shall be:
  - (1) Principal structures and accessory structures with more than 120 square feet of floor area--20 feet.
  - (2) Accessory structures with less than 120 square feet of floor area--5 feet.
- d. Multi-family and elderly units: The minimum side and rear yards shall be 20 feet from the lot line or 50 feet from the nearest adjacent residence, whichever is greater.

- e. <u>Exceptions</u>: Walls and fences shall be exempt from side and rear yard requirements as noted above; (see Article XIV)
- 4. <u>Maximum lot coverage for principal and accessory structures shall be as follows:</u>
  - a. Single family and duplex dwellings: 35 percent of the total lot area.
  - b. Multi-family/elderly units: 30 percent of the total lot area.
- 5. <u>Maximum height for all buildings</u>: 2 1/2 stories or 35 feet, whichever is less.
- 6. <u>Non-residential uses</u>: All non-residential uses permitted in this district shall meet the following minimum requirements:
  - a. Minimum lot size 40,000 square feet if water and sewer service and 90,000 square feet if area not served by water and sewer.
  - b. Minimum lot frontage 200 feet.
  - c. Minimum lot depth 200 feet.
  - d. Minimum front yard depth 50 feet as measured from the street right-of-way line.
  - e. Minimum side and rear yard setbacks 20 feet each.
  - f. Maximum lot coverage principal and accessory structures, 35 percent of lot area.
  - g. Maximum building height 2 1/2 stories or 35 feet, whichever is less.

Updated 12/2/03

# ARTICLE VII - RURAL DISTRICT (RA) (Adopted March 14, 1989)

# A. Purpose

The rural district is intended to be a district of rural residential dwellings complemented by other traditional rural/agricultural uses. The district also permits certain nonresidential uses that are compatible with the rural character of the district. Such uses are permitted by Special Exception.

# B. Permitted Uses

# 1. <u>Principal permitted uses:</u>

- a. Single family dwellings.
- b. Duplex dwellings.
- c. Public and private schools (all levels)
- d. Churches (see Article XIV Supplemental Regulations)
- e Home-based businesses (see Article XIV Supplemental Regulations requires Site Plan Review)
- f. Kennels, boarding and/or breeding
- g. Public and private recreational facilities
- h. Farms and agricultural activities excluding pelt ranching and the raising of more than twenty (20) swine
- i. Roadside stands
- j. Farm employee housing as permitted in Article XIV Supplemental Regulations
- k. Manufactured Housing Units (Per Article XIV, Section W)(Adopted March 13, 2001)

# 2. Accessory uses:

- a. Any use accessory to a principal permitted use
- b. Signs as permitted in Article XVII.
- c. Fences as permitted in Article XIV.

- d. Parking and loading facilities as permitted in Article XV
- e. Storage and parking of major recreation equipment as permitted in Article XIV
- f. Private swimming pools, tennis courts and greenhouses as permitted in Article XIV (Adopted March 9, 1993)
- g. Retail sales of antiques, arts and crafts, handiwork and garden produce when an accessory use to a residence (requires Site Plan Review)

# C. Special Exception Uses (See Article XIII)

- a. Multi-family dwellings (requires Site Plan Review) (Deleted March 10, 2005)
- b. Restaurants
- c. Business and professional Offices
- d. Veterinary clinics
- e. Hospitals and nursing homes
- f. Motels, hotels, motor inns, tourist homes and bed and breakfast establishments
- g. Social clubs
- h. Building materials
- i. Recreational vehicle park
- J. Conversion apartments
- k. Elderly housing (requires Special Exception and Site Plan Review)
- 1. Manufactured housing parks
- m. Raising animals for their pelt or pelt ranches (Adopted March 9, 1993)

# D. Lot, Yard and Height Requirements

- a. Minimum lot size: all uses except duplexes and as noted in Article VII Section C: 90,000 square feet.
- b. Minimum lot frontage: 200 feet

- c. Minimum lot depth: 200 feet.
- d. Minimum front yard setback: 50 feet from the street right-of-way line.
- e. Minimum side yard setback: 20 feet from property lines or minimum distance between adjacent buildings of 50 feet, whichever is greater.
- f. Minimum rear yard setback: 20 feet.
- g. Maximum lot coverage: 40 percent.
- h. Maximum building height for all buildings: 2 1/2 stories or 35 feet, whichever is less.
- i. Duplex dwellings: the minimum lot size (area) shall be 130,000 square feet with a minimum frontage of 300 feet and a minimum depth of 200 feet.
- j. Back lots (see Article XIV Supplemental Regulations)

Updated 3/10/05

# ARTICLE VIII - LAKEFRONT RESIDENTIAL DISTRICT (LR) (Adopted March 14, 1989)

# A. Purpose

The Lakefront Residential District is intended to protect certain ponds and lakes from excessive density and development with particular emphasis on: (1) protecting the water quality and adjacent shorelines of these lakes and ponds, and (2) maintaining and/or ensuring the privacy and tranquillity of those residents who own shoreline or waterfront property. The following lakes and ponds are included in this district: Gregg Lake, Franklin Pierce Lake, Willard Pond, Steele's Pond, Rye Pond, and Campbell Pond.

It is also the intent of this district to provide housing and recreational opportunities for seasonal and year-round residents who prefer to live in single-family detached housing with access to aforementioned water bodies.

### B. Permitted Uses

- 1. Principal permitted uses:
  - a. Single-family dwellings.
  - b. Duplex dwellings (Deleted as permitted use March 10, 2005 See Special Exceptions)
  - c. Home occupations and home-based businesses (see Article XIV Supplemental Regulations)

# 2. Accessory uses:

- a. Any use accessory to a principal permitted use
- b. Signs as permitted in Article XVII.
- c. Fences as permitted in Article XIV.
- d. Parking and loading facilities as permitted in Article XV
- e. Storage or parking of major recreation equipment as permitted in Article XIV
- f. Private swimming pools, tennis courts and greenhouses as permitted in Article XIV (Adopted March 9, 1993)
- 3. Special Exception Uses (See Article XIII)

- a. Public and private recreational facilities
- b. Accessory Living Units (Adopted March 9, 2004) (See Article XIV)
- c. Duplex Dwellings (Adopted March 10, 2005)(See Article XIV)

# C. Lot, Yard and Height Requirements

- 1. Minimum lot size all uses <u>except duplexes</u>: 90,000 square feet. Duplexes shall have a lot size of 130,000 square feet. (Amended March 10, 2005)
- 2. Minimum lot width all uses <u>except duplexes</u>: 200 feet. Duplexes shall have a lot width of 300 feet. (Amended March 10, 2005)
- 3. Minimum front yard setback: 50 feet from the street or road right- of-way line. And, if the property also borders on a lake or pond, the yard fronting on the water shall have 100 feet from the normal high water mark
- 4. Minimum side yard setback: 20 feet each side.
- 5. Minimum rear yard setback: 20 feet.
- 6. Maximum lot coverage: 40 percent.
- 7. Maximum building height: 2 1/2 stories or 35 feet, whichever is less.
- 8. Back Lots (See Article XIV Supplemental Regulations)
- D. Unless otherwise indicated on the Zoning Map, the Lakefront Residential District shall be an area within five hundred (500) feet of the high water mark of the bodies of water shown on the Zoning Map (Franklin Pierce Lake, Gregg Lake, Willard, Steele's, Rye and Campbell Ponds).
- E. All buildings and dwellings must comply with the regulations of the State Water Supply and Pollution Control Division so there will be no pollution of lakes, rivers or streams. Any person, firm or corporation shall be required to correct his or its septic or sewage disposal system, at his or its own expense, if said system is found to be contaminating any lake, river or stream.

Updated 3/10/05

# ARTICLE IX - RURAL CONSERVATION DISTRICT (RC) (Adopted March 14, 1989)

### A. <u>Purpose</u>

The Rural Conservation District is intended to protect, conserve and preserve the remote mountainous portions of Antrim from excessive development pressures and/or activities that would be detrimental to the unique environmental characteristics and qualities of this district and detract from the peaceful enjoyment and tranquillity that this district affords local residents.

# B. Permitted Uses

# 1. <u>Principal permitted uses:</u>

- a. Single-family dwellings.
- b. Duplex dwellings (Deleted March 10, 2005)
- c. Public and private schools (all levels)
- d. Churches (see Article XIV Supplemental Regulations)
- e. Home-based businesses (see Article XIV Supplemental Regulations)
- f. Kennels, boarding and/or breeding
- g. Public and private recreational facilities
- h. Farms and agricultural activities excluding pelt ranching and raising of more than twenty (20) swine
- i. Roadside stands
- j. Stables and riding academies
- k. Farm employee housing (see Article XIV Supplemental Regulations)
- 1. Manufactured Housing Units (See Article XIV, Section W)(Adopted March 13, 2001)

# 2. Accessory uses:

- a. Any use accessory to a principal permitted use
- b. Signs as permitted in Article XVII
- c. Fences as permitted in Article XVI
- d. Parking and loading facilities as permitted in Article XV

- e. Storage or parking of major recreation equipment as permitted in Article XIV
- f. Private swimming pools, tennis courts and greenhouses as permitted in Article XIV (Adopted March 9, 1993)
- g. Retail sales of antiques, arts and crafts, handiwork and garden produce when an accessory use to a residence (Site Plan Review required)

# 3. Special Exception uses:

- a. Multi family dwellings (Site Plan Review required) (Deleted March 10, 2005)
- b. Bed and breakfast establishments
- c. Recreational vehicle park
- d. Manufactured housing parks
- e. Raising animals for their pelt or pelt ranches (Adopted March 9, 1993)
- f. Accessory Living Units (Adopted March 9, 2004) (See Article XIV)

# C. <u>Lot and Area Requirements</u>

- 1. Minimum: 130,000 square feet.
- 2. Minimum lot frontage: 300 feet.
- 3. Minimum lot depth: 300 feet.
- 4. Minimum front yard setback: 75 feet.
- 5. Minimum side yard setback: 50 feet each side.
- 6. Minimum rear yard setback: 50 feet.
- 7. Maximum lot coverage: 25 percent.
- 8. Maximum height for all buildings: 2 1/2 stories or 35 feet, whichever is less.
- 8. Back Lots (See Article XIV Supplemental Regulations)

# Updated 3/10/05

# ARTICLE X - STEEP SLOPES DISTRICT (SS) (Adopted March 14, 1989; Amended March 13, 2007)

# A. <u>Purpose</u>

The Steep Slopes District is intended to reduce damage to streams and lakes from erosion, storm water run-off caused by improper or excessive construction, or effluent from improperly sited sewage disposal systems; to preserve vegetative cover and wildlife habitat; to preserve scenic views and protect unique and unusual natural areas.

B. The Steep Slopes District shall be considered as overlaying the Rural District and those areas, in all other districts, that are not served by public sewer and water. Any use permitted, or lot size established, in those districts so overlaid, shall only be permitted subject to the provisions of this Article.

# C. Overlay Map:

The Steep Slopes District includes all areas on the overlay map, titled Town of Antrim Slopes Map and dated September 1, 1988, that show slopes in excess of fifteen (15) percent. The map is incorporated into this Ordinance by reference.

# D. Permitted Uses:

Permitted uses and uses allowed by special exception in the underlying district are allowed so long as the lot size meets the standards in Section E below.

# E. <u>Minimum Lot Size</u>: (Adopted March 10, 1992)

In areas not served by public water and sewer and where there are wetlands and/or steep slopes, the area of contiguous, non-group 5, poorly drained soils, or non-group 6 soils, floodplain or very poorly drained soils, shall meet the following requirements:

- 1. Single-family homes with four bedrooms or less shall have 68,000 square feet with a slope less than 8%, 76,000 square feet with a slope 8 15%, or 86,000 square feet with a slope more than 15% and less than 25%.
- 2. Single family homes with more than four bedrooms shall have 15% more area for each additional bedroom over and above that required for four-bedroom, single-family homes.
- 3. Duplex dwellings with a total of not more than five bedrooms shall have 95,000 square feet with a slope less than 8%, 100,000 square feet with a slope 8 15% or 120,000 square feet with a slope more than 15% and less than 25%.

4. Duplex dwellings with more than five (5) bedrooms shall have 15% more area for each additional bedroom over and above that required for a five-bedroom, duplex dwelling. (Adopted March 13, 2007)

Note: A variance may be granted based on the results of a High Intensity Soil Survey and the Model Subdivision Regulations for Soil Based Lot Size, Rockingham County Conservation District, June 1991.

F. In the event an area is incorrectly designated as being a steep slope of between 15 and 25% or of being over 25% on the Town of Antrim Summary of Natural Features Map or that an area not so designated meets the criteria for a steep slope designation, and evidence to that effect is satisfactorily presented to the Planning Board during a site plan review or during an application for subdivision approval, or to the Board of Selectmen during an application for a building permit, such Board may determine that the restrictions contained in this article shall or shall not apply, whichever the case may be. Any necessary testing or expenses incurred to clearly delineate questionable steep slopes areas shall be at the expense of the landowner or developer.

Updated 3/13/07

### ARTICLE XI - WETLANDS DISTRICT (W)

(Adopted March 14, 1989; Amended March 11, 2008, Amended March 9, 2010)

# A. <u>Purpose</u>

The Wetlands District is intended to protect the public health, safety, general welfare and property. This ordinance section for wetlands is intended:

- 1. To be a guide in the use of wetlands in Antrim,
- 2. To aid in the protection of persons and property from the danger of floods by preserving natural floodwater storage areas,
- 3. To encourage those uses that can appropriately and safely be located in wetlands areas.
- B. The Wetlands District shall be considered as overlaying any other districts established by this Ordinance. Any use permitted in the portions of the district so overlaid shall only be permitted subject to all provisions of this Article. Any lot size established in the districts so overlaid shall only be permitted subject to the provisions of Paragraph E.2 of this Article. The Wetlands District includes all areas of wetlands identified by the use of soil surveys, examination of vegetation and/or shown on wetlands maps.
- C. Wetlands as defined by this Ordinance within the Town of Antrim shall include:
  - 1. Areas of retention of fresh water and their associated drainage ways (brooks, rivers, streams, ponds, or lakes),
  - 2. Areas where the soil series are classified as "very poorly drained" or "poorly drained" by the most recent National Cooperative Soil Survey conducted by the U.S. Department of Agriculture Soil Conservation Service and titled Soil Survey of Hillsborough County New Hampshire-Western Part or other updated survey editions.
  - 3. Areas where site-specific soils survey performed by a Town approved professional soil scientist locates poorly or very poorly drained soils not identified in the SCS published survey.
  - 4. Areas where the vegetation community is dominated by water tolerant species (hydrophytes). The vegetation communities may include but are not limited to the following species:
    - a. <u>Scrub/Shrub and/or Forested Wetlands</u> are areas where the water table is at or near the ground surface for a significant part of the year. The vegetation communities consist mostly of trees and woody shrubs including, but not limited to:

Alders Poison Sumac

Arrow-wood Red Maple Atlantic White Cedar Rhodora

Black Ash Sphagnum Moss Black Gum Spicebush

Black Spruce Sweet Pepperbush Buttonbush Tamarack (Larch)

Common Elder Willow High-bush Blueberry Winterberry

Marsh Rose

b. <u>Emergent Wetlands</u>, Also known as marshes, wet meadows or fens are characterized by erect rooted, herbaceous hydrophytes. Vegetation is present and the soil is saturated for most of the growing season. Flooding may be seasonal, permanent, irregular or temporal. The vegetation community includes, but is not limited to the following:

Arums Poison Sumac Bladderworts Pickerel Weeds

Bur-reeds Rushes

Cattails Sedges, including Bulrushes, Cotton-grasses

Duckweeds and Wool-grasses

Eelgrass Smartweeds
Frog's-bit Sweet Gale
Horsetails Waterlillies
Hydrophylus Grasses Water Milfoil

c. <u>Bogs</u> include areas where mosses cover substrates other than rock and where emergent shrubs or trees make up less than 30% of the area cover. The substrate is saturated to the surface. The water in a bog is practically devoid of oxygen and nutrients. Bogs usually develop in undrained glacial depressions. Typical plants include, but are not limited to:

Atlantic White Cedar Pink Laurel
Black Spruce Pitcher Plants
Bladderworts Rhodora
Bog or Buckbean Sedges
Bog Laurel Sheep Laurel
Bos-rosemary Sphagnum Moss

Cotton Grass Sundews High-bush Blueberry Sweet Gale

Leather Leaf

Where it is alleged that an area has been incorrectly delineated as a wetland in Antrim, or that an area not so designated meets the criteria for wetlands designation, the Planning Board shall determine whether the regulations contained herein have application.

The Planning Board shall make its judgment under this section only upon the determination by a qualified professional soil scientist and/or biologist, or botanist on the basis of additional on-site

investigation or other suitable research that the information contained on the most current Antrim Wetlands Map or SCS survey map is incorrect. This evidence shall be acceptable only when presented in written format by said scientists to the Planning Board. Any necessary testing or expenses incurred to clearly delineate questionable wetland areas shall be at the expense of the landowner or developer.

# D. Permitted Uses:

- 1. Forestry, using the Best Management Practices as outlined in the 1979 Water Supply and Pollution Control Division booklet, "Erosion Control Guidelines for Timber Harvesting," in order to protect streams from damage to prevent sedimentation.
- 2. Cultivation and harvesting of agricultural crops according to recognized soil conservation practices, including the protection of wetlands from pollution caused by the use and/or storage of fertilizers, pesticides, and herbicides used in such cultivation and sedimentation caused by erosion.
- 3. Wildlife refuges, parks, recreation uses consistent with the purpose and intent of this Ordinance such as nature trails and conservation areas.
- 4. Open spaces as permitted or required by the Subdivision regulations or the Zoning Ordinance.
- 5. State approved wetland impoundments.
- 6. Construction of wells and water supply.
- 7. Dry hydrants and fire protection ponds.

# E. Special Provisions

- 1. No septic tank or leach field may be constructed, repaired or enlarged closer than seventy-five (75) feet to any wetland.
- 2. No construction or ground disturbance shall occur within twenty-five (25) feet based on the recommendation of the Hillsborough County Soil Conservation Service of the wetland areas defined in this article, except for those items listed in Section G of this Article. This twenty-five (25) foot buffer zone shall be parallel to and surveyed from the edge of the wetland on a horizontal plane; for the purposes of protection the buffer zone shall be subject to the same regulations that apply to the filling and uses of wetlands.
- 3. The minimum dry land area must be contiguous and sufficient in size and configuration to adequately accommodate all required utilities such as sewage disposal and water supply, and leach field locations. This minimum contiguous dry land area shall be the required building site with accommodating utilities thereon. All contiguous areas shall be a

minimum of fifty (50) feet in width in order to be considered contiguous. (Adopted March 11, 2008)

# F. <u>Minimum Lot Size</u> (Adopted March 10, 1992)

In areas not served by public water and sewer and where there are wetlands and/or steep slopes, the area of contiguous non-group 5, poorly drained soils, or non-group 6 soils, floodplain or very poorly drained soils, shall meet the following requirements:

- 1. Single-family homes with four bedrooms or less shall have 68,000 square feet with a slope less than 8%, 76,000 square feet with a slope 8 15%, or 86,000 square feet with a slope more than 15% and less than 25%
- 2. Single family homes with more than four bedrooms shall have 15% more area for each additional bedroom over and above that required for four-bedroom, single-family homes.
- 3. Duplex dwellings with a total of not more than five bedrooms shall have 95,000 square feet with a slope less than 8%, 100,000 square feet with a slope 8 15% or 120,000 square feet with a slope more than 15% and less than 25%.
- 4. Duplex dwellings with more than five (5) bedrooms shall have 15% more area for each additional bedroom over and above that required for a five-bedroom, duplex dwelling. (Adopted March 13, 2007)

Note: A variance may be granted based on the results of a High Intensity Soil Survey and the Model Subdivision Regulations for Soil Based Lot Size, Rockingham County Conservation District, June 1991.

# G. Special Use Permit (Adopted March 10, 2005, Amended March 9, 2010)

The following uses are permitted within the Wetlands District only after obtaining a Special Use Permit from the Planning Board. All such uses must comply with other applicable ordinances and regulations of the Town of Antrim as well as state and federal regulations. In granting the Special Use Permit, the Planning Board may impose conditions to the extent the Board concludes such conditions are necessary to minimize any adverse affect of the proposed use on adjoining properties, and preserve the intent of this Ordinance. The Planning Board shall act upon the application in accordance with the procedural requirements of the Site Plan Review Regulations and RSA 676:4. This ordinance is an innovative land use control subject to the exclusive jurisdiction of the Planning Board.

- 1. Streets, roads and other access ways, utility right-of-way easements, including power lines and pipelines, if so located and constructed to minimize any detrimental impact of such uses upon the wetland.
- 2. Water impoundments.

3. The undertaking of a use not otherwise permitted in wetlands (that is not already listed in Section D of this Article), if it can be shown that it meets the purposes and intentions listed in Section A of this Article.

In granting the Special Use Permit, the Planning Board shall consider the following:

- 1. The Special Use Permit shall be conditioned upon the granting of a permit to cross the wetland issued by the New Hampshire Department of Environmental Services Wetlands Bureau.
- 2. Reports submitted by the Conservation Commission and the Water and Sewer Department if located in the Water and Sewer District prior to the public hearing or thirty (30) days having elapsed following referral to said commission and department without receipt of report.
- 3. All possibilities for the avoidance of the wetlands have been exhausted short of denying the creation of a legal building lot which meets all zoning requirements for the district.
- 4. The disturbance of the 25-foot buffer zone will not adversely affect the property involved or any abutting properties by creating a drainage problem.
- 5. Where water and other effluents leave a man-made drainage system, adequate measures, including but not limited to buffer zones and natural treatment swales, shall be provided to protect the wetland from pollution, erosion, or siltation.
- 6. Adequate erosion control, including but not limited to haybales, silt fences, and temporary rip-rap, shall be maintained before, during, and after construction (until site stabilization) to protect undisturbed wetland areas from intrusion and siltation.

Updated 4/05/10

# ARTICLE XI-A SHORELAND PROTECTION DISTRICT (Adopted March 11, 2003)

### **AUTHORITY**

Pursuant to the authority granted by RSA 674:16 this ordinance is adopted by the town of Antrim in order to protect the public health, safety, and general welfare.

### 2. PURPOSE

This ordinance establishes standards for the subdivision, use and development of shorelands adjacent to public waters, as defined herein, for the purpose of minimizing degradation of shorelands and assuring retention of the benefits provided by such shorelands. These benefits include: maintenance of safe and healthy conditions; prevention and/or control of water pollution; protection of important fish, bird and wildlife habitat; reduction or elimination of flooding and accelerated erosion; protection of wetlands and their important natural functions; maintenance of water quantity and related stream flows during low flow periods; protection of shoreland cover as a means of maintaining water quality; and the conservation and protection of natural beauty and the scenic qualities which are critical attributes of the State.

### 3. DEFINITIONS

- I. "Abutter" means any person whose property is located in New Hampshire and adjoins or is directly across the street or stream from the land under consideration by the local land use board. For purposes of receiving testimony only, and not for purposes of notification, the term "abutter" shall include any person who is able to demonstrate that his land will be directly affected by the proposal under consideration.
- II. "Accessory structure" means a structure detached from the primary building on the same lot which is customarily incidental and subordinate to the primary building or use, such as a pump house, gazebo or woodshed.
- III. "Basal area" means the cross sectional area of a tree measured at a height of 4-1/2 feet above the ground, usually expressed in square feet per acre for a stand of trees.
- IV. "Boat slip" means a volume of water, 20 feet long, 6 feet wide and 2 feet deep, as measured at normal high water, and located adjacent to a structure to which a watercraft may be secured.
- V. "Commissioner" means the commissioner of the department of environmental services or designee.
- VI. "Department" means the department of environmental services (DES).
- VII. "Disturbed area," means an area in which natural vegetation is removed, exposing the underlying soil.

VIII. "Ground cover" means any herbaceous plant which normally grows to a mature height of 4 feet or less.

IX. "Lot of record," means a single parcel of land in common ownership throughout as shown on or described in an instrument with courses, distances, metes and bounds, or other entries, from which dimensions might be ascertained, which instrument is recorded in the registry of deeds.

X. "Marina" means a commercial waterfront facility whose principal use is the provision of publicly available services such as the securing, launching, storing, fueling, servicing, repairing and sales of watercraft, watercraft equipment and accessories.

XI. "Municipality" means a city, town, and village district if specifically authorized to zone by the legislature, or county in respect to unincorporated towns or unorganized places or any combination thereof pursuant to RSA 53-A.

XII. "Natural woodland buffer" means a forested area consisting of various species of trees, saplings, shrubs, and ground covers in any combination and at any stage of growth.

XIII. "Ordinary high water mark" means the line on the shore, running parallel to the main stem of the river, established by the fluctuations of water and indicated by physical characteristics such as a clear, natural line impressed on the immediate bank, shelving, changes in the character of soil, destruction of terrestrial vegetation, the presence of litter and debris, or other appropriate means that consider the characteristics of the surrounding areas. Where the ordinary high water mark is not easily discernible, the ordinary high water mark may be determined by DES.

XIV. "Person" means a corporation, company, association, society, firm, partnership or joint stock company, as well as an individual, a state, and any political subdivision of a state or any agency or instrumentality thereof.

XV. "Primary building line" means a setback from the reference line.

XVI. "Primary structure" means a structure other than one which is used for purposes wholly incidental or accessory to the use of another structure on the same premises.

XVII. "Protected shoreland" means for natural fresh water bodies without artificial impoundments, for artificially impounded fresh water bodies and for coastal waters and rivers, all land located within 250 feet of the reference line of public waters.

XVIII. "Public waters" shall include:

- (a) All fresh water bodies listed in the official list of public waters published by the department pursuant to RSA 271:20, II, whether they are great ponds or artificial impoundments.
- (b) Coastal waters, being all waters subject to the ebb and flow of the tide, including the Great Bay Estuary and the associated tidal rivers.

(c) Rivers, meaning all year round flowing waters of fourth order or higher, as shown on the current version of the US Geological Survey 7«' topographic maps.

### XIX. "Reference line" means:

- a. For natural fresh water bodies without artificial impoundments, the natural mean high water level as determined by the Water Division of the Department.
- b. For artificially impounded fresh water bodies with established flowage rights, the limit of the flowage rights, and for water bodies without flowage rights, the waterline at full pond as determined by the elevation of the spillway crest.
- c. For coastal waters, the highest observable tide line, which means a line defining the furthest landward limit of tidal flow, not including storm events, which can be recognized by indicators such as the presence if a strand line of flotsam and debris, the landward margin of salt tolerant vegetation, or a physical barrier that blocks further flow of the tide.
- d. For rivers, the ordinary high water mark.
- XX. "Removal or removed" means cut, sawed, pruned, girdled, felled, pushed over, buried, burned, killed, or otherwise destructively altered.
- XXI. "Residential unit" means a structure, or portion thereof, providing complete and independent living facilities, including permanent facilities for living, sleeping, eating, cooking, and sanitation which are used in common by one or more persons.
- XXII. "Sapling" means any woody plant which normally grows to a mature height greater than 20 feet and has a diameter less than 6 inches at a point 4 « feet above the ground.
- XXIII. "Shoreline Frontage" means the average of the actual natural navigable shoreline footage and a straight line drawn between property lines, both of which are measured at the reference line.
- XIV. "Shrub" means any multi-stemmed woody plant which normally grows to a mature height of less than 20 feet.
- XXV. "Structure" means anything built for the support, shelter or enclosure of persons, animals, goods, or property of any kind, as well as anything constructed or erected with a fixed location on or in the ground, exclusive of fences.
- XXVI. "Subdivision" means subdivision as defined in RSA 672:14.
- XXVII. "Tree" means any woody plant which normally grows to a mature height greater than 20 feet and which has a diameter of 6 inches or more at a point 4 « feet above the ground.
- XXVIII. "Urbanization" means the concentrated development found in the sections of towns or cities where there has been a historic pattern of intensive building for commercial or industrial use, or mixed residential, commercial, and industrial use.

XXIX. "Water Dependent Structure" means a dock, wharf, pier, breakwater, or other similar structure or any part thereof, built over, on or in the waters of the State.

### 4. SHORELAND PROTECTION DISTRICT

The Shoreland Protection District is an overlay which is superimposed over the conventional existing zoning and includes within its boundary the protected shorelands adjacent to all public waters within the municipality.

### 5. PROHIBITED USES

- a. Establishment or expansion of:
  - (1) Salt storage yards
  - (2) Automobile junk yards
  - (3) Solid or hazardous waste facilities
- b No fertilizer, except limestone shall be used within 25 feet of the reference line of any property. Twenty-five feet beyond the reference line, low phosphate, slow release nitrogen fertilizer or limestone may be used on lawns or areas with grass.
- c. Bulk storage of chemicals.
- d. Bulk storage of petroleum products or hazardous materials.
- e. Sand and gravel excavations as defined in RSA 155-E.
- f. Processing of excavated materials
- g. Dumping or disposal of snow and ice collected from roadways or parking areas outside the district.

### 6. RESTRICTED USES

- a. A water dependent structure, meaning one which is a dock, wharf, pier, breakwater or other similar structure, or any part thereof, built over, on or in the waters of the state, shall be constructed only as approved by the department through the division of water, pursuant to RSA 482-A.
- b. Public water supply facilities, including water supply intakes, pipes, water treatment facilities, pump stations and disinfectant stations as permitted by the Commissioner of DES.
- c. Public water and sewage treatment facilities as permitted by the Commissioner of the DES
- d. Hydroelectric facilities, including, but not limited to dams, dikes, penstocks, and powerhouses, shall be recognized as water dependent, permitted by the Commissioner of the DES, as necessary.
- e. Public utility lines and associated structures and facilities as permitted by the Commissioner of DES.

- f. An existing solid waste facility which is located within 250 feet of the reference line of public waters under this chapter may continue to operate under an existing permit, provided it does not cause degradation to an area in excess of that area under DES permit.
- g. No solid waste facility shall place solid waste within 250 feet of the reference line of public waters under this chapter except as expressly permitted under RSA 483-B:9, IV-c. However, any solid waste facility may be allowed, subject to permitting conditions under RSA 149-M:10, to erect accessory structures and conduct other activities consistent with the operation of the facility within 250 feet of the reference line of public waters under this chapter, such as filling, grading and installing monitoring wells and other drainage structures as is consistent with its solid waste permit as issued by the department of environmental services. Under no circumstances shall the toe of any slope encroach within 150 feet of the reference line

### 7. NATURAL WOODLAND BUFFER

- a. Where existing, a natural woodland buffer shall be maintained within 150 feet of the reference line. The purpose of this buffer shall be to protect the quality of public waters by minimizing erosion, preventing siltation and turbidity, stabilizing soils, preventing excess nutrients and chemical pollution, maintaining natural water temperatures, maintaining a healthy tree canopy and understory, preserving fish, bird and wildlife habitat, and respecting the overall natural condition of the protected shoreland.
- b. Within the natural woodland buffer of the protected shoreland under conditions defined in RSA 483-B:9, V the following prohibitions and limitations shall apply:
  - (1) Not more than a maximum of 50 percent of the basal area of trees, and a maximum of 50 percent of the total number of saplings shall be removed for any purpose in a 20-year period. A healthy, well-distributed stand of trees, saplings, shrubs and ground covers and their living, undamaged root systems shall be left in place. Replacement planting with native or naturalized species may be permitted to maintain the 50 percent level. Trees, saplings, shrubs and ground covers which are removed to clear an opening for building construction, accessory structures, septic systems, roadways, pathways, and parking areas shall be excluded when computing the percentage limitations under section 7.b.(1).
  - (2) Dead, diseased, unsafe or fallen trees, saplings, shrubs, or ground cover may be removed. Their removal shall not be used in computing the percentage limitations under section 7.b.(1).
  - (3) Stumps and their root systems which are located within 50 feet of the reference line shall be left intact in the ground, unless removal is specifically approved by the department through the division of water, pursuant to RSA 482-A.
  - (4) Dead and living trees that provide dens and nesting places for wildlife are encouraged to be preserved.

(5) Planting efforts that are beneficial to wildlife are encouraged to be undertaken.

### 8. SUBSURFACE WASTEWATER DISPOSAL SYSTEMS

- a. All new lots, including those in excess of five acres, created within the protected shoreland are subject to subdivision approval by the DES division of water subsurface bureau under RSA 485-A29 and Env-Ws 1000.
- b. All subsurface waste disposal systems must be designed and installed in accordance with the DES, Division of Water, their publication entitled Subdivision and Individual Sewage Disposal System Design Rules Env-Ws 1000.
- c. The following conditions, based on the characteristics of the receiving soils as they relate to U.S. Department of Agriculture, Natural Resources Conservation Service drainage classes shall dictate the setback requirements for all new leaching portions of new subsurface wastewater disposal systems adjacent to ponds, lakes, estuaries and the open ocean, as follows:
  - (1) Where the receiving soil downgradient of the leaching portions of a subsurface wastewater disposal system is a porous sand and gravel material with a percolation rate equal to or faster than 2 minutes per inch, the setback shall be at least 125 feet from the reference line;
  - (2) For soils with restrictive layers within 18 inches of the natural soil surface, the setback shall be at least 100 feet from the reference line; and
  - (3) For all other soil conditions the setback shall be no less than 75 feet.
- d. Adjacent to rivers the setback shall be no less than 100 feet, and may be greater if approved by the commissioner.
- e. The placement of all septic tanks and leaching portions of subsurface wastewater treatment systems for replacement systems shall comply with the requirements of subparagraph 8.c to the maximum extent feasible.

### 9. EROSION AND SILTATION CONTROL

- a. All new structures within the protected shoreland shall be designed and constructed in accordance with rules adopted by the DES pursuant to RSA 541-A, relative to terrain alteration under RSA 485-A:17, for controlling erosion and siltation of public waters, during and after construction and shall, at a minimum reflect the recommendations of the publication entitled Stormwater Management and Erosion and Sediment Control Handbook for Urban and Developing Areas in New Hampshire prepared for the DES by the Rockingham County Conservation District, in cooperation with the USDA Natural Resources Conservation Service, August, 1992.
- b. New structures within the protected shoreland shall be designed and constructed to prevent the release of surface runoff across exposed mineral soils.
- c. A permit pursuant to RSA 485-A:17, I shall be required for improved, developed or subdivided land within the protected shoreland whenever there is a contiguous disturbed area exceeding 50,000 square feet.

### 10. MINIMUM LOT REQUIREMENTS

- a. The minimum size for new lots in areas dependent upon on-site subsurface wastewater treatment systems shall be determined by soil type lot size determinations, as established by the water supply and pollution control division in accordance with Env-Ws 1,000, but in no event less than the minimum lot size prescribed in the underlying zoning district.
- b. For projects in areas dependent upon on-site subsurface wastewater treatment systems, the total number of residential units in the protected shoreland shall not exceed one unit per 200 feet of shoreland frontage. All new lots within the Overlay District which abut a waterbody shall contain a minimum shoreland frontage of 200 feet.
- c. Setback. No primary structure shall be located within 100' of the reference line.
- d. Accessory structures such as storage sheds and gazebos but excluding automobile garages may be located within the 100' setback as a special exception provided:
  - (1) The location and construction of the structure is consistent with the intent of the ordinance to maintain a vegetated buffer.
  - (2) The structure is required as a shelter for humans, equipment, or firewood.
  - (3) The structure is usually customary and incidental to a legally authorized use located within the shoreland district.
- e. Building Heights. No structure within the Shoreland District shall exceed 2 1/2 stories or 35' in height as measured from average ground level around the structure to the highest point on the roof excluding chimneys.
- f. Building Placement. Buildings should be sited to minimize impact on habitat and the watershed.
- g. Parcel Coverage by impervious materials shall not exceed 20%.

### 11. WATER DEPENDENT USES AND STRUCTURES.

The following uses and structures are permitted within the shoreland protection district provided they comply with all applicable local, state and federal regulations.

- a. Marinas developed in accordance with the following:
  - (1) Minimum shoreland frontage shall be 300' with an additional 25' of shore frontage for each slip.
  - (2) Off street parking shall be provided at a rate of 500 square feet per boat slip.
  - (3) Submission of an environmental impact study which indicates mitigation measures to minimize potential negative impact on the public waters including but not limited to:

- (a). Measures to be taken to prevent leakage or spills of fuels, lubricants, waste products or other potential pollutants into the public waters.
- (b) Assurances that impact on wetlands and related sensitive areas and habitats will be avoided.
- (4) Submission of a site plan for review by the planning board which includes location of parking, rest rooms, buildings and related support facilities with assurances that these facilities are permanently available to the project.
- (5) Receipt of a permit from the DES.
- b. Water dependent structures including, but not limited to, decks, wharves, swimming floats and boat ramps.
- c. Other water dependent uses and structures approved as special exceptions by the Zoning Board of Adjustment in accordance with the following:
  - (1) The use is in keeping with the purpose and intent of these regulations;
  - (2) The least impacting route and methodology for the use have been selected and represent the best practicable alternative.
  - (3) Canopies and seasonal covers extend only over the boat slips and shall be removed during the non boating season.

### 12. CLUSTER OR OPEN SPACE DEVELOPMENTS

The grouping of residential units on a parcel within the Shoreland district is permitted and encouraged to the extent that valuable shoreland resources and open spaces are retained. Such developments should meet the requirements of Article XIV, Supplemental Regulations, Paragraph O.

A minimum of 60% of the total parcel shall remain as common open space for the use and enjoyment of the residents and/or the general public. It shall be permanently restricted for open space, agriculture, parks, public easements, recreation or conservation uses by means of an instrument satisfactory to the Planning Board and/or Town Counsel; and said document shall be recorded in the Hillsborough County Registry of Deeds.

### 13. NON-CONFORMING LOTS OF RECORD

Existing, individual, undeveloped, non-conforming lots of record within the Shoreland Protection District may be used for any permitted use or use permitted by special exception for related facilities, including, but not limited to, decks, piers, boat houses, boat loading ramps, walkways and other water dependent structures in accordance with the following:

- a. All leach fields shall meet the setback requirements of Section 8.
- b. In the event that the leach field cannot physically be located on the lot in or a permanent easement to such land for this purpose in so far as practicable.
- c. Should additional undeveloped land not be available, allowable sewage loading shall be reduced by decreasing the number of bedrooms, requiring low-flow fixtures and

limiting the maximum sewage loading to 300 gallons per day, in accordance with Env-Ws 1008.01.

### 14. NON-CONFORMING STRUCTURES

No existing non-conforming use or structure shall be reconstructed, extended or enlarged except as follows:

- a. Existing non-conforming structures which do not comply with the dimensional requirements of this ordinance may remain in use. No change in such a structure is permitted which would result in increasing the non-conformity with these requirements in any way.
- b. An expansion that increases the sewerage load to an on-site wastewater treatment system, for example, additional bedrooms, shall require approval by the department. Between the primary building and the reference line, no alteration shall extend the structure closer to the public water.

### 15. NON-CONFORMING USES

Existing uses which are non-conforming under this ordinance may continue until the use ceases to be active or is discontinued for a period of one year. An existing non-conforming use may not be changed to another non-conforming use; existing non-conforming uses shall be required to meet the shoreland natural buffer, drainage and related water quality protection requirements of this ordinance to the maximum extent feasible.

### 16. COMMONLY USED WATER FRONT PARCELS OR LOTS

Shorefront lots/parcels, which are intended for use for common access by the non-shoreland property owners within the development or subdivision which owns or has control over the common land, shall:

- a. Contain a minimum of one acre and an additional one tenth of an acre for each user in excess of ten users.
- b. Have a minimum shoreland frontage of 200 feet for the first ten users and an additional 20 feet for each additional user.
- c. Have no structures other than toilet facilities, picnic shelters and/or recreational facilities. Necessary leach fields shall be located at least 125' from the reference line.
- d. Half the shoreland frontage shall be designated for swimming and shall be separate from boating areas. Swimming areas shall be separated from boating areas by ropes and appropriate marks, subject to the approval of the Safety Services Division of the NH Department of Safety.
- e. Off street parking shall be provided on the basis of 300 square feet for each residential unit 1/4-mile or more from the common area which has use of the area.
- f. Toilet facilities shall be provided on the basis of one facility each for men and women for each 25 residential units.

g. Impervious cover for roof area, parking lots, access roads, sidewalks and any other similar cover over or on the parcel or lot shall not exceed 10% of the area of the parcel or lot.

### 17. LAND CLEARING FOR AGRICULTURE PURPOSES

All agricultural activities and operations in the state as defined in RSA 21:34-a and as governed by RSA 430, including the use of animal manure, lime, wood ash, irrigation and the clearing of land for agricultural utilization, and other agricultural technologies, shall be exempt from the provisions of this ordinance, provided such activities and operations are in conformance with the most recent best management practices determined by the United States Department of Agriculture Natural Resources Conservation Service, the United States Department of Agriculture Cooperative Extension Service and the Department of Agriculture. Persons carrying out such agricultural activities and operations in the protected shoreland shall work directly with the local representatives of the above agencies for their particular property.

# 18. RELATIONSHIP BETWEEN STATE AND LOCAL REQUIREMENTS

Where both the State and the municipality have existing requirements the more stringent shall govern.

### 19. SAVING CLAUSE

Where any provision of this ordinance is found to be unenforceable it shall be considered savable and shall not be construed to invalidate the remainder of the ordinance.

### 20. EFFECTIVE DATE

This ordinance shall be effective upon adoption by the municipal governing body.

Updated 12/2/03

# ARTICLE XI-B AQUIFER AND WELLHEAD PROTECTION DISTRICT (Adopted March 11, 2008)

### 1. AUTHORITY

The Town of Antrim hereby adopts this ordinance pursuant to the authority granted under RSA 674:16, in particular RSA 674:16, II relative to innovative land use controls, in order to protect the public health, safety, and general welfare.

#### 2. PURPOSE

The purpose of this ordinance is, in the interest of public health, safety, and general welfare, to preserve, maintain, and protect from contamination existing and potential groundwater supply areas, drinking water sources, and surface waters that are fed by groundwater. The purpose is to be accomplished by regulating land uses which could contribute pollutants to designated wells and/or aquifers identified as being needed for present and/or future public water supply.

#### 3. DEFINITIONS

- A. "Aquifer" means a geologic formation composed of rock, sand, or gravel that contains significant amounts of potentially recoverable water.
- B. "Petroleum bulk plant or terminal" means that portion of the property where petroleum products are received by tank vessel, pipeline, tank car, or tank vehicle and are stored or blended in bulk for the purpose of distributing such liquids by tank vessel, pipeline tank car, tank vehicle, portable tank, or container.
- C. "Department" means the New Hampshire department of environmental services.
- D. "Floor drain" means an opening in a floor that is not specifically included in an authorized discharge under one or more of the following regulatory mechanisms:
  - (1) A NH groundwater discharge permit;
  - (2) A registration required by Env-Ws 1500 or successor rules in subtitle Env-Wg;
  - (3) A national pollutant discharge elimination system permit; or
  - (4) A local authorization to discharge to the local wastewater treatment facility.
- E. "Groundwater" means subsurface water that occurs beneath the water table in soils and geologic formations.
- F. "Gasoline station," means that portion of a property where petroleum products are received by tank vessel, pipeline, tank car, or tank vehicle and distributed for the purposes of retail sale of gasoline.

- G. "Impervious" means not readily permitting the infiltration of water.
- H. "Impervious surface" means a surface through which regulated contaminants cannot pass when spilled. The term includes concrete and asphalt unless unsealed cracks or holes are present, but does not include earthen, wooden, or gravel surfaces or other surfaces that could react with or dissolve when in contact with the substances stored on them.
- I. "Junkyard" means an establishment or place of business which is maintained, operated, or used for storing, keeping, buying, or selling junk, or for the maintenance or operation of an automotive recycling yard, and includes garbage dumps and sanitary landfills. The word does not include any motor vehicle dealers registered with the director of motor vehicles under RSA 261:104 and controlled under RSA 236:126.
- J. "Mini-Mart," See Gasoline Station.
- K. "Outdoor storage" means storage of materials where they are not protected from the elements by a roof, walls, and a floor with an impervious surface.
- L. "Owner" means the owner of the facility or site on which the potential contamination source is located.
- M. "Person" means "person" as defined in RSA 485-C:2, XI, namely "any individual, partnership, company, public or private corporation, political subdivision or agency of the state, department, agency or instrumentality of the United States, or any other legal entity."
- N. "Potential contamination source" means, as specified in RSA 485-C:7, I, human activities or operations upon the land surface that pose a foreseeable risk of introducing regulated substances into the environment in such quantities as to degrade the natural groundwater quality. Examples of potential contamination sources are listed in RSA 485-C:7, II.
- O. "Public water system" means a system for the provision to the public of piped water for human consumption, if such system has at least 15 service connections or regularly serves an average of at least 25 individuals daily at least 60 days out of the year.
- P. "Regulated container" means any device in which a regulated substance is stored, transported, treated, disposed of, or otherwise handled, with a capacity of greater than or equal to 5 gallons, other than a fuel tank attached to a motor vehicle for the sole purpose of supplying fuel to that motor vehicle for that vehicle's normal operation.
- Q. "Regulated substance" means any of the following, with the exclusion of ammonia, sodium hypochlorite, sodium hydroxide, acetic acid, sulfuric acid, potassium hydroxide, and potassium permanganate:
  - (1) Oil as defined in RSA 146-A:2, III;

- (2) Any substance that contains a regulated contaminant for which an ambient groundwater quality standard has been established pursuant to RSA 485-C:6; and
- (3) Any substance listed in 40 CFR 302, 7-1-05 edition.
- R. "Sanitary protective radius" means the area around a public water supply well which must be maintained in its natural state as required by Env-Ws 378 or 379 (for community water systems); Env-Ws 372.12 and Env-Ws 372.13 (for other public water systems).
- S. "Secondary containment" means a structure, such as a berm or dike with an impervious surface, that is adequate to hold any spills or leaks at 110% of the volume of the largest regulated container in the storage area.
- T. "Service Station," See Gasoline Station.
- U. "Sludge" means, as defined by RSA 485-A:2, XI-a, the solid or semisolid material produced by water and wastewater treatment processes, excluding domestic septage; provided, however, sludge which is disposed of at solid waste facilities permitted by the department shall be considered solid waste and regulated under RSA 149-M. For the purposes of this ordinance, 'sludge' includes industrial sludge, sludge mixed with another sludge or material, and sludge derived from human waste.
- V. "Storage area" means a place where a regulated container is kept for a period of 10 or more consecutive days.
- W. "Snow dump" means, for the purposes of this ordinance, a location where snow, which is cleared from roadways and/or motor vehicle parking areas, is placed for disposal.
- X. "Stratified-drift aquifer" means a geologic formation of predominantly well-sorted sediment deposited by or in bodies of glacial meltwater, including gravel, sand, silt, or clay, which contains sufficient saturated permeable material to yield significant quantities of water to wells.
- Y. "Surface water" means streams, lakes, ponds and tidal waters, including marshes, water-courses and other bodies of water, natural or artificial.
- Z. "Wellhead protection area" means the surface and subsurface area surrounding a water well or wellfield supplying a community and/ or non-community public water system, through which contaminants are reasonably likely to move toward and reach such water well or wellfield.

# 4. AQUIFER AND WELLHEAD PROTECTION DISTRICT

- A. The Aquifer and Wellhead Protection District is an overlay district which is superimposed over the existing underlying zoning and includes within its boundaries:
  - (1) All Wellhead Protection Areas approved by the N.H. Department of Environmental Services (NH DES) for active public water supply wells in Antrim, as defined under

Section 3, part (I) of this ordinance. The district is shown on the map entitled, Town of Antrim - Aquifer and Wellhead Protection District, dated January 30, 2007.

- (2) All Stratified Drift Aquifer(s) in the Town of Antrim, as delineated by the 1995 U.S.G.S. Water-Resources Investigations Report 92-4154, titled, "Geohydrology and Water Quality of Stratified-Drift Aquifers in the Contoocook River Basin, South-Central New Hampshire," and shown on the map entitled, Town of Antrim Aquifer and Wellhead Protection District, dated January 30, 2007.
- B. The Planning Board may revise or amend the aquifer and wellhead protection district boundary upon the availability of new information, new studies, or subsequent updates.

### 5. APPLICABILITY

This Ordinance applies to all uses in the Aquifer and Wellhead Protection District, except for those uses exempt under Section 12 (Exemptions) of this Ordinance.

### 6. PERFORMANCE STANDARDS

The following Performance Standards apply to all uses in the Aquifer and Wellhead Protection District unless exempt under Section 12:

- A. For any use that will render impervious more than 15% or more than 2,500 square feet of any lot, whichever is greater, a stormwater management plan shall be prepared which the planning board determines is consistent with <u>Stormwater Management and Erosion and Sediment Control Handbook for Urban and Developing Areas in New Hampshire</u>, Rockingham County Conservation District, August 1992 and <u>Best Management Practices</u> for Urban Stormwater Runoff, NH Department of Environmental Services, January 1996.
- B. Conditional uses, as defined under Section 10 shall develop stormwater management and pollution prevention plans and include information consistent with <u>Stormwater Management For Industrial Activities: Developing Pollution Prevention Plans and Best Management Practices.</u> (US EPA, 1992). The plan shall demonstrate that the use will:
  - 1) Minimize, through a source control plan that identifies pollution prevention measures, the release of regulated substances into stormwater;
  - 2) Demonstrate that recharge to groundwater will not result in violation of Ambient Groundwater Quality Standards (Env-Ws 410.05) at the property boundary;
  - 3) Stipulate that expansion or redevelopment activities shall require an amended stormwater plan and may not infiltrate stormwater through areas containing contaminated soils without completing a Phase I Assessment in conformance with ASTM E 1527-05, also referred to as All Appropriate Inquiry (AAI).

- C. Animal manures, fertilizers, and compost must be stored in accordance with Manual of Best Management Practices for Agriculture in New Hampshire, NH Department of Agriculture, Markets, and Food, August 2005, and any subsequent revisions;
- D. All regulated substances stored in regulated containers with a capacity of 5 gallons or more must be stored in product-tight containers on an impervious surface designed and maintained to prevent flow to exposed soils, floor drains, and outside drains;
- E. Facilities where regulated substances are stored must be secured against unauthorized entry by means of a door and/or gate that is locked when authorized personnel are not present and must be inspected weekly by the facility owner;
- F. Outdoor storage areas for regulated substances, associated material or waste must be protected from exposure to precipitation and must be located at least 50 feet from surface water or storm drains, at least 75 feet from private wells, and outside the sanitary protective radius of wells used by public water systems;
- G. Secondary containment must be provided for outdoor storage of regulated substances if an aggregate of 275 gallons or more of regulated substances are stored outdoors on any particular property;
- H. Containers in which regulated substances are stored must be clearly and visibly labeled and must be kept closed and sealed when material is not being transferred from one container to another;
- I. Prior to any land disturbing activities, all inactive wells on the property, not in use or properly maintained at the time the plan is submitted, shall be considered abandoned and must be sealed in accordance with We 604 of the New Hampshire Water Well Board Rules.

# 7. SPILL PREVENTION, CONTROL, AND COUNTERMEASURE (SPCC) PLAN

Conditional uses, as described under Section 10, part (A), using regulated substances shall submit a spill control and countermeasure (SPCC) plan to the Planning Board who shall determine whether the plan will prevent, contain, and minimize releases from ordinary or catastrophic events such as spills, floods or fires that may cause large releases of regulated substances. The Planning Board reserves the right to refer the SPCC to a consultant or consultants for review and comment and the applicant shall bear all costs of such consultants. Prior to referral, the applicant shall post a performance guarantee assuring payment of such services. The SPCC shall include:

A. A description of the physical layout and a facility diagram, including all surrounding surface waters and wellhead protection areas.

- B. Contact list and phone numbers for the facility response coordinator, cleanup contractors, and all appropriate federal, state, and local agencies who must be contacted in case of a release to the environment.
- C. A list of all regulated substances in use and locations of use and storage;
- D. A prediction of the direction, rate of flow, and total quantity of regulated substance that could be released where experience indicates a potential for equipment failure.
- E. A description of containment and/or diversionary structures or equipment to prevent regulated substances from infiltrating into the ground.

### 8. PERMITTED USES

All uses permitted by right or allowed by special exception in the underlying district are permitted in the Aquifer and Wellhead Protection District unless they are Prohibited Uses or Conditional Uses. All uses must comply with the Performance Standards unless specifically exempt under Section 12.

### 9. PROHIBITED USES

The following uses are prohibited in the Aquifer and Wellhead Protection District.

- A. The development or operation of a hazardous waste disposal facility as defined under RSA 147-A;
- B. Facilities that generate, treat, store, or dispose of hazardous waste subject to Env-Wm 500-900 except for;
  - 1. Household hazardous waste centers and events regulated under Env-Wm 401.03(b)(1) and Env-Wm 501.01(b); and
  - 2. Water remediation treatment works approved by NH DES for the treatment of contaminated ground or surface waters;
- C. The storage of regulated substances in greater than household quantities (i.e. 5-gallons), unless in a free-standing container within a building or above ground with secondary containment adequate to contain 110% of the container's total storage capacity;
- D. The development or operation of a solid waste landfill;
- E. The outdoor storage of road salt or other deicing chemicals in bulk;
- F. The development or operation of a junkyard;
- G. The development or operation of a snow dump;

- H. The development or operation of a wastewater or septage lagoon or sludge monofills;
- I. The development or operation of a petroleum bulk plant or terminal;
- J. The development or operation of gasoline stations.
- K. The storage of liquid petroleum products, except the following:
  - 1. Normal household use, outdoor maintenance, and heating of a structure;
  - 2. Waste oil retention facilities required by statute, rule, or regulation;
  - 3. Emergency generators required by statute, rule, or regulation;
  - 4. Treatment works approved by NH DES for treatment of ground or surface waters;

provided that such storage, listed in items (1.) through (4.) above, is in free-standing containers within buildings or above ground with secondary containment adequate to contain a spill 110% the size of the containers total storage capacity;

- L. The storage of animal manure unless covered or contained in accordance with the specifications of the United States Natural Resources Conservation Service;
- M. The storage of commercial fertilizers, unless such storage is within a structure designed to prevent the generation and escape of contaminated runoff or leachate.
- N. Non-sanitary treatment works which discharge to the ground and that are subject to Env-Ws 1500, except the following:
  - 1. the replacement or repair of an existing treatment works that will not result in a design capacity greater than the design capacity of the existing treatment works;
  - 2. treatment works approved by NH DES designed for the treatment of contaminated groundwater;

#### 10. CONDITIONAL USES

The Planning Board may grant a Conditional Use Permit for a use which is otherwise permitted within the underlying district, if the permitted use is involved in one or more of the following:

A. Storage, handling, and use of regulated substances in quantities exceeding 100 gallons or 800 pounds dry weight at any one time, provided that an adequate spill prevention, control and countermeasure (SPCC) plan, in accordance with Section 7, is approved by the Planning Board;

B. Any use that will render impervious more than 15% or 2,500 square feet of any lot, whichever is greater.

In granting such approval the Planning Board must first determine that the proposed use is not a prohibited use and will be in compliance with the Performance Standards and Section 6 as well as all applicable local, state and federal requirements. The Planning Board may, at its discretion, require a performance guarantee in an amount and with surety conditions satisfactory to the Board, to be posted to ensure completion of construction of any facilities required for compliance with the Performance Standards.

# 11. EXISTING NONCONFORMING USES

Existing nonconforming uses may continue without expanding or changing to another nonconforming use, but must be in compliance with all applicable state and federal requirements, including Env-Wq 401, Best Management Practices for Groundwater Protection Rules.

### 12. EXEMPTIONS

The following uses are exempt from the specified provisions of this ordinance as long as they are in compliance with all applicable local, state, and federal requirements:

- A. Any private residence is exempt from all Performance Standards, except home based businesses;
- B. Any business or facility where regulated substances are not stored in containers with a capacity of 5 gallons or more is exempt from Section 6, Performance Standards, sections E through H;
- C. Storage of heating fuels for on-site use or fuels for emergency electric generation, provided that storage tanks are indoors on a concrete floor or have corrosion control, leak detection, and secondary containment in place, is exempt from Performance Standard E;
- D. Storage of motor fuel in tanks attached to vehicles and fitted with permanent fuel lines to enable the fuel to be used by that vehicle is exempt from Performance Standards E through H;
- E. Storage and use of office supplies is exempt from Performance Standards E through H;
- F. Temporary storage of construction materials on a site where they are to be used is exempt from Performance Standards E through H;
- G. The sale, transportation, and use of pesticides as defined in RSA 430:29 XXVI are exempt from all provisions of this ordinance;

- H. Household hazardous waste collection projects regulated under NH Code of Administrative Rules Env-Wm 401.03(b)(1) and 501.01(b) are exempt from Performance Standards E through H;
- I. Underground storage tank systems and aboveground storage tank systems that are in compliance with applicable state rules are exempt from inspections under Section 14 of this ordinance.

## 13. RELATIONSHIP BETWEEN STATE AND LOCAL REQUIRMENTS

Where both the State and the municipality have existing requirements the more stringent shall govern.

### 14. MAINTENANCE AND INSPECTION

- A. For uses requiring planning board approval for any reason, a narrative description of maintenance requirements for structures required to comply with Performance Standards shall be recorded, so as to run with the land on which such structures are located, at the Hillsborough County Registry of Deeds. The description so prepared shall comply with the requirements of RSA 478:4-a.
- B. Inspections may be required to verify compliance with Performance Standards. Such inspections shall be performed by the Zoning Officer, or another designated agent, at reasonable times with prior notice to the landowner.
- C. All properties within the Aquifer and Wellhead Protection District known to the Zoning Officer or another designated agent as using or storing regulated substances in containers with a capacity of 5 gallons or more, except for facilities where all regulated substances storage is exempt from this Ordinance under Section 12, shall be subject to inspections under this Section.
- D. The Board of Selectmen may require a fee for compliance inspections. The fee shall be paid by the property owner. A fee schedule shall be established by the Board of Selectmen as provided for in RSA 41-9:a.

## 15. ENFORCEMENT PROCEDURES AND PENALTIES

Any violation of the requirements of this ordinance shall be subject to the enforcement procedures and penalties detailed in RSA 676.

# 16. SAVING CLAUSE

If any provision of this ordinance is found to be unenforceable, such provision shall be considered separable and shall not be construed to invalidate the remainder of the ordinance.

#### 17. EFFECTIVE DATE

This ordinance shall be effective upon adoption by the municipal governing body.

Updated: 3/20/08

#### ARTICLE XII - FLOODPLAIN DEVELOPMENT DISTRICT (FDD)

(Adopted March 13, 1990, Amended March 8, 1994, Amended March 13, 2007, Amended June 29, 2009)

# A. <u>Purpose</u>

The Floodplain Development District is intended to protect all lands designated as special flood hazard areas by the Federal Emergency Management Agency in its "Flood Insurance Study for the County of Hillsborough, NH" dated September 25, 2009, together with the associated Flood Insurance Rate Maps dated September 25, 2009, which are declared to be part of this ordinance.

### B. Definition of Terms

- 1. "Area of Special Flood Hazard" is the land in the floodplain within the Town of Antrim subject to a one-percent or greater chance of flooding in any given year. The area is designated as Zone(s) A and AE on the Flood Insurance Rate Map (FIRM).
- 2. "Base Flood" means the flood level having a one-percent chance of being equaled or exceeded in any given year.
- 3. "Basement" means any area of a building having its floor subgrade on all sides.
- 4. "Development" means any man-made change to improved or unimproved real estate, including but not limited to buildings or other structures, mining, dredging, filling, grading, paving, excavation, drilling operations, or storage of equipment or materials.
- 5. "Flood" or "Flooding" means a general and temporary condition of partial or complete inundation of normally dry land areas from:
  - a. The overflow of inland or tidal waters.
  - b. The usual and rapid accumulation of runoff of surface waters from any source.
- 6. "Flood Elevation Study" means an examination, evaluation, and determination of flood hazards and, if appropriate, corresponding water surface elevations, or an examination and determination of mudslide or flood-related erosion hazards.
- 7. "Flood Insurance Rate Map" (FIRM) means an official map of a community on which FEMA has delineated both the special flood hazard areas and the risk premium zones applicable to the community.
- 8. "Flood Insurance Study" see "Flood Elevation Study".
- 9. "Floodplain" or "Flood-prone area" means any land area susceptible to being inundated by water from any source (see definition of "Flooding").

- 10. "Flood proofing" means any combination of structural and non-structural additions, changes, or adjustments to structures which reduce or eliminate flood damage to real estate or improved real property, water and sanitary facilities, structures and their contents.
- 11. "Floodway" see "Regulatory Floodway".
- 12. "Functionally dependent use" means a use which cannot perform its intended purpose unless it is located or carried out in close proximity to water. The term includes only docking and port facilities that are necessary for the loading/unloading of cargo or passengers, and ship building/repair facilities but does not include long-term storage or related manufacturing facilities.
- 13. "Highest Adjacent Grade" means the highest natural elevation of the ground surface prior to construction next to the proposed walls of a structure.
- 14. "Historic Structure" means any structure that is:
  - a. Listed individually in the National Register of Historic Places (a listing maintained by the Department of the Interior as meeting the requirements for individual listing on the National Register).
  - b. Certified or preliminarily determined by the Secretary of the Interior as contributing to the historical significance of a registered historic district or a district preliminarily determined by the Secretary to qualify as a registered historic district.
  - c. Individually listed on a state inventory of historic places in states with historic preservation programs which have been approved by the Secretary of the Interior.
  - d. Individually listed on a local inventory of historic places in communities with historic preservation programs that have been certified either:
    - (1) By an approved state program as determined by the Secretary of the Interior.
    - (2) Directly by the Secretary of the Interior in states without approved programs.
- 15. "Lowest Floor" means the lowest floor of the lowest enclosed area (including basement). An unfinished or flood-resistant enclosure, usable solely for parking of vehicles, building access or storage in an area other than a basement area is not considered a building's lowest floor; provided, that such an enclosure is not built so as to render the structure in violation of the applicable non-elevation design requirements of this ordinance.

- 16. "Manufactured Home" means a structure, transportable in one or more sections, which is built on a permanent chassis and is designed for use with or without a permanent foundation when connected to the required utilities. For floodplain management purposes the term "manufactured home" includes park trailers, travel trailers, and other similar vehicles placed on site for greater than 180 consecutive days. This includes manufactured homes located in a manufactured home park or subdivision.
- 17. "Manufactured Home Park or Subdivision" means a parcel (or contiguous parcels) of land divided into two or more manufactured home lots for rent or sale.
- 18. "Mean Sea Level" means the National Geodetic Datum (NGVD) of 1929 or other datum, to which base flood elevations shown on a FIRM are referenced.
- 19. "New Construction" means, for the purposes of determining insurance rates, structures for which the "start of construction" commenced on or after the effective date of an initial FIRM or after December 31, 1974, whichever is later, and includes any subsequent improvements to such structures. For floodplain management purposes, *new construction* means structures for which the *start of construction* commenced on or after the effective date of a floodplain management regulation adopted by a community and includes any subsequent improvements to such structures.
- 20. "100 year Flood" see "Base Flood".
- 21. "Regulatory Floodway" means the channel of a river or other watercourse and adjacent land areas that must be reserved in order to discharge the base flood without cumulatively increasing the water surface elevation more than a designated height.
- 22. "Recreational Vehicle" means a vehicle which is:
  - a. built on a single chassis;
  - b. 400 square feet or less measured at the largest horizontal projection;
  - c. designed to be self propelled or permanently towable by a light duty truck; and
  - d. designed primarily not for use as a permanent dwelling but as temporary living quarters for recreational, camping, travel or seasonal use.
- 23. "Special Flood Hazard Areas" see "Area of Special Flood Hazard".

- 24. "Structure" means, for floodplain management purposes, a walled and roofed building, including a gas or liquid storage tank, that is principally above ground, as well as a manufactured home.
- 25. "Start of Construction" includes substantial improvements, and means the date the building permit was issued, provided the actual start of construction, repair, reconstruction, placement, or other improvement was within 180 days of the permit date. The actual start means either the first placement of permanent construction of a structure on site, such as the pouring of slab or footings, the installation of piles, the construction of columns, or any work beyond the stage of excavation or the placement of a manufactured home on a foundation. Permanent construction does not include land preparation, such as clearing, grading and filling; nor does it include the installation of streets and/or walkways; nor does it include excavation for a basement, footings, piers or foundations or the erection of temporary forms; nor does it include the installation on the property of accessory buildings, such as garages or sheds not occupied as dwelling units or part of the main structure.
- 26. "Substantial Damage" means damage of any origin sustained by a structure whereby the cost of restoring the structure to its before damaged condition would equal or exceed 50 percent of the market value of the structure before the damage occurred.
- 27. "Substantial Improvement" means any combination of repairs, reconstruction, alteration, or improvements to a structure in which the cumulative cost equals or exceeds 50 percent of the market value of the structure. The market value of the structure should equal:
  - a. The appraised value prior to the start of the initial repair or improvement.
  - b. In the case of damage, the value of the structure prior to the damage occurring. For the purposes of this definition, "substantial improvement" is considered to occur when the first alteration of any wall, ceiling, floor, or other structural part of the building commences, whether or not that alteration affects the external dimensions of the structure. This term includes structures which have incurred substantial damage, regardless of actual repair work performed. The term does not, however, include any project for improvement of a structure required to comply with existing health, sanitary, or safety code specifications which are solely necessary to assure safe living conditions or any alteration of a "historic structure", provided the alteration will not preclude the structure's continued designation as a "historic structure".
- 28. "Violation" means the failure of a structure or other development to be fully compliant with the community's flood plain management regulations. A structure or other development without the elevation certificate, other certifications, or other evidence of compliance required in 44CFR § 60.3(b)(5), (c)(4), (c)(10),

- (d)(3), (e)(2), (e)(4), or (e)(5) is presumed to be in violation until such time as that documentation is provided.
- 29. "Water Surface Elevation" means the height, in relation to the National Geodetic Vertical Datum (NGVD) of 1929, (or other datum, where specified) of floods of various magnitudes and frequencies in the floodplains.

# C. Permit

All proposed development in any special flood hazard areas shall require a permit. The Building Inspector or designated town agent shall review all building permit applications for new construction or substantial improvements to determine whether the proposed building site is in a floodprone area further, all new construction of substantial improvements shall:

- 1. Be designed or modified and adequately anchored to prevent flotation, collapse, or lateral movement of the structure resulting from hydrodynamic and hydrostatic loads, including the effects of buoyancy.
- 2. Be constructed with materials resistant to flood damage.
- 3. Be constructed by methods and practices that minimize flood damage.
- 4. Be constructed with electrical, heating, ventilation, plumbing and air conditioning equipment, and other service facilities that are designed and/or located so as to prevent water from entering or accumulating within the components during conditions of flooding.

## D. Water and Sewer Systems

Where new or replacement water and sewer systems (including on-site systems) are proposed in floodprone areas the applicant shall provide the Building Inspector with assurance that these systems will be designed to minimize or eliminate infiltration of flood waters into the systems and discharges from the systems into flood waters, and on-site waste disposal systems will be located to avoid impairment to them or contamination from them during periods of flooding.

# E. Certification of Flood-Proofing

The Building Inspector shall maintain for public inspection, and furnish upon request, any certification of flood-proofing and the as-built elevation (in relation to mean sea level) of the lowest floor (including basement) of all new or substantially improved structures, and include whether or not such structures contain a basement. If the structure has been floodproofed, certification shall include the as-built elevation (in relation to mean sea level) to which the structure was floodproofed. This information must be furnished by the applicant.

# F. Permits from State and Federal Agencies

The Building Inspector shall review proposed developments to assure that all necessary permits have been received from those governmental agencies from which approval is required by federal or state law, including section 404 of the Federal Water Pollution Control Act Amendments of 1972, 33 U.S.C. 1334. It shall be the responsibility of the applicant to certify these assurances to the Building Inspector.

### G. Alteration or Relocation of a Watercourse

- 1. In riverine situations, prior to the alteration or relocation of a watercourse, the applicant for such authorization shall notify the Wetlands Board of the New Hampshire Environmental Services Department and submit copies of such notification to the Building Inspector. Further, the applicant shall be required to submit copies of said notification to adjacent communities as determined by the Building Inspector.
- 2. The applicant shall submit to the Building Inspector certification provided by a registered professional engineer assuring that the flood carrying capacity of an altered or relocated watercourse can and will be maintained.
- 3. Along watercourses with a designated Regulatory Floodway no encroachments, including fill, new construction, substantial improvements, and other development are allowed within the floodway unless it has been demonstrated through hydrologic and hydraulic analyses performed in accordance with standard engineering practices that the proposed encroachment would not result in any increase in flood levels within the community during the base flood discharge.
- 4. Along watercourses that have not had a Regulatory Floodway designated, no new construction, substantial improvements, or other development (including fill) shall be permitted within zone AE on the FIRM, unless it is demonstrated that the cumulative effect of the proposed development, when combined with all existing and anticipated development, will not increase the water surface elevation of the base flood more than one foot at any point within the community.
- 5. The Building Inspector shall obtain, review, and reasonably utilize any floodway data available from Federal, State, or other sources as criteria for requiring that all development located in Zone A meet the following floodway requirement:

"No encroachments, including fill, new construction, substantial improvements, and other development are allowed within the floodway that would result in any increase in flood levels within the community during the base flood discharge."

### H. Construction in Flood Hazard Areas

1. In special flood hazard areas, the Building Inspector shall determine the 100-year flood elevation in the following order of precedence according to the data available.

- a. In zone AE, refer to the elevation data provided in the community's Flood Insurance Study and accompanying FIRM.
- b. In zone A, the Building Inspector shall obtain, review, and reasonably utilize any 100-year flood elevation data available from federal and state agencies, and development proposals submitted to the community (i.e. subdivisions, site plans or other sources).
- 2. The Building Inspector's 100-year flood elevation determination will be used as criteria for requiring in zones A and AE that:
  - a. All new construction or substantial improvements of residential structures have the lowest floor (including basement) elevated to or above the 100-year flood elevation.
  - b. All new construction or substantial improvement of non-residential structures have the lowest floor (including basement) elevated to or above the 100-year flood level; or together with attendant utility and sanitary facilities shall:
    - (1) Be floodproofed so that below the 100 year flood elevation the structure is watertight with walls substantially impermeable to the passage of water.
    - (2) Have structural components capable of resisting hydrostatic and hydrodynamic loads and effects of buoyancy.
    - (3) Be certified by a registered professional engineer or architect that the design and methods of construction are in accordance with accepted standards of practice for meeting the provisions of this section.
  - c. Recreational vehicles placed on sites within zones A and AE shall either:
    - (1) be on the site for fewer than one hundred eighty (180) consecutive days,
    - (2) be fully licensed and ready for highway use,
    - (3) meet all standards of Section 60.3 (b) (1) of the National Flood Insurance Program Regulations and the elevation and anchoring requirements for "manufactured homes" in paragraph (c) (6) of Section 60.3.
  - d. All manufactured homes to be placed or substantially improved within special flood hazard areas shall be elevated on a permanent foundation such that the lowest floor of the manufactured home is at or above the base

flood level; and be securely anchored to resist flotation, collapse, or lateral movement. Methods of anchoring may include, but are not limited to, use of over-the-top or frame ties to ground anchors. This requirement is in addition to applicable state and local anchoring requirements for resisting wind forces.

- e. For all new construction and substantial improvements, fully enclosed areas below the lowest floor that are subject to flooding meet the following requirements.
  - (1) The enclosed area is unfinished or flood resistant, or used solely for the parking of vehicles, building access or storage.
  - (2) The area is not a basement.
  - (3) Shall be designed to automatically equalize hydrostatic flood forces on exterior walls by allowing for the entry and exit of floodwaters. Designs for meeting this requirement must either be certified by a registered professional engineer or architect or must meet or exceed the following minimum criteria: A minimum of two openings having a total net area of not less than one square inch for every square foot of enclosed area subject to flooding shall be provided. The bottom of all openings shall be no higher than one foot above grade. Openings may be equipped with screens, louvers, or other coverings or devices provided that they permit the automatic entry and exit of floodwaters.

# I. Variances and Appeals

- 1. Any order, requirement, decision or determination of the building inspector made under this ordinance may be appealed to the Zoning Board of Adjustment as set forth in RSA 676:5.
- 2. If the applicant, upon appeal, requests a variance as authorized by RSA 674:33, I(b), the applicant shall have the burden of showing in addition to the usual variance standards under state law that:
  - a. The variance will not result in increased flood heights, additional threats to public safety, or extraordinary public expense.
  - b. If the requested variance is for activity within a designated regulatory floodway, no increase in flood levels during the base flood discharge will result.
  - c. The variance is the minimum necessary, considering the flood hazard, to afford relief.
- 3. The Zoning Board of Adjustment shall notify the applicant in writing that:

- a. The issuance of a variance to construct below the base flood level will result in increased premium rates for flood insurance up to amounts as high as \$25.00 for \$100.00 of insurance coverage; and
- b. Such construction below the base flood level increases risks to life and property.

Such notification shall be maintained with a record of all variance actions.

## 4. The community shall:

- a. Maintain a record of all variance actions, including the justification for their issuance, and
- b. Report such variances issued in its annual or biennial report submitted to FEMA's Federal Insurance Administrator.

Updated 8/24/09

# ARTICLE XII-A – INSTITUTIONAL DISTRICT (Adopted November 6, 1990)

# A. Purpose

- 1. The Institutional District is intended to provide for the orderly establishment of institutional uses in Antrim. The Institutional District is an overlay of all those parts of Antrim both north of Route 9 and east of a line one thousand (1,000) feet west of Liberty Farm Road.
- 2. The Institutional District shall be considered as overlaying any other districts established in the above area. Any use permitted in the portions of the district so overlaid shall continue to be permitted.

### B. Permitted uses

- 1. Hospitals
- 2. Camps
- 3. Shelter Houses
- 4. Conference Centers
- 5. Colleges
- 6. Primary and Secondary Schools

# C. Lot Requirements

1. Minimum lot sizes	15 acres
2. Minimum lot depths	300 feet
3. Minimum setback all sides	100 feet
4. Minimum lot frontage	300 feet

5. Maximum building height 35 feet or 2 ½ stories, whichever is less

6. Maximum permanent resident density 6 per acre

Updated 12/2/03

#### ARTICLE XIII - SPECIAL EXCEPTIONS

(Adopted March 14, 1989; Amended March 13, 2007 & March 11, 2008)

- A. Where the provisions of this Ordinance allow certain exception uses in various zoning districts, the Zoning Board of Adjustment may grant or deny such uses pursuant to the standards and criteria contained herein. The Board of Adjustment shall have the power to hear and decide requests for Special Exceptions to the terms of this Ordinance, and in doing so may grant approval in appropriate cases and subject to appropriate conditions and safeguards for the protection of the public health, safety and welfare. Special Exceptions may be approved if the Board finds that:
  - 1. The proposed use may be similar to one or more of the uses already authorized in that district and is in an appropriate location for such a use.
  - 2. Such approval would not adversely affect the neighborhood, nor otherwise be injurious, obnoxious or offensive.
  - 3. The use will not create excessive traffic congestion, noise, or odors in the neighborhood where it is proposed.
  - 4. Such approval would be consistent with the intent of the Zoning Ordinance. (Amended March 11, 2008)
  - 5. Adequate and appropriate facilities will be provided for the proper operation of the proposed use.
  - 6. If the proposed special exception is listed in Article XIII, D, then it must meet all conditions of that Article.

The Zoning Board of Adjustment cannot legally approve a special exception for a prohibited use if the ordinance does not identify that use. Furthermore, the Board of Adjustment cannot legally approve a special exception if all of the stipulated conditions cannot be met. Likewise, the Board of Adjustment cannot legally refuse to grant the special exception if the special exception is listed in the ordinance and all of the conditions are met. (Adopted March 11, 2008)

B. Upon application and in accordance with the provision of the Zoning Ordinance and rules of the Board, the Board shall determine the reasonableness and propriety in particular cases of any one of the following Special Exceptions to the zoning district regulation. The proposed use shall also conform with all the provisions for the Special Exception use in the particular zoning district in which it is to be located, and all other provisions of the Zoning Ordinance, except as prescribed in this section. In granting a Special Exception, the Board may attach such reasonable conditions and safeguards, in addition to those expressed herein, as it may deem necessary to implement the purposes of the Zoning Ordinance. The Board may authorize or deny a permit for the following Special Exception uses as outlined in Section D below.

C. Any addition, expansion or alteration of an existing use for which a Special Exception has been granted must receive a new Special Exception if there is expansion of over 50% of the area of the existing structure, or expansion on to new land for which a Special Exception has not been granted.

# D. <u>Special Exception Uses</u>:

- 1. Conversion apartments: Permitted subject to the following conditions:
  - a. Each dwelling unit shall have separate and complete kitchen and bathroom facilities.
  - b. Each dwelling unit shall have a minimum of 400 square feet of livable floor area.
  - c. There shall be no exterior alteration of the structure except to provide for separate entrances and changes shall be in keeping with the existing architectural style of the Building. (Amended March 9, 2004)
  - d. Each unit shall have a safe and proper means of ingress and egress.
  - e. Only the dwellings-shall be used for conversion apartments. (Amended March 9, 2004)
  - g. The maximum number of units shall not exceed two (2) units in any dwelling including any attached structure. (Adopted March 13, 2001)
  - h. Each conversion apartment shall have separate off-street parking as provided in Article XV.
- 2. <u>Elderly Housing</u>: It is declared to be in the public interest and general welfare of the Town of Antrim to encourage the development of housing for the elderly/handicapped as defined by the regulations of the U.S. Department of Housing and Urban Development, 24 CFR231-2(1) and 24 CFR885.5, as amended.

All Elderly Housing projects must satisfy the following Special Exception conditions.

Where the regulations in this subsection differ from other sections of this Zoning Ordinance, the provisions of this subsection shall take precedence.

- a. Any site proposed for elderly housing under this subsection shall be used only in conformity with the regulations of the U.S.Department of Housing and Urban Development cited in the paragraph above, and of the Farmers Home Administration of the U.S. Department of Agriculture.
- b. The review of any site proposed for elderly housing shall recognize the desirability of locating such developments as close as possible to those areas of the community where support services for the elderly are usually available services such as shopping, especially food stores, medical

- facilities and supplies, places of worship, public transportation, and library.
- c. Any "building" in an elderly housing project shall be separated from any other "building" in that project by at least twenty (20) feet. No single-story "building" that is part of an elderly housing project shall contain more than six (6) dwelling units. No two (2) story building that is part of any elderly housing project shall contain more than four (4) dwelling units on any floor.
- d. No elderly housing project shall contain more than sixty (60) dwelling units. A community building or room is not considered a dwelling unit and may be attached to, or incorporated in, a building containing dwelling units.
- e. No elderly housing unit shall have a total livable floor area that is less than the minimum floor area required by the U.S. Dept. of Housing and Urban Development for elderly housing units. Note: All new elderly housing developments meet the requirements of the Americans with Disabilities Act (ADA) for handicap access.
- f. All parking spaces shall be off the street right-of-way, but with direct access thereto, except that no parking spaces shall be located within the front yard setback from the street.
- g. A vehicular drop-off area to a building may be permitted within the required setback or front yard area of the project to facilitate the needs of the elderly.
- h. Each elderly housing project shall conform to the following density limitation requirement: not more than two persons shall reside in a dwelling unit.
- i. The architectural design of buildings shall be of such character as to harmonize with the neighborhood, to accomplish a transition between areas of unlike character, to protect property values in the neighborhood and to preserve the appearance of the community.
- j. The site plan and arrangement of buildings including landscaping, grading, storm drainage, sanitary sewers, outdoor illumination, vehicular access, and parking spaces shall be of such character as to harmonize with the neighborhood, to accomplish a transition between areas of unlike character, to protect property values in the neighborhood, to preserve the appearance and beauty of the community, and to avoid undue traffic congestion.

- k. If a "subdivision", as defined in the Town of Antrim Subdivision Regulations, is involved, the applicant must obtain subdivision approval from the Antrim Planning Board, provided however, that the rental of individual dwelling units is not considered a subdivision.
- 3. <u>Manufactured Housing Park</u>: No manufactured housing used for dwelling purposes shall be constructed, erected, located or relocated within the Town of Antrim unless the same shall be located within a duly-licensed manufactured housing park or approved manufactured housing subdivision in accordance with the following provisions:
  - a. Manufactured housing parks may be permitted under the Special Exception provisions contained herein and upon application to and approval by, the Zoning Board of Adjustment. Manufactured housing parks will be permitted only in the Rural District.
    - (1) Application must be made in writing and shall include a map showing the proposed location of the park, and a site plan showing the lot and street layout and describing plans for supplying adequate water, street construction, drainage and facilities for sewage disposal that will meet State requirements.
    - (2) If the Zoning Board of Adjustment determines that the proposed manufactured housing park is desirable and will be a general benefit to the Town, after a hearing in accordance with the ordinance adopted August 1, 1967 by the Town of Antrim, they shall approve the application and issue a permit.
    - (3) Any proposed manufactured housing park must meet the following requirements:
      - i. The park shall contain at least ten (10) acres.
      - ii. A minimum of ten thousand (10,000) square feet shall be provided for a single manufactured housing lot.
      - iii. Front, side and back yard setbacks shall be at least twenty-five (25) feet.
      - iv. No portion of any manufactured housing unit shall be closer than one hundred fifty (150) feet from an existing residence or the centerline of a public street.
      - v. All lots shall abut on a private right-of-way not less than fifty (50) feet wide. Roads shall be well drained, have a

- gravel or hard surface, and be maintained in good condition by the owner of the park.
- vi. The owner of the park shall arrange to give the Town Clerk information showing the date of arrival, the name or the make, year, serial number, width and length of each manufactured housing unit installed and the name of the occupants and ages of minor children.
- (4) Proposed manufactured housing parks shall have received approval of the State Water Supply and Pollution Control Division prior to the issuance of a variance by the Zoning Board of Adjustment.
- (5) Manufactured housing units, when placed upon the land and attached to a water supply and/or sewage system, are to be considered a dwelling. Also, any addition attached to such a unit changes the mobility of such unit, so that it is considered to be a dwelling whether the wheels remain or are removed.
- b. Manufactured housing subdivisions may be permitted only in the Rural and Rural Conservation districts, under the conditions specified below, and upon application to and approval by the Planning Board of a subdivision plan developed in accordance with the 1991 edition of the Antrim Subdivision and Site Plan Review Regulations as amended.
  - (1) Manufactured housing subdivisions shall contain a minimum of five (5) lots.
  - (2) Each lot in a manufactured housing subdivision shall meet the lot size, frontage, depth, setback, and yard specifications for the district in which it is located.
  - (3) If located in an area served by the Antrim Water and/or Sewage Treatment System, each lot in the manufactured housing subdivision shall have a connection to the respective Town systems.
  - (4) If not located in an area served by the Antrim Water or Sewage Treatment Systems, approval of the application will not be granted by the Planning Board until the New Hampshire Water Supply and Pollution Control Division and/or the New Hampshire Water Resources Board has certified that adequate water supply and sewage disposal systems are available to serve all proposed lots.
  - (5) No more than one manufactured housing unit shall be permitted on any lot in a manufactured housing subdivision.

- (6) Application for manufactured housing subdivisions shall meet all the requirements of the 1991 edition of the Antrim Subdivision and Site Plan Review Regulations as amended.
- (7) Plans and layouts for manufactured housing subdivision shall meet all the relevant requirements of Sections III, V and IX of the 1991 edition of the Antrim Subdivision and Site Plan Review Regulations, as amended.
- (8) Construction of manufactured housing subdivisions shall be governed by Sections VII, VIII and IX of the 1991 edition of the Antrim Subdivision and Site Plan Review Regulations, as amended.
- 4. Recreation Vehicle Parks and Campgrounds: Recreation vehicle parks and campgrounds are allowed in accordance with all applicable regulations of the State of New Hampshire and are allowed only in the Rural District and the Rural Conservation District as a Special Exception granted by the Zoning Board of Adjustment.
- 5. <u>Junk Yards and Automobile Graveyards</u>: See the provisions of Article XIV, 10.
- 6. <u>Accessory Living Units:</u> Permitted subject to the following conditions: (Adopted March 9, 2004; Amended March 13, 2007)
  - <u>Purpose & Intent:</u> In order to provide for non-rental housing alternatives for immediate family members or family caregivers, a single family home may contain not more than one (1) accessory living unit.
  - a. The unit shall be within or attached to the primary dwelling unit. A detached accessory living unit is allowed when located on a lot that has twice the minimum required lot size.
  - b. The unit shall be occupied as a residence by no more than two (2) persons
  - c. The dwelling unit shall have a minimum area of 400 square feet of livable floor area but shall not exceed twenty-five percent (25%) of the total floor area.
  - d. The unit shall have a separate entrance and shall have adequate egress in the case of fire or other hazard. The additional entrances shall be located to the side or the rear of the building.
  - e. Any changes to the structure shall be in keeping with the existing architectural style of the building.

- f. The sewerage disposal system designed for the residence, either existing or as it may be modified, shall be approved by the New Hampshire Division of Water Supply and Pollution Control and must meet any other applicable regulations.
- g. At least one (1) common interior access between the principal dwelling unit and the accessory living unit will be provided.
- h. Separate utility service connections and/or meters for the primary dwelling unit and the accessory living unit are not permitted.
- i. Each accessory living unit shall have separate off-street parking as provided in Article XV.
- j. The house number for the accessory living unit shall be determined at the time of the building permit application.
- k. If a property containing an accessory living unit is conveyed and the new owner wishes to maintain the accessory unit, the new owner shall apply for a certificate of occupancy for the dwelling unit. The purpose is to ensure that one of the two dwellings is owner occupied.
- 1. An accessory living unit is limited to one bedroom.
- m. There shall be no occupancy of an accessory living unit until the Building Inspector has issued a certificate of occupancy.
- n. The driveway shall be designed so as to appear as a driveway of a single-family residence and no new curb cut from the street shall be constructed.

Updated 3/20/08

# ARTICLE XIV - SUPPLEMENTAL REGULATIONS (Adopted March 14, 1989; Amended March 13, 2007 & March 11, 2008)

The provisions of this Zoning Ordinance shall be subject to such exceptions, additions or modifications as herein provided by the following Supplemental Regulations. Note: These regulations may not be in alphabetical order.

# A. <u>Additional Dwellings</u>

- 1. <u>Residential uses</u>: Individual lots or parcels shall have no building or buildings in addition to the principal building on the same lot used for living purposes except in the case of multi-family or cluster developments where more than one dwelling may be permitted on a lot.
- 2. <u>Nonresidential uses</u>: Where a lot or tract is used for a non-residential purpose, more than one principal building may be located upon the lot or tract but only when such buildings conform to all open space and yard requirements for the district in which the lot or tract is located.
- B. <u>Cellar Dwellings</u>: No dwelling unit shall be placed in a cellar.
- C. <u>Clear Sight Triangle</u>: A clear sight triangle shall be a triangular area of unobstructed vision on corner lots formed by a one hundred (100) foot sight line along the centerline of a secondary or primary road, by a twenty-five (25) foot sight line from the right-of-way along the centerline of a local street and by a line joining these two sight lines at the greatest distance from their intersection. In order to prevent the creation of a traffic hazard by limiting visibility, no structure, building, earthen bank or planting shall be allowed within this area that obstructs vision as defined above.
- D. <u>Accessory Buildings</u>: No accessory building shall be used for residential purposes.
- E. <u>Essential Services</u>: Essential services as defined in the Ordinance shall be permitted in all districts, subject to restrictions recommended by the Planning Board and approved by the Zoning Board of Adjustment with respect to use, design, yard area, setback and height.
- F. <u>Fences or Hedges</u>: Subject to the following conditions, fences may be erected along boundaries of a lot:
  - 1. Fences, hedges, or other plantings, structures or walls at street corners shall not be located so as to interfere with the clear sight triangle on corner lots. The height of such objects is restricted to three (3) feet within the clear sight triangle above the centerline of the adjacent road surface.
  - 2. In all districts, fences may be erected to a height not exceeding six (6) feet.

- 3. Walls and fences shall be exempt from side and rear yard requirements noted in the previous Zoning Districts. In existing developments, walls and fences shall not be placed closer than one (1) foot from the adjacent property line. However, upon the submission of properly executed joint maintenance easement agreements between adjacent property owners, walls and fences may be placed on the property line. Such agreements shall be reviewed and approved by the Board of Selectmen or the Zoning Officer. In the case of new subdivisions or land developments where walls and/or fences are contemplated or proposed as part of the architectural design (to serve as privacy screens and/or decorative separations between properties), a five (5) foot maintenance easement shall be required on either side of the wall or fence.
- G. <u>General Storage</u>: No lot or premise shall be used as a storage area for junk automobiles, appliances or the storage or collection of any other miscellaneous items. Also, no lot or premise shall be used as a garbage dump or a dead animal rendering plant nor may any manure, rubbish or miscellaneous refuse be stored in the open within any District where the same may be construed as a menace to the public health or safety.

# H. <u>Height Regulation Exceptions</u>

- 1. Public, semipublic or public service buildings, hospitals, public institutions, schools, churches or temples, when permitted in a district, may be erected to a height not exceeding fifty (50) feet, if the building is set back from each yard line at least one (1) foot for each additional two (2) feet of building height above the height limit otherwise specified in the district in which the building is located.
- 2. Special industrial structures such as cooling towers, elevator bulkheads, fire towers, tanks and water towers that require a greater height than allowed in the district may be erected provided:
  - a. The structure shall not occupy more than twenty five (25) percent of the lot area.
  - b. The yard requirements of the district in which the structure is erected shall be increased by one (1) foot for each foot of height over the maximum height permitted.
- 3. The height limitations of this Zoning Ordinance shall not apply to flagpoles, church spires, belfries, chimneys or antennas.
- I. <u>Junk Yards</u>: All junk yards, automobile graveyards, etc. as defined in this Ordinance and established after the effective date of this Ordinance, shall comply with provisions of RSA 236 sections 90-129 as amended. They shall also comply with the following provisions and other applicable Town or State regulations. Where there is a conflict between regulations, the more restrictive regulation(s) shall apply.

- 1. Locational requirements for the aforementioned facilities shall comply with the requirements of RSA 236:96 and RSA 236:118 as amended and other applicable setback requirements for the district in which the facility is located.
- 2. No material shall be placed in any establishment in such a manner that is capable of being transferred off the premises by wind, water or other natural causes.
- 3. No material shall be placed or stored within the required front, side, or rear yard setback area. All yard setback areas shall at all times be clean, vacant and well maintained. All unpaved yard setback areas shall be covered with grass or similar vegetative material.
- 4. All paper, cloth, rags and other fibers, and activities involving the same, other than loading and unloading, shall be within fully enclosed buildings.
- 5. No oil, grease, tires, gasoline or other similar material shall be burned at any time, and all other burning shall be attended and controlled at all times.
- 6. All junk yards shall be maintained in such a manner as to not create a public or private nuisance, nor cause any offensive or noxious sounds or odors, nor cause the breeding or harboring of rats, flies or other vectors.
- 7. The establishment shall at all times be maintained in such as manner as to prevent (1) any menace to public health and safety, (2) offensive or obnoxious odors, (3) the breeding, harboring or infecting of rats and other rodents and vermin, and (4) violation of any health or sanitary law, ordinance or regulation of the Town of Antrim or the State of New Hampshire.
- 8. No burning shall be permitted on the premises except in suitable containers. Fire hazards shall be minimized by the segregation of combustible from noncombustible materials and the provision of adequate aisles for access for fire fighting equipment.
- 9. The storage of material shall not exceed ten (10) feet in height.
- 10. The manner of storage and arrangement of junk and the drainage facilities of the premises shall be such as to prevent the accumulation of stagnant water.
- 11. Every structure erected upon the lot after the effective date of this Ordinance shall be of fireproof construction.
- J. <u>Patios</u>: A patio, as defined in Article III, constructed at "grade level" and with no roof or walls, may extend into any required yard space. However, at any point in the future, only that portion of the patio that is within the required building setback lines may be enclosed by applying for a building permit. (Amended March 11, 2008)

- K. <u>Private Swimming Pools</u>: Private swimming pools, including above-ground and inground pools, shall comply with the following conditions and requirements:
  - 1. The pool is intended and is to be used solely for the enjoyment of the occupants of the principal use of the property on which it is located.
  - 2. It may be located only in the rear yard or side yard of the property on which it is an accessory use.
  - 3. The pool, including any above-ground decking, shall be within the setback lines for the zoning district in which the pool is located. (Adopted March 13, 2007)
  - 4. The swimming pool area or the entire property on which it is located shall be so walled or fenced or otherwise protected as to prevent uncontrolled access by children from the street or from adjacent properties. Said barrier shall not be less than four (4) feet but not more than six (6) feet in height and maintained in good condition. When a fence is used, it shall not have any openings greater than two (2) inches in width, except for necessary gates; and when fence is formed of metal or wire, such metal or wire shall not be less than number six (6) gauge.
- L. <u>Recreational Vehicles and Recreational Equipment</u>: Trailers as defined within the terms of this Zoning Ordinance and including travel trailers, pickup campers or coaches, motorized homes, boat trailers and other recreational equipment may be parked or stored subject to the following requirements:
  - 1. Major recreational equipment as defined for purposes of these regulations, includes travel trailers, pickup campers or coaches, motorized dwellings, tent trailers, boats and boat trailers and the like, and cases or boxes used for transporting recreational equipment whether occupied by such equipment or not.
  - 2. <u>Occupancy</u>: No such units shall be used for living, sleeping or housekeeping purposes except under the following conditions:

Travel trailers, pickup campers or coaches, motorized dwellings and tent trailers may be temporarily parked and occupied for sleeping and living purposes in areas other than designated recreation vehicle parks or campgrounds but only in accordance with the following provisions:

- a. The temporary parking and occupancy shall not exceed twenty—one (21) days.
- b. Such units shall be parked on adequate off-street parking areas.
- c. Such units may be parked and occupied as temporary housing on the same lot where a dwelling is being constructed provided:

- (1) The unit will only be occupied six (6) months from issuance of a building permit unless extended by the Board of Selectmen, regardless of (2)(a). below.
- (2) Sanitary (domestic) sewage will be disposed of by using one of the following methods:
  - (a) The unit will be connected to the Town sewer system.
  - (b) The unit will be connected to a State-approved septic system.
  - (c) The unit will be served by a State-approved portable toilet facility.
  - (d) The unit will have its own self-contained sanitary system and formal provisions will be made to have the sewage disposed at the Antrim Sewage Treatment Plant.
- 3. Permanent Parking and Storage of Camping and Recreational Equipment:
  Permanent storage of such equipment shall be permitted in any Zoning District provided parking of the unit conforms with all applicable yard setback requirements of the Zoning District.
- 4. <u>Spacing</u>: Major recreational equipment six (6) feet or more in average height above the ground shall be governed as to spacing with respect to buildings on the lot as though it were a building.
- 5. <u>Lot Coverage</u>: Major recreational equipment six (6) feet or more in average height shall be included on the same basis as buildings for regulation of lot coverage by all buildings with area covered computed on the basis of the largest horizontal area covered by such equipment.
- 6. <u>Derelicts</u>: No major recreational equipment shall be stored outdoors on a residential premises unless it is in condition for safe and effective performance of the function for which it is intended or can be made so at a cost not exceeding the value of the equipment in its existing state. In no case shall any such equipment be so stored for a period of more than six (6) months if not in condition for safe and efficient performance of the function for which it is intended.
- M. <u>Temporary Uses</u>: The following uses are permitted temporarily (from a period of one (1) to four (4) weeks in one calendar year, except as provided in 4. below). A permit is required from the Board of Selectmen or Zoning Officer (see Article XVIII, D.).
  - 1. Christmas tree sales in the Highway and Village Business Districts.

- 2. Carnivals, circuses and street fairs in Highway and Village Business or the Rural Districts.
- 3. Mobile amusement and lighting equipment for promotion, advertisement and grand openings in Highway and Village Business Districts.
- 4. A manufactured housing unit may be used as a construction trailer or a temporary dwelling following a fire and/or other disaster or during construction of permanent housing subject to the following conditions:
  - a. The unit is temporarily installed on the same premises as the damaged residence.
  - b. The unit is connected to the Town sewer system, or the existing and functioning State-approved septic system.
  - c. A permit for temporary occupancy is secured from the Board of Selectmen or Zoning Officer.
  - d. The temporary occupancy shall not exceed nine (9) months.
  - e. The manufactured housing must be removed after the approved period of occupancy.

## N. Yard Requirements

- 1. All yards required under this Zoning Ordinance shall be unobstructed by any building or structure in excess of twenty-four (24) square feet, except for accessory buildings in the rear and side yards and fences.
- 2. The following structures may project into the required yards as established in this Zoning Ordinance:
  - a. Steps, stoops and handicapped access ramps.
  - b. Open or lattice-enclosed fire escapes, fireproof outside stairways and balconies opening upon fire towers and the ordinary projection of chimneys and flues into the rear or side yard not exceeding three and one-half (3 1/2) feet in width and placed so as not to obstruct light and ventilation.
  - c. Sills, eaves, belt courses, cornices and ornamental features not exceeding two (2) feet in width.
  - d. Patios.

- 3. The front yard requirements heretofore established shall be adjusted in the Village Business District and Residential District in the following cases: (Amended March 11, 2008)
  - a. Where a building is to be erected on a parcel of land that is within one hundred (100) feet of existing buildings on both sides, the minimum front yard shall be a line drawn between the two (2) closest front cornices of the adjacent structures on the two (2) sides.
  - b. When a building is to be erected on a parcel of land that is within one hundred (100) feet of an existing building on one side only, such building may be erected as close to the street as the existing adjacent building.
- 4. Irregular Lots: Where any main wall of a structure located on any irregularly shaped lot does not parallel the lot line which the wall faces, the yard or minimum distance to the lot line at every point shall be at least equal to the minimum dimension required for the yard or distance to the lot line.
- O. Home Occupations: (Amended March 11, 2008)
  - 1. Conducted solely by resident members of the immediate family and one non-resident employee.
  - 2. Clearly secondary to the use of the dwelling for dwelling purposes.
  - 3. Not change the residential character of the dwelling in any visible manner.
  - 4. Not create objectionable noise, odor, vibration, smoke, dust, heat, glare, or unsightly conditions noticeable off the premises.
  - 5. Not create electronic interference.
  - 6. Not create a health or safety hazard.
  - 7. Not show any exterior evidence of a home occupation except for signs as permitted in Article XVII, Section D Signs Permitted in All Districts without Permit. (Amended March 22, 2012)
  - 8. Provide off-street parking facilities for any employees and visitors, as provided in Article XV.
- P. <u>Ruins</u>: No owner or occupant of land in any district shall permit fire or other ruins to be left, but shall remove and/or fill same to ground level within six (6) months after the event that caused such ruins.

- Q. <u>Light Manufacturing</u>: (Adopted March 13, 1990) An establishment engaged in manufacturing, assembly, compounding, processing/packaging, treatment or distribution of projects including primary product production from raw materials, or production of services, but excluding establishments which produce or emit toxic or noxious gases, odors or fumes, excessive noise, vibration or electrical interference, or similar substances or conditions onto adjacent or other properties.
  - 1. All manufacturing must be carried on within the primary building(s) if located in the Village Business District.
  - 2. No less than one (1) parking space per employee shall be provided.
- R. <u>Back Lots</u>: (Adopted March 10, 1992 & Amended March 11, 2008) One back lot shall be allowed for each front lot with the following provisions.
  - 1. The front lot shall: Meet all the requirements for the district in which it is located.

# 2. The back lot shall:

- a. Have a minimum lot size of not less than three (3) times the required lot size for the district in which it is located.
- b. Have a minimum frontage of fifty (50) feet which shall serve as access right-of-way owned in fee simple by the owner of the back lot. The area of the right-of-way shall be included in the size of the back lot.
- c. Meet all the other yard requirements of the district in which it is located. In the back lot, the front yard setback will be measured from the property line closest to the nearest street right-of-way line.
- 3. Creation of back lots will require normal subdivision approval.
- 4. The further subdivision of back lots after their establishment will require additional subdivision approval from the Planning Board.

# S. Recreation Facilities

- 1. Such facilities shall not include activities that create excessive noise or disturbance in the neighborhood.
- 2. One permanent caretaker residence is allowed per facility.
- 3. Public or non-commercial facilities may charge user or membership fees to cover the cost of operation.

- T. <u>Farm Employee Housing</u>: Additional housing shall be permitted without subdivision of the land providing:
  - 1. It is used strictly for farm employees,
  - 2. It complies with all building and all other zoning requirements,
  - 3. If and when the farming operation ceases,
    - a. The building shall be removed, or
    - b. The land shall be subdivided in accordance with the requirements in effect when the building permit was issued.

# U. <u>Manufactured Housing Units</u>

- 1. Manufactured Housing Units located on individual lots require a permanent foundation approved by the Zoning Officer (Adopted March 13, 2001)
- 2. Skirting of Manufactured Housing Units may be required at the discretion of the Zoning Officer (Adopted March 13, 2001)
- 3. Standards of construction for Manufactured Housing Units must meet current HUD Code requirements (Adopted March 13, 2001)
- V. <u>Duplex Housing</u> (Adopted March 9, 2004, Amended March 13, 2007)
  - 1. Each duplex shall be served by a single curb cut only.
  - 2. The units shall be separated by a firewall per the BOCA Building Code.
  - 3. Each unit must have separate and independent heating/cooling and electrical systems.
  - 4. There shall be no interior egress between units.

# W. Multifamily Dwellings

Multifamily dwellings shall only be permitted on property served by municipal water and sewer. (Adopted March 10, 2005)

Updated 4/1/2012

# ARTICLE XIV-A HOME BASED BUSINESSES (Adopted March 13, 2007)

### 1. PURPOSE

- A. Permit residents of the community the use of their homes as a place of livelihood for the production or supplementing of personal and family income.
- B. Protect the community at large and neighboring properties from potential adverse impacts of activities associated with home based businesses.
- C. Establish regulatory criteria and standards for home based businesses.

### 2. DEFINITIONS

Home Based Business - Any commercial activity engaged in by the resident or residents of a property that is clearly secondary to the use of the property as a residence. Any activity that meets at least one of the below listed criteria will be considered a Home Based Business for purposes of this ordinance.

#### 3. CRITERIA FOR HOME BASED BUSINESS

Any activity that meets at least one of the below listed criteria will be considered a Home Based Business for purposes of this ordinance.

- A. The commercial activity on the premises is not performed entirely within a dwelling or structure accessory to the dwelling.
- B. The number of on premises, non-resident employees is greater than one.
- C. Changes the residential character of the property in any visible manner.
- D. Shows exterior evidence of the commercial activity except for signs as permitted in article XVII of Antrim's zoning ordinances.
- E. Displays or stores materials, goods, supplies or equipment outdoors.
- F. Parks or stores more than two (2) vehicles used in the commercial activity on the premises.
- G. Involves the presence of mechanical equipment used in a business.

#### 4. CONSTRAINTS

Home Based Businesses must:

- A. Not create objectionable noise, odor, vibration, smoke, dust, heat, glare or unsightly conditions noticeable off the premises.
- B. Not create electronic interference.
- C. Not create a safety, health, or environmental hazard.
- D. Provide for adequate off-street parking facilities for employees and visitors.
- E. Not be allowed in Multi-family dwellings.

#### 5. ADMINISTRATION AND ENFORCEMENT

#### Home Based Business Permit

- A. <u>Purpose</u> The purpose of a home based business permit is to:
  - 1. Ensure the applicant understands the conditions set forth in the ordinance for the operation of a home based business.
  - 2. Gives the town access to data that can be used to assess the economic vitality of the community and develop appropriate planning ordinances and regulations.
- B. <u>Authority</u> The Planning Board has the authority to grant home based business permits.
- C. Home Based Businesses require a home based business permit in order to operate.
- D. <u>Appeals</u> The decision of the Planning Board may be appealed to the Antrim Zoning Board of Adjustment.
- E. <u>Time period</u> Home Based Business Permits are granted for an indefinite time period or until a change of ownership.
- F. The Board of Selectmen has the authority to revoke a home based business permit upon a determination that the home based business is not in compliance with the conditions set forth in this ordinance.
- G. <u>Site Plan Review</u> The Planning Board will require a Site Plan Review when:
  - 1. Any existing commercial activity being performed rises to the level of a home based business.
  - 2. Any change of use that results in the commercial activity meeting the criteria for a Home Based Business.

Updated 3/13/07

# ARTICLE XIV-B PERSONAL WIRELESS SERVICE FACILITY (Adopted March 13, 2001, Updated March 13, 2007, Amended March 10, 2009))

- 1. PURPOSE AND INTENT: It is the express purpose of this Article to permit carriers to locate personal wireless service facilities, (PWSFs), within particular areas of the Town of Antrim, hereafter called the Town, that enhance and fulfill the following goals:
  - a. Preserve the authority of the Town to regulate and to provide for reasonable opportunity for the siting of PWSFs, by enhancing the ability of providers of PWSFs to provide such services to the community quickly, effectively and efficiently, while preserving unique viewsheds and scenic values of the Town.
  - b. Provide for PWSFs that are consistent with appropriate land use regulations that ensure compatibility with the visual and environmental features of the Town and that eliminate or mitigate the visual impacts of PWSFs. Compatibility with the visual features of the Town is measured based on the change in community scale and character in relation to the height, mass, materials, contrasts, or proportion within the surroundings of a proposed PWSF;
  - c. Reduce adverse impacts such facilities may create, including, but not limited to: impacts on environmentally sensitive areas, historically significant locations, migratory bird flight corridors, health and safety, and prosperity through protection of property values;
  - d. Encourage carriers to locate PWSFs on existing buildings and structures and permit new ground mounted PWSFs only when the use of existing structures and buildings is found to be not feasible;
  - e. Require co-location, both vertical and horizontal, to the greatest extent possible, in order to reduce cumulative adverse impacts on the Town;
  - f. Provide for the review of all applications for PWSFs through an assessment of technology, current locational options, future available locations, innovative siting techniques and siting possibilities beyond the jurisdiction of the Town. The review of a PWSF application shall be on the basis of the site being built using all positions on the mount.
- 2. APPLICABILITY: The terms of this Article and the Site Plan Review Regulations shall apply to PWSFs proposed to be located on property owned by the Town, on privately owned property, and on property that is owned by any other governmental entity that acts in its proprietary capacity to lease such property.
- 3. DEFINITIONS: For the purpose of this Article, the following terms shall have the meaning given herein:

- a. Antenna. The surface from which wireless radio signals are sent and/or received by a PWSF.
- b. <u>Antenna Array</u>. A collection of antennas attached to a mount to send and receive radio signals
- c. Average Tree Canopy Height. An average height found by inventorying the height, at above ground level (AGL), of all trees over twenty (20) feet in height within the area that extends for a distance of one-hundred fifty feet (150') feet from the base of the mount, security barrier, or designated clear area for access to equipment, whichever is greatest. Trees that will be removed for construction shall NOT be used in this calculation.
- d. <u>Camouflaged</u>. A PWSF that is disguised, hidden, part of an existing or proposed structure, or placed within an existing or proposed structure.
- e. <u>Carrier</u>. A Company that provides personal wireless services also sometimes referred to as a provider.
- f. <u>Co-location</u>. The use of a single mount on the ground by more than one carrier (vertical co-location), or the use of more than one mount on the same site by more than one carrier (horizontal co-location), or the use of several mounts on an existing building or structure by more than one carrier.
- g. <u>Community Scale</u>. Compatibility between the Proposed PWSF and its surroundings in relation to the height, mass, materials, contrasts, and proportion of the proposed facility and its surroundings.
- h. Environmental Assessment (EA). An EA is a document required by the Federal Communications Commission (FCC) and the National Environmental Policy Act (NEPA) when a PWSF is placed in certain designated areas.
- i. <u>Equipment Shelter</u>. An enclosed structure, cabinet, shed, vault, or box near the base of the mount within which are housed equipment for PWSFs such as batteries and electrical equipment. Equipment shelters are sometimes referred to as base transceiver stations.
- j. Facility. See Personal Wireless Service Facility
- k. <u>Fall Zone</u>. The area on the ground from the base of a ground mounted personal wireless service facility that forms a circle with a diameter equal to twice the height of the facility, including any antennas or other appurtenances. The fall zone is the area within which there is a potential hazard from falling debris (such as ice) or collapsing material.

- 1. <u>Guyed Tower</u>. A monopole or lattice tower that is secured to the ground or other surface by diagonal cables for lateral support.
- m. <u>Height</u>. The height above ground level (AGL) from the natural grade of a site to the highest point of a structure.
- n. <u>Lattice Tower</u>. A type of mount with multiple legs and structural cross-bracing between the legs that is self-supporting and freestanding.
- o. <u>Mast</u>. A thin pole that resembles a street light standard or a telephone pole. A dual-polarized antenna is typically deployed on a mast.
- p. <u>Monopole</u>. A thicker type of mount than a mast that is self-supporting with a single shaft of wood, steel or concrete, or other material, that is designed for the placement of antennas and arrays along the shaft.
- q. <u>Mount</u>. The structure or surface upon which antennas are mounted, (interior or exterior) including the following four types of mounts:
  - (1) Roof-mounted. Mounted on the roof of a building.
  - (2) Side-mounted. Mounted on the side of a building.
  - (3) Ground-mounted. Mounted on the ground.
  - (4) Structure-mounted. Mounted on a structure other than a building.
- r. <u>Personal Wireless Service Facility (PWSF)</u>. Facility for the provision of personal wireless services, as defined by the Telecommunications Act of 1996, as amended. PWSFs include a mount, antenna, equipment shelter, and other related equipment.
- s. <u>Personal Wireless Services</u>. The three types of services covered by this Ordinance: Commercial mobile radio services, unlicensed wireless services, and common carrier wireless exchange access services as described in the Telecommunications Act of 1996, as amended.
- t. <u>Radio Frequency (RF) Engineer</u>. An engineer specializing in electrical or microwave engineering, especially the study of radio frequencies.
- u. Radio Frequency Radiation (RFR). The emissions from PWSFs
- v. <u>Security Barrier</u>. A wall, fence, or berm that restricts an area from unauthorized entry or trespass.
- w. <u>Separation</u>. The distance between one carrier's array of antennas and another carrier's array.

### 4. DISTRICT REGULATIONS:

a. <u>Location</u> - PWSFs located in existing facilities shall be permitted in all Zoning Districts except the Rural Conservation District. Ground mounted PWSFs shall be

permitted in all districts except the Rural Conservation District by Special Exception only. Applicants seeking approval for PWSFs shall first evaluate existing structures for the siting of PWSFs. Only after finding that there are no suitable existing structures pursuant to Section 4.3 herein, shall a provider propose a new ground mounted facility.

- b. Existing Structures: Policy PWSFs shall be located on or within existing structures, including but not limited to buildings, water towers, existing telecommunications facilities, utility poles or towers, and related facilities, provided that such installation preserves the character and integrity of those structures.
- c. <u>Existing Structures: Burden of Proof</u> The applicant shall have the burden of proving that there are no existing structures which are suitable to locate its PWSF and/or transmit or receive radio signals. To meet that burden, the applicant shall take all the following actions to the extent applicable:
  - (1) The applicant shall submit to the Planning Board a list of all contacts made with owners of potential sites regarding the availability of potential space for a PWSF. Said list shall describe and identify these potential sites. If the Planning Board informs the applicant that additional existing structures may be satisfactory, the applicant shall contact the property owner(s) of those structures.
  - (2) The applicant shall provide copies of all letters of inquiry made to owners of existing structures and letters of rejection. If letters of rejection are not provided, at a minimum, unanswered "Return Receipt Requested" forms from the U.S. Post Office shall be provided for each owner of existing structures that was contacted.
  - (3) If the applicant claims that a structure is not capable of physically supporting a PWSF, this claim must be certified by a licensed professional civil engineer. The certification shall, at a minimum, explain the structural issues and demonstrate that the structure cannot be modified to support the PWSF without unreasonable costs. The estimated cost shall be provided to the Planning Board.
- d. <u>Ground-Mounted Facilities: Policy</u> If the applicant demonstrates that it is not feasible to locate on an existing structure, ground mounted PWSFs shall be designed so as to be camouflaged to the greatest extent possible, including but not limited to: use of compatible building materials and colors, screening, landscaping, and placement within trees.

### 5. USE REGULATIONS:

A PWSF shall require a building permit in all cases and may be permitted as follows:

- a. Existing Tower Structures: Subject to review by the Planning Board, which review shall be limited to issues relating to access, bonding, proof of insurance, security for removal, structural integrity and appropriate camouflage of such siting, carriers may locate a PWSF on any guyed tower, lattice tower, mast, or monopole in existence prior to the adoption of this Article, or on any PWSF previously approved under the provisions of this Article so long as the co-location complies with the approved site plan. All the Performance Standards from this Article shall be met. This provision shall apply only so long as the height of the mount is not increased, carrier capacity is not increased, a security barrier already exists, and the area of the security barrier is not increased. Otherwise, site plan review is required.
- b. Reconstruction of Existing Tower Structures: An existing guyed tower, lattice tower, monopole, or mast in existence prior to the adoption of this Article may be reconstructed with a maximum fifteen (15) foot increase in height so long as the standards of this Article are met and so long as this fifteen (15) foot increase in height does not cause a facility previously existing at less than one hundred (100) feet to exceed one hundred (100) feet in height. The mount shall be replaced with a mount of similar mass that does not increase the visual impact on the community. Site plan review is required.
- c. <u>Existing Structures:</u> Subject to the provisions of this Article and minor site plan review under RSA 674:43:III and except as otherwise permitted under Section 5 (A), a PWSF may be located on an existing structure, building, utility tower or pole, or water tower. For the purpose of this section, new structures that are conforming to all other district zoning requirements shall be considered as existing structures.
- d. <u>Ground Mounted Facility:</u> A ground mounted PWSF may be constructed after obtaining approval by the Planning Board and, if necessary a Special Exception from the Zoning Board of Adjustment as outlined in Article XIII. All provisions of this article must be met and a full site plan review is required.

# 6. DIMENSIONAL REQUIREMENTS

- a. PWSFs shall comply with the following requirements:
  - (1) <u>Height, Maximum:</u> In no case shall a PWSF exceed one hundred (100) feet in height, unless the mount for the facility was greater than one hundred (100) feet in height prior to the adoption of this Article.
  - (2) Height, Existing Structures and Utility Poles: Carriers that locate new PWSFs on water towers, electric transmission and distribution towers, utility poles and similar existing utility structures, guyed towers, lattice towers, masts, and monopoles may be permitted to increase the height of those structures no more than fifteen (15) feet.

- (3) <u>Height, Other Existing Structures:</u> The height of a PWSF shall not increase the height of a structure by more than fifteen (15) feet, unless the facility is completely camouflaged; for example a facility completely within a flagpole, steeple, or chimney. The increase in the height of the structure shall be in scale and proportion to the structure as originally configured. A carrier may locate a PWSF on a building that is legally nonconforming with respect to height, provided that the provisions of this Article are met.
- (4) <u>Height, Ground-Mounted Facilities:</u> Ground-mounted PWSFs shall not project higher than (20) twenty feet above the average tree canopy height of the trees located within an area defined by a (50) foot radius or perimeter of the mount, security barrier, or designated clear area for access to equipment, whichever is greatest. Refer to Section 3.3-Average Tree Canopy Height.
- (5) <u>Setbacks</u>: All PWSFs and their equipment shelters shall comply with the building setback provisions of the zoning district in which the facility is located. Fences shall comply with the setback provisions of the zoning district in which the facility is located.
- (6) Fall Zone for Ground Mounts: In order to ensure public safety, the minimum distance from the base of any ground-mount of a PWSF to any property line, public road, habitable dwelling, business or institutional use, or public recreational area shall be, at a minimum, the distance equal to the fall zone, as defined in this Article. The fall zone may cross property lines, so long as the applicant secures a fall zone easement from the affected property owner(s). The area of the easement shall be shown on all applicable plans submitted to the Town, and the terms of the easement shall be provided as part of the site plan review. The Planning Board, at its discretion, may reduce or eliminate the fall zone. Fall zones for PWSFs may overlap.
- (7) <u>Fall Zone for Non-Ground Mounts:</u> In the event that an existing structure is proposed as a mount for a PWSF, a fall zone shall not be required, but the setback provisions of the zoning district shall apply. In the case of pre-existing nonconforming structures, PWSFs and their equipment shelters shall not increase any non-conformity.

#### 7. PERFORMANCE AND DESIGN STANDARDS

- a. <u>Visibility</u> The applicant is encouraged to utilize enhancements to the property and must demonstrate that every reasonable effort has been made to cause the facility to have the least possible visual impact on the Town.
  - (1) Visual impacts are measured on the basis of:
    - (a) Change in community scale, as exhibited in relative height, mass or proportion of the PWSF within their proposed surroundings.

- (b) New visible elements proposed on a contrasting background.
- (c) Different colors and textures proposed against a contrasting background.
- (d) Use of materials that are foreign to the existing environment.

# (2) Enhancements are measured on the basis of:

- (a) Conservation of opportunities to maintain community scale, e.g. buffering areas and low-lying buildings should not be compromised so as to start a trend away from the existing community scale.
- (b) Amount and type of landscaping and/or natural vegetation.
- (c) Preservation of view corridors, vistas, and viewsheds.
- (d) Continuation of existing colors, textures, and materials.

## (3) Visibility focuses on:

- (a) Eliminating or mitigating visual impact.
- (b) Protecting, continuing, and enhancing the existing environment.
- (4) Camouflage for Facilities on Existing Buildings or Structures Roof Mounts: When a PWSF extends above the roof height of a building on which it is mounted, every effort shall be made to conceal or camouflage the facility within or behind existing or new architectural features to limit its visibility. Facilities mounted on a roof shall be stepped back from the front facade in order to limit their impact on the building's silhouette.
- (5) <u>Camouflage for Facilities on Existing Buildings or Structures Side Mounts:</u> PWSFs which are side mounted shall blend with the existing building's architecture and the panels shall be painted or shielded with material consistent with the design features and materials of the building. All surfaces shall be non-reflective.
- (6) Camouflage for Ground-Mounted Facilities: All ground-mounted PWSFs shall be surrounded by a buffer of dense tree growth that extends continuously for a minimum distance of one hundred and fifty (150) feet from the mount, security barrier, or designated clear area for access to equipment, whichever is greatest, and screens views of the facility in all directions. These trees must be existing on the subject property, planted on site, or be within a landscape easement on an adjoining site. The Planning Board shall have the authority to decrease, relocate or alter the required buffer based on site conditions as long as such action does not deviate from the purpose and intent of this Article. The one hundred fifty (150) foot vegetative buffer area shall be protected by a landscape easement or be within the area of the applicant's lease. The easement or lease shall specify that the trees within the buffer shall not be removed or topped, unless the trees are dead or dying and present a hazard to persons or property.

- b. <u>Color</u> To the extent that any PWSFs extend above the height of the vegetation immediately surrounding it, they shall be of a color which blends with the background or surroundings. All surfaces shall be non-reflective.
- c. <u>Equipment Shelters -</u> Equipment shelters for PWSFs shall be designed consistent with one of the following design standards:
  - (1) Equipment shelters shall be located in underground vaults; or
  - (2) Equipment shelters shall be designed so that the shelters are architecturally consistent, with respect to materials and appearance, to the buildings in the area of the PWSF; or
  - (3) Equipment shelters shall be camouflaged behind an effective year-round landscape buffer, equal to the height of the proposed building, and/or fence. The Planning Board shall determine the style of fencing and/or landscape buffer that is compatible with the neighborhood; or
  - (4) If mounted on a rooftop, the equipment shelter shall be concealed or camouflaged so that the shelter either is not visible at grade or appears to be a part of the original structure.

# d. Lighting, Signage, and Security

- (1) <u>Lighting:</u> The mounts of PWSFs shall be lighted only if required by the Federal Aviation Administration (FAA). Lighting of equipment structures and any other facilities on site shall be shielded from abutting properties. Footcandle measurements at the property line shall be 0.0 initial foot-candles.
- (2) <u>Signage:</u> PWSFs shall not contain any permanent or temporary signs, writing, symbols or any graphic representation of any kind except those needed to identify the property and the owner and warn of any danger. All signs shall comply with the requirements of the Town's sign ordinance.
- (3) <u>Security Barrier:</u> Ground mounted PWSFs shall be enclosed by security fencing and equipped with an anti-climbing mechanism. The Planning Board at its discretion may waive this requirement.

# e. Historic Buildings

- (1) Any PWSF located on or within an historic structure shall not alter the character-defining features, distinctive construction methods, or original historic materials of the building.
- (2) Any alteration made to an historic structure to accommodate a PWSF shall be fully reversible.
- (3) PWSFs authorized by this subsection shall be concealed within or behind existing architectural features, or shall be located so that they are not visible from public roads and viewing areas.
- f. <u>Scenic Landscapes and Vistas</u> Ground-mounted facilities shall not be located within open areas that are clearly visible from public roads, recreational areas, nearby or

abutting properties unless these PWSFs are hidden or disguised in such a way so as to blend in with their surroundings. For example, the Planning Board may find a PWSF disguised as a flagpole to be acceptable. The Planning Board shall be empowered to make these decisions. All ground-mounted PWSFs shall be surrounded by a buffer of dense tree growth as per Section 7.1 (F).

- g. <u>Driveways</u> If available, existing entrances and driveways to serve a PWSF shall be utilized, unless the applicant can demonstrate that a new entrance and driveway will result in less visual, traffic, and environmental impact. New driveways to serve a PWSF shall not exceed twelve (12) feet in width. A gravel or crushed stone surface is encouraged.
- h. Antenna Types Any antenna array placed upon an existing or proposed ground mount, utility pole, or transmission line mount shall have a diameter of no more than four (4) feet, exclusive of the diameter of the mount. A larger diameter antenna array may be permitted after a finding by the Planning Board that the visual impacts of a larger antenna array are negligible.
- i. <u>Ground and Roof Mounts</u> All ground mounts shall be of a mast or monopole type mount. Lattice towers, guyed towers, and roof mounted monopoles are expressly prohibited, unless constructed as part of a reconstruction project permitted under Section 5 (B).
- j. <u>Hazardous Waste</u> No hazardous waste shall be discharged on the site of any PWSF. If any hazardous materials are to be used on site, there shall be provisions for full containment of such materials. An enclosed containment area shall be provided with a sealed floor, designed to contain at least one hundred and ten percent (110%) of the volume of the hazardous materials stored or used on the site.
- k. <u>Noise</u> PWSFs shall not generate noise in excess of that permitted under the Town Noise Ordinance.
- 1. <u>Radio Frequency Radiation (RFR) Standards</u> All equipment proposed for a PWSF shall be fully compliant with the FCC Guidelines for Evaluating the Environmental Effects of Radio frequency Radiation (FCC Guidelines), under *Report and Order*, FCC 96-326, published on August 1, 1996, and all subsequent amendments.
- m. Federal and State Requirements All PWSFs must meet or exceed current standards and regulations of the FAA, FCC and any other agency of the federal or state government with the authority to regulate PWSFs. If such standards and regulations are changed, then the owners of the facilities governed by this ordinance shall bring such facilities into compliance with such revised standards and regulations within six (6) months of the effective date of such standards and regulations, unless a more stringent compliance schedule if mandated by the controlling agency. Failure to bring PWSFs into compliance with such revised standards and regulations shall constitute

- grounds for removal of the PWSF as abandoned, in accordance with Section 9 of this Article, at the owner(s) expense through the execution of the posted security.
- n. Building Code Safety Standards To ensure the structural integrity of PWSFs, the owner of the facility shall ensure that it is maintained in compliance with the standards contained in applicable local building codes and the applicable standards for PWSFs that are published by the Electronics Industries Association, as amended from time to time. If, upon inspection, the Town concludes that a PWSF fails to comply with such codes and standards and constitutes a danger to persons or property, then upon notice being provided to the owner of the PWSF, the owner shall have thirty (30) days to bring such PWSF into compliance with such standards. If the owner fails to bring such PWSF into compliance within 30 days, such action shall constitute an abandonment and grounds for the removal of the facility as abandoned, in accordance with Section 9 of this Article, at the owners(s) expense through execution of the posted security.
- o. <u>Balloon Test / Crane Test</u> The Planning Board may require a certified balloon test and/or crane test accurately simulating the height and location of the proposed PWSF. Public notice shall be given of the date and time of such test not less than 10 days prior thereto. The applicant shall provide photographs of such test from locations around the Town and within 20 miles from which the balloon(s) or crane is visible.
- p. <u>Migrating Bird Protection</u> The applicant shall submit a plan indicating methods that it shall use to mitigate adverse impacts on migrating bird populations.
- q. <u>Hold Harmless</u> The applicant shall submit an agreement to the Town to the effect that the Town will be held harmless for any extraordinary fire or safety events.

## 8. VERIFICATION, MONITORING AND MAINTENANCE

- a. <u>Verification</u> The Planning Board, at its discretion, may hire an expert of its choice to review applications. Such experts may include, but not be limited to Planning Experts, Technical Experts, Engineering Experts, Legal Experts, and Surveying Experts. All such expenses incurred shall be borne by the applicant.
- b. <u>Maintenance</u> The owner of the facility shall maintain the PWSF in good condition. Such maintenance shall include, but shall not be limited to, painting, structural integrity of the mount and security barrier, maintenance of the buffer areas, landscaping, and camouflage materials. The Planning Board may direct the owner to perform maintenance that it determines to be required.
- c. <u>Monitoring</u> The property owner and the owner of the PWSF shall agree that the Town and its appointed representative(s) may enter the subject property to obtain RFR measurements, noise measurements, and to perform maintenance and safety inspections at the expense of the applicant. In the case of taking RFR and or noise measurements, the Town may enter without any advance notice to either the PWSF

- owner or the property owner. In all other cases the Town shall provide reasonable written notice to the applicant and landowner and provide them the opportunity to accompany the Town representatives when the inspections are conducted
- d. Security for Removal Recognizing the hazardous situation presented by abandoned and unmonitored telecommunications facilities, the Planning Board shall set the form and amount of security that represents the cost for removal and disposal of abandoned telecommunications facilities in the event that a facility is abandoned and the facility owner is unwilling or unable to remove the facility in accordance with Section 9.2. The amount of the security shall be based upon the removal cost plus, fifteen percent (15%), provided by the applicant and certified by a professional civil engineer licensed in New Hampshire. The owner of the facility shall provide the Planning Board with a revised removal cost estimate and structural evaluation prepared by a professional civil engineer licensed in New Hampshire every five (5) years from the date of the Planning Board's approval of the site plan. If the cost has increased more than fifteen percent (15%) then the owner of the facility shall provide additional security in the amount of the increase.
- e. <u>FCC Compliance</u> -The applicant shall submit written proof that the proposed use and the facility comply with the FCC regulations on radio (RF) frequency exposure guidelines, and a propagation map showing the proposed radio frequency coverage.
- f. Environmental Compliance The applicant shall submit written proof that an evaluation has taken place, as well as the results of such evaluation, satisfying the requirements of the National Environmental Policy Act (NEPA) further referenced in applicable FCC rules. If an Environmental Assessment (EA) or an Environmental Impact Statement (EIS) is required under the FCC rules and NEPA, submission of the EA or EIS to the Town prior to the beginning of the federal 30 day comment period, and the Town process, shall become part of the application requirements.
- g. <u>Inventory of Existing Towers</u> Each applicant for a PWSF shall provide an inventory of its existing PWSFs that are within the jurisdiction of the Town and those within two miles of the border thereof, including specific information about the location, height, and design of the facility, as well as economic and technological feasibility for co-location on the inventoried towers. The Town may share such information with other applicants applying for approvals under this ordinance or other organizations seeking to locate PWSFs within the jurisdiction of the governing authority, provided, however, that the Town is not, by sharing such information, in any way representing or warranting that such sites are available or suitable.
- h. <u>Insurance</u> The applicant shall submit annually to the Office of Selectmen a Certificate of Insurance showing public liability insurance coverage of not less than \$1 million Combined Single Limit.
- i. <u>CMI/HIC Coverage</u> The applicant will provide information as to whether any of the wireless telecommunications carriers providing service to the Town use the system

known as cable micro-cell integrator/headend interface converter (CMI/HIC) which utilizes cable television lines and small transceivers mounted on utility poles to communicate with wireless telephones and whether there are any such carriers using CMI/HIC in the southwestern New Hampshire region.

- j. <u>Federal License</u> The applicant will provide with its application any copies of the federal license from the FCC proving that they, or their contracted client, are eligible to deploy their system under the Federal Telecommunications Act of 1996.
- k. <u>State Requirements</u> The applicant will provide written documentation that it is in full compliance with the State of New Hampshire requirements and regulations for PWSFs as are stated in HB 733 and any amendments thereof.

#### 9. ABANDONMENT OR DISCONTINUATION OF USE

a. <u>Notification</u> - Beginning 12 months after Planning Board approval and continuing on an annual basis thereafter, the owner of a PWSF shall provide the Planning Board with written, signed certification that the PWSF is being used to provide the citizens of the Town with Personal Wireless Services as defined. Failure to comply with this requirement shall constitute an admission that the PWSF is not in use and has been abandoned.

At such time that the owner plans to abandon or discontinue operation of a PWSF, the owner will notify the Town by certified U.S. mail of the proposed date of abandonment or discontinuation of operations. Such notice shall be given no less than thirty (30) days prior to abandonment or discontinuation of operations. In the event that the owner fails to give such notice, the PWSF shall be considered abandoned upon such discontinuation of operations.

- b. <u>Removal</u> Upon abandonment or discontinuation of use, the owner of the facility shall physically remove the PWSF within ninety (90) days from the date of abandonment or discontinuation of use. "Physically remove" shall include, but not be limited to:
  - (1) Removal of antennas, mount, equipment shelters and security barriers from the subject property.
  - (2) Proper disposal of the waste materials from the site in accordance with local and state solid waste disposal regulations.
  - (3) Restoring the location of the PWSF to its natural condition, except that any landscaping and grading shall remain in the after-condition.
- c. Failure to Remove If the owner of the facility does not remove the facility upon the Planning Board's order, then the Board of Selectmen shall, after holding a public hearing with notice to the owner and abutters, issue a declaration of abandonment. The owner of the facility shall dismantle and remove the facility within ninety (90) days of receipt of the declaration of abandonment by the Board of Selectmen. If the

- abandoned facility is not removed within ninety (90) days, the Town may execute the security to pay for this action.
- d. Failure to Maintain If the owner of the facility fails to maintain the facility in accordance with the directions of the Planning Board pursuant to Section 8.2, then the Board of Selectmen shall, after holding a public hearing with notice to the owner and abutters, issue a declaration of abandonment. The owner of the facility shall dismantle and remove the facility within ninety (90) days of receipt of the declaration of abandonment by the Board of Selectmen. If the abandoned facility is not removed within ninety (90) days, the Town may execute the security to pay for this action

#### 10. TIMING OF OPERATION:

- a. Operation of a PWSF shall commence no later than nine (9) months from the date the application was approved. If the PWSF is not operating and providing the citizens of the Town with Personal Wireless Services, as defined, within this time period the Planning Board, at its discretion, may revoke its approval.
- b. If Planning Board approval is revoked and construction has begun, the PWSF shall be considered to be abandoned.

Updated 4/05/10

# ARTICLE XIV-C OPEN SPACE RESIDENTIAL DEVELOPMENT (OSRD) (Adopted March 11, 2008)

A. AUTHORITY: The Town of Antrim hereby adopts this ordinance pursuant to the authority granted under RSA 674:16, in particular RSA 674:16, II relative to innovative land use controls (RSA 674:21), in order to protect the public health, safety, and general welfare. The Planning Board may adopt additional regulations in order to effectively implement this ordinance.

- B. PURPOSE: The purposes of Open Space Residential Development (OSRD) are to encourage flexibility in the design of residential land use; promote the most efficient use of land in harmony with its natural features; provide reasonable opportunities for housing for all Antrim residents while at the same time maintain a rural density compatible with the character of Antrim; discourage development sprawl; preserve open space, agricultural land, tree cover, scenic vistas and wildlife habitats; and preserve undeveloped frontage along existing roads; and facilitate the economical and efficient provision of common utilities. These purposes are considered to be consistent with the Vision for Antrim as stated in the Master Plan.
- C. BACKGROUND: Under the OSRD approach, the community, Planning Board, and Planning Staff works with the developer to fit the development into the landscape in a way that maximizes the protection of important natural and cultural amenities on the site and maintains the character of the community. The OSRD approach supplements efforts to protect whole parcels through outright purchase or conservation easement. As housing demand increases in NH, conservation easements or the outright purchase of land are proving to be increasingly costly and therefore communities are pursuing a variety of ways to manage growth, protect important resources, and maintain community character.
- D. BENEFITS: The Conservation Subdivision provides numerous economic, environmental, and social benefits to a community. Some of these benefits include:
  - Reducing the area of land over which homes will be built can reduce the cost of developing the lots, which in some cases can translate to lower housing prices.
  - Future service costs for public infrastructure, such as roads, sewers and water lines, are reduced because roads and water/sewer lines can be shorter within an OSRD.
  - Travel distances are reduced for school buses, refuse trucks, snow plow and other service vehicles.
  - Property values within OSRDs can appreciate faster than properties in conventional subdivisions due to the added amenities provided by the adjacent open space.
  - The availability of open space can improve the quality of life in a community.

- OSRDs help communities preserve open space, including important and unique natural and cultural features, such as archeological or historical sites and resources.
- These subdivisions generally create less impervious surface, thus reducing runoff to local water bodies, such as rivers and streams.
- The open space can provide a buffer to protect water bodies and other natural areas, lowering the impact that development has on fragile natural features.
- The open space can be linked to other open space developments or protected areas to create a larger network of protected areas.
- The clustering of houses can encourage more walking and more frequent interaction with ones' neighbors, fostering a stronger sense of community.
- E. DEFINITIONS: The following definitions apply specifically to Open Space Residential Development. Definitions in the Antrim Zoning Ordinance, Subdivision Regulations, and Site Plan Review Regulations also apply where pertinent.
- (1) BUFFER Land area maintained in either a natural or landscaped state and used to visibly separate or screen one use from another or to minimize potentially negative impacts on surrounding areas (e.g., shield or block noise, light or other nuisances, reduce water pollution). Buffer areas may include such things as fences or berms as well as shrubs and trees.
- (2) BUILDABLE LOT The smallest lot area established by the zoning ordinance on which a use or structure may be located in a particular district.
- (3) BUILDING ENVELOPE Area within which clearing, grading, lawns, pavement and buildings will be located.
- (4) COMMON LEACHING SYSTEM A system for the collection and processing via leach fields, the effluent from more than two septic tanks, including all of the pipes, valves and other equipment, land and easements necessary for operating such a system. All of the leaching equipment will be in a single common ownership, though the septic tanks may not.
- (5) CONSERVATION EASEMENT A permanent legal restriction against future development and other activities as specified in the conservation easement deed. An easement may be worded to permit or restrict public access, allow or disallow recreational uses, allow or disallow other uses, such as limited development, agriculture, or forestry. Easements are tied to the title of the land, regardless of subsequent ownership.

- (6) CONSTRUCTION PLAN The maps or drawings accompanying a subdivision plat and showing the specific location and design of improvements to be installed in the subdivision in accordance with the requirement of the Planning Board as a condition of the approval of the subdivision plat.
  - (7) DEED RESTRICTION See Restricted Covenant.
- (8) DEVELOPABLE LAND The land area of the total tract available for development after deducting wetlands, hydric soils, open water, slopes over 25%, existing easements, and all common improvements (including roads, sewer, and water).
- (9) FARM/ AGRICULTURE Any land, buildings, or structures on or in which agriculture and farming operations are carried out as the principal use, including all operations outlined in RSA 21:34:a II.
- (10) HOMEOWNERS ASSOCIATION -- A private nonprofit corporation, association, or other legal entity organized in accordance with state law which is established by the developer or the member individuals to manage and support the activities of the open space development. Membership in said association shall be mandatory for property owners. Individual owners share common interests in open space and/or facilities and are in charge of preserving, managing and maintaining the common property, and enforcing certain covenants and restrictions. Articles of Association or Incorporation or any amendments thereto must be acceptable to the Planning Board and approved by Town Counsel.
- (11) IMPROVEMENT Refers to site grading, street work and utilities, including water, sewer, electric, gas and stormwater to be installed or agreed to be installed by the subdivider on land to be used for public or private streets, and easements or other purposes as are necessary for the general use of a lot.
- (12) OPEN SPACE, COMMON Land within or related to a development, not individually owned or dedicated for public use, which is designed and intended for the common use or enjoyment of the residents of the development and/or the town and may include such complementary structures and improvements as are necessary, appropriate and approved by the Planning Board.
- (13) OPEN SPACE RESIDENTIAL DEVELOPMENT (OSRD) An alternate form of residential subdivision that, instead of subdividing an entire tract into lots of conventional size, encourages and facilitates the maximization of protected open space by allowing housing units to be grouped on sites or lots with dimensions, frontages and setbacks reduced from conventional sizes. Also referred to as a CONSERVATION SUBDIVISION.
- (14) RESTRICTED COVENANT A restriction on the use of land usually set forth in the deed for the property.

- (15) SKETCH PLAN A preparatory sketch to the preliminary subdivision plat layout to enable the subdivider to save time and expense in reaching agreement with the Planning Board as to the form of the plat and the objectives of these regulations.
- (16) TRACT An area, parcel, site, piece of land, or property which is the subject of development proposal and application.
- F. DEVELOPMENT DESIGN CRITERIA: When considering any OSRD project, the Planning Board shall give particular attention to the following criteria, which address not only physical design standards but the cumulative effect of the proposal on the land in question, the neighborhood, and the town.
- (1) The proposed development will be consistent with, and comply with, the general purpose, goals, objectives, standards and provisions of the Antrim Master Plan.
- (2) The individual lots, buildings, streets and parking areas shall be designed and situated as to minimize alteration of the natural, cultural and/or historic site features, and will take those features into account in the placement of all structures.
- (3) The suitability of all common open space shall be determined by the size, shape, topography and location for the proposed purpose, and shall be accessible to all intended users.

### G. GENERAL REQUIREMENTS:

- (1) Location and Mandatory Requirements. Open Space Residential Development shall be permitted in all zoning districts. However, the Planning Board reserves the right to disapprove or limit a proposal based on issues such as road conditions or infrastructure, for example.
- (2) Permitted Uses. Open Space Residential Development is limited to residential development, uses accessory thereto, and any incidental recreational uses as approved by the Planning Board.
- (3) Tract Area. The minimum tract area for Open Space Residential Development shall be at least fifteen (15) acres.
- (4) Allowable Density. The maximum number of dwellings shall be determined by developing a yield plan which represents a conventional subdivision design plan, conforming with and satisfying all requirements of the Town of Antrim Zoning Ordinances and the Town of Antrim Subdivision and Site Plan Review Regulations. Density shall not exceed what would be allowed in the district(s) under a conventional subdivision, and only developable land can be calculated in determining density. For the purposes of this section, the minimum lot size applies to single-family dwellings, duplexes and multi-family buildings containing not more than six (6) dwelling units.

- (5) Allowable Lot and Yard Requirements. The Planning Board may, but is not required to, reduce conventional lot sizes, frontages, and setbacks for developments that meet the criteria outlined in Paragraph C above. In determining the extent to which these controls may be reduced, the Planning Board shall consider the purposes as outlined in Paragraph A and the Vision and Recommendations of relevant sections of the Antrim Master Plan.
  - (a) The minimum lot size for individual building lots within an Open Space Residential Development project shall be determined by the Planning Board and negotiated between the Board and the applicant.
  - (b) Consideration shall be given to flexibility in site design and the preservation of open space; however, in no case shall the minimum lot size per dwelling be less than 25% of the required area for a lot in a conventional subdivision.
  - (c) All OSRD plans are required to identify the 'building envelope' for each individual building lot within an OSRD, demonstrating that the proposed lot can accommodate all planned and potential future development.
- (6) Frontage and Setback Requirements. The following dimensional standards are intended to create a sense of place, or neighborhood a "pedestrian friendly" space, allowing opportunities for children to play and residents to gather in the proximity of the home.

### (a) Tract Dimensions.

- [1] Frontage. There is no minimum frontage requirement from which the development gains access but the tract must have existing frontage on or be accessed from a town- or state-maintained road in order to be developed into an OSRD. The Planning Board reserves the right to require additional frontage to secure appropriate buffering, depending upon adjacent land uses.
- [2] Setbacks. No building shall be closer than fifty (50) feet to the perimeter of the tract.

# (b) Internal Dimensions.

- [1] Frontage. Individual lots within the development shall front only on internal roads. The amount of frontage shall be determined by the Planning Board in order to encourage flexibility in site design. The Planning Board reserves the right to require appropriate separation between driveways.
- [2] Setbacks. Front, side, and rear setbacks for individual lots within the development may be modified, as determined by the Planning

Board; in no case, however, shall buildings be closer than thirty (30) feet from one another.

- (7) Landscape Buffer. A buffer area of at least fifty (50) feet from the perimeter of the tract measured inward shall be provided. The natural vegetation shall be retained or, if required, vegetation of a type and amount as deemed appropriate by the Planning Board shall be planted and maintained. No dwelling, accessory structure, street or parking area shall be permitted within the designated buffer area. Streets that serve as access to the development may cross the buffer.
- (8) Water and Septic Systems. The design and construction of all water systems and either individual or common septic systems must be approved by the Antrim Department of Public Works and the State of New Hampshire Department of Environmental Services. Proposals will be evaluated based on the potential risks in the event of a system failure. Septic systems may not be located in the common open space, unless it can be demonstrated that there will be no detrimental impact on the utility and purpose of the common open space. A backup system, however, may be placed within the common open space.

## (9) Streets and Walkways.

- (a) All interior streets shall be designed and constructed in accordance with the Town of Antrim Road Standards. Interior connecting roads and road easements linking to adjacent properties shall be utilized where appropriate. Dead end streets and cul-de-sacs are discouraged. In the interests of encouraging a sense of neighborhood place and scale, road width may be negotiated, but not at the expense of public safety. The Planning Board may require special safety measures, such as posted reduced speed limits, speed barriers, or other features that encourage safe use of any proposed roadway.
- (b) In the design and placement of walkways and sidewalks, the Planning Board shall consider pedestrian safety and the creation of a sense of neighborhood and community.

#### H. COMMON OPEN SPACE:

(1) The amount of common open space in the development shall be the amount saved by reduction in lot sizes; except that at least 40% of the total tract shall be designated as permanent common open space in the Residential, Village Business, and Highway Business Districts; at least 50% of the total tract shall be designated as permanent common open space in the Rural District; and at least 60% of the total tract shall be designated as permanent common open space in the Rural Conservation and Lakefront Residential Districts. Land designated as common open space may not be further subdivided. The area designated for roadways may not be included in the calculation for common open space.

- (2) Common open space may include areas of water; it may not consist principally of land difficult to utilize. The minimum required common open space shall not consist of more than 50% of undevelopable land.
- (3) The area, configuration, and location of designated open space shall be as approved by the Planning Board. All areas of open space do not necessarily need to be contiguous, but consideration shall be given to connections between non-contiguous areas, as well as accessibility by all residents of the development.
- (4) The common open space may be used for the purposes of recreation, public easement, open space, conservation or agriculture, as approved by the Planning Board. During the review process consideration will always be given to abutting land uses. Any future change in such designated use must be approved by the Planning Board.
- I. HOMEOWNER'S ASSOCIATION: A homeowner's association shall be formed to manage the common lands, as applicable, and infrastructure facilities of the development, including water and septic systems, maintenance of roads, landscaping, lighting, signage, structures, etc.

#### J. OPEN SPACE OWNERSHIP AND MANAGEMENT:

- (1) The Common Open Space shall be held, managed and maintained by the developer until it is owned and maintained in one or more of the following ways, subject to approval by the Planning Board:
  - (a) In common by a homeowners association. If an association is formed to own and maintain the common open space, it may not be dissolved without the consent of the Planning Board.
  - (b) By the Town of Antrim, which may, if approved by the voters at Town Meeting, accept dedication of any portion of the common open space for perpetual public use and maintenance.
  - (c) By a bona fide conservation trust registered in the State of New Hampshire or other suitable organization.
- (2) All common open space and facilities shall be permanently protected by covenants, easements, and/or restrictions running with the land, which must be approved by the Planning Board and Town Counsel before conveyance to the land owner(s).
- (3) Documents pertaining to Open Space Residential Development shall be recorded with the approved Plat.
- (4) The persons or entities identified as having the rights of ownership over the common open space shall be responsible for its continued upkeep and proper maintenance.

(5) The common open space in an approved development is considered to be part of the residential use of the development and shall not be considered to be eligible for any current use taxation assessments under RSA 79-A, except where such use consists of actively operated farmland.

#### K. REVIEW PROCESS:

- (1) All proposals for OSRD are subject to subdivision approval. Preliminary design review with the Planning Board is highly recommended for all OSRDs (as are all major subdivisions) before any formal application or final approvals are sought. In addition, relevant sections of the Site Plan Review Regulations will be applied, including but not limited to issues around traffic, signage, lighting, etc.
- (2) Although OSRD projects may be subdivided and developed in phases, no incremental approvals will be granted. The entire tract to be considered for development must be presented as a whole so that the Planning Board may consider the entirety of the project.
- 3) It is the intent of this section to authorize the Planning Board to modify or waive any portion(s) of the requirements of this ordinance in such cases where, in the opinion of the Planning Board, strict conformity would pose an unnecessary hardship to the applicant and such modification and/ or waiver would not be contrary to the spirit and intent of this ordinance.

Updated 3/20/08

# ARTICLE XV - OFF-STREET PARKING LOADING, AND UNLOADING REGULATIONS (Adopted March 14, 1989)

# A. General Regulations

- 1. Off-street parking, loading and unloading facilities shall be provided to lessen congestion in the streets. The facilities required herein shall be available throughout the hours of operation of the particular business or use for which such facilities are provided. As used herein, the term "parking space" includes either covered garage space or uncovered parking lot space located off or beyond the public right-of-way.
- 2. Each parking space shall have an area of not less than one hundred sixty-two (162) square feet (9'x18') whether inside or outside of a structure, for the temporary parking of automotive vehicles to be used exclusively as a parking stall for one automotive vehicle plus one hundred thirty- five (135) square feet used exclusively for turning and access to the parking stall. This latter provision (135 square feet of turning area) shall not apply to single-family and two-family residences.
- 3. A garage or carport may be located wholly or partly inside the walls of the principal building, or attached to the outer walls. If separated from the principal building, the garage shall conform to all accessory building requirements. The garage may be constructed under a yard or court. The space above an underground garage shall be deemed to be part of the open space of the lot on which it is located.
- 4. Parking spaces may be located on a lot other than that containing the principal use with approval of the Zoning Board of Adjustment.
- 5. Surfacing: Any new or enlarged commercial, industrial or multi-family off-street parking area shall be graded for proper drainage and shall be surfaced so as to provide a durable and dustless surface, such as concrete, bituminous concrete, compacted gravel or compacted stone as designated by the Planning Board. The parking area shall be so arranged as to provide for orderly and safe parking of vehicles. All drainage must be so designed that it does not drain onto abutting properties unless a legal easement has been obtained.
- 6. Lighting: Any lighting used to illuminate an off-street parking area shall be arranged to reflect the light away from adjoining premises and public rights-of-way.
- 7. There shall be adequate provision for ingress and egress to all parking and loading spaces designed for use by employees, customers, delivery services, sales people

and/or the general public as approved by the Planning Board. Where a parking or loading area does not abut a public right-of-way or private alley or easement of access, there shall be provided an access drive of not less than twelve (12) feet in width per lane of traffic and not less than eighteen (18) feet in width in all cases where the access is to storage areas of loading and unloading spaces required hereunder.

- 8. Combined Spaces: When any lot contains two or more uses having different parking requirements, the parking requirements for each use shall apply to the extent of the use. Where it can be conclusively demonstrated that one or more such uses will be generating a demand for parking spaces primarily during periods when the other use or uses is not or are not in operation, the Planning Board may reduce the total parking spaces required for the use with the least requirement.
- 8. Multiple Uses in Single Structure: When two or more uses that require off-street parking spaces are located in a single structure, the separate parking requirements for each use shall be applied.
- 9. Reduction of Parking Spaces: The Zoning Board of Adjustment may authorize the reduction of the number and size of the off-street parking spaces as a Special Exception in cases where the applicant can justify a reduction and still provide adequate parking facilities to serve the proposed uses of the building and/or land.
- 11. Joint Facilities: Required parking spaces, open or enclosed, may be whether or not located on the same lot, provided that the number of required spaces in such joint facilities shall be not less than the total required for all such establishments.

# B. Parking Facilities Required

Off-street parking facilities shall be provided to lessen congestion in the streets. Any structure or building hereafter erected, converted, or enlarged for any of the following uses, or any open area hereafter used for commercial purposes, shall be provided with not less than the minimum spaces, as set forth below. Said spaces shall be readily accessible to the uses served thereby. Fractional numbers of parking spaces shall be increased to the next whole number. The final number and arrangement of parking spaces shall be subject to review and approval of the Planning Board in addition to provisions for ingress and egress.

## 1. <u>Residential Parking:</u>

- a. All residential units shall have two (2) parking spaces per unit. The spaces for one and two family residences need not be paved.
- b. Elderly Housing: The required number of parking spaces shall be based on one (1) space/unit times forty percent (40%) of the total units. Visitor parking spaces shall be provided on the basis of one (1) space for every four (4) dwelling units.

#### 2. Commercial Parking:

- a. Theaters, auditoriums, churches, schools, stadiums or any other places of public and private assembly: At least one (1) parking space for each three (3) seats provided for public and private assembly.
- b. Retail stores and other places for trade or business: One (1) parking space for each two hundred (200) square feet of gross floor area, exclusive of areas not used for sale or display of merchandise.
- c. Food markets and grocery stores: One (1) parking space for each one hundred (100) square feet of floor area, exclusive of areas not used for sale or display of merchandise.
- d. Restaurants, tearooms and cafeterias: One (1) parking space for each fifty (50) feet of floor area for public use.
- e. Bowling alleys: Five (5) parking spaces for each alley.
- f. Office buildings: At least one (1) parking space for each three hundred and fifty (350) square feet of floor area or fraction thereof.
- g. Public garages, automobile and gasoline service stations: At least one (1) parking space for each three hundred (300) square feet of floor area, or fraction thereof devoted to repair or service facilities, and one (1) parking space for each employee on the largest shift. This shall be in addition to space allocated for the normal storage of motor vehicles. No parking shall be permitted on the public right-of-way.
- h. Hospitals and sanitariums: At least one (1) parking space for each three (3) beds. Such spaces shall be in addition to those necessary for doctors, administrative personnel and other regular employees. One (1) parking space shall be provided for each employee on the largest shift.
- i. Drive-in restaurants: Provisions for parking for drive-in facilities must meet with the approval of the Planning Board and no parking on the public right-of-way shall be permitted.
- j. Dance halls, roller rinks, clubs, lodges and other similar places: At least one (1) parking space for each two hundred (200) square feet of floor area.
- k. Swimming pools: At least one (1) parking space for each three (3) persons for whom facilities for dressing are provided; or at least one (1) parking space for every twelve (12) square feet of water surface, including areas for swimming, wading and diving, whichever requirement is greater.
- 1. Laundromats: One (1) space for every three (3) washers and dryers.

- m. Other commercial buildings: At least one (1) parking space for each four hundred (400) square feet of floor area, or fraction thereof, except when otherwise authorized as a Special Exception consistent with the principles set forth herein for comparable buildings.
- n. Open areas used for commercial purposes:
  - (1) Golf driving range: At least one parking space for each tee provided.
  - (2) Miniature golf: At least one parking space for each tee.
  - (3) Other open areas: At least one parking space for each two thousand (2000) square feet or fraction thereof.
- o. Mortuaries, funeral homes and undertaking establishments: At least one (1) parking space for each employee and two (2) spaces for the owner/operator plus five (5) spaces for each funeral parlor. Such space shall be in addition to the service area for equipment such as hearses, ambulances, limousines, etc.
- p. Home occupations or home-based businesses: At least two (2) parking spaces for the residence, one (1) parking space for each nonresident employee and two (2) parking spaces for patron use.
- q No off-street parking space or area shall be located or arranged so as to permit or cause any vehicle to be backed out on to any public street or highway, except in the case of single-family detached dwelling units.
- r. Shopping centers: Not less than three (3) square feet of automobile parking space, exclusive of driveways and pedestrian walks, shall be provided for each square foot of floor area devoted to selling, display and/or patron use.

# 3. <u>Industrial parking</u>:

- a. These regulations shall apply to industrial expansion and industrial installations erected after the effective date of this Ordinance. Off-street parking shall be provided on the premises in accordance with the following schedule:
- b. Industrial and manufacturing establishments: One parking space per employee as calculated from the maximum working shift or overlapping shifts, whichever is greater. For each twenty-five (25) employees, there shall be at least one additional parking space for visitors.

# C. <u>Loading and Unloading Space</u>

Off-Street Loading Requirements: Off-street loading berths, open or enclosed, are permitted accessory uses to any use (except one and two family residences) subject to the following provisions:

- 1. Uses for which required: Accessory off-street loading berths shall be provided for any use specified below. Any land that is developed as a unit under single ownership and control shall be considered a single lot for the purpose of these minimum loading requirements:
  - a. For a public library, museum, or similar quasi-public institution, or governmental building, community center, hospital or sanitarium, nursing or convalescent home, institution for children or the aged, or school with floor area of ten thousand (10,000) square feet, one (1) berth. For each additional twenty-five thousand (25,000) square feet or fraction thereof, one additional berth.
  - b. For buildings with professional, governmental or business offices, or laboratory establishments, with floor area of ten thousand to twenty-five thousand (10,000 to 25,000) square feet or fraction thereof up to one hundred thousand (100,000) square feet, one berth. For each additional fifty thousand (50,000) square feet or fraction thereof, one additional berth.
  - c. For buildings with offices and retail sales and service establishments, one berth for eight thousand to twenty-five thousand (8,000 to 25,000) square feet of floor area, and one additional berth for each additional twenty-five thousand (25,000) square feet of floor area or fraction thereof so used.
  - d. For undertakers and funeral homes, one berth for each chapel. Such berths shall be at least ten (10) feet wide, twenty (20) feet long, and fourteen (14) feet high.
  - e. For hotels, motels and resorts, one berth for each twenty five thousand (25,000) square feet of floor area.
  - f. For manufacturing, wholesale and storage uses and for dry-cleaning and rug cleaning establishments and laundries, one berth for five thousand to ten thousand (5,000 to 10,000) square feet of floor area in such use, and one additional berth for each additional twenty thousand (20,000) square feet of floor area or fraction thereof so used.
- 2. Size of spaces: Each required loading berth shall be at least twelve (12) feet wide, forty-five (45) feet long, and fourteen (14) feet high.

3. Location and access: Unobstructed access, at least ten (10) feet wide, to and from a street shall be provided. Such access may be combined with access to a parking lot. All permitted or required loading berths shall be on the same lot as the use to which they are accessory. No entrance or exit for any off-street parking area shall be located within fifty feet (50) feet of any street intersection. No off-street loading berth shall be located in any front yard. Required off-street parking space shall not be used for loading/unloading purposes except during hours when business operations are suspended.

# D. Access to Off-street Parking and Loading Areas

Access to and from all off-street parking. loading and vehicle service areas along public right-ofways shall consist of well defined separate or common entrances and exits and shall comply with the following provisions:

- 1. Access drives shall not open upon the public right-of-way:
  - a. Within fifty (50) feet of the nearest right-of-way line of any intersecting public street or highway in residential zones, and seventy-five (75) feet from the nearest public right-of-way for commercial and manufacturing uses.
  - b. Where the sight distance in either direction along the public thoroughfare would be less than three hundred (300) feet when the posted speed limit exceeds thirty five (35) miles per hour; however, when the posted speed limit is thirty five (35) miles per hour or less, the sight distance requirement may be reduced to two hundred (200) feet.
- 2. All access drives entering onto a state highway shall not be approved by the Planning Board unless and until a State Curb Cut Permit and/or Highway Occupancy Permit has been approved and presented. Moreover, no zoning permit shall be issued for new construction where State permits are required until such permits have been approved and presented.

# E. Parking and Loading Setbacks

All non-residential parking and loading areas and parallel circulation and service lanes shall be separated from the right-of-way of a public thoroughfare or adjoining property line by a planting strip at least ten (10) feet in depth, unless adjoining owners mutually agree to common facilities subject to greater setbacks as may be required elsewhere in this ordinance

## F. Large Parking Areas

In parking areas of one-half (1/2) acre or more, at least five percent of the total parking area shall be devoted to landscaping.

# G. Handicapped Parking Provisions

Special, signed parking spaces for handicapped persons shall be provided at all residential, commercial, industrial and public and semi-public facilities where twenty-five (25) or more parking spaces are required. Handicapped parking spaces shall be provided at the ratio of one (1) handicapped parking space for every twenty-five (25) regular parking spaces or fraction thereof. The handicapped parking space shall have a minimum stall width of twelve (12) feet. Such spaces shall be clearly marked by a permanent sign indicating that the space(s) is (are) reserved for handicapped persons. Handicapped parking spaces shall be given locational preference within the parking area and with respect to building entrances; i.e. they shall be located as conveniently as possible to principle entrances.

Updated 12/2/03

# ARTICLE XVI - NON-CONFORMING USES, STRUCTURES AND LOTS (Adopted March 14, 1989)

### A. Intent and Standards

Within the districts established by this Ordinance or amendments that may later be adopted, there may exist lots, structures and uses of land and structures which were lawful before this Ordinance was passed or amended, but which would be prohibited under the terms of this Ordinance or future amendments.

It is the intent of this Ordinance to permit non-conformities to continue until they are removed. Such uses are declared by this Ordinance to be incompatible with permitted uses in the districts involved. Non-conformities may be enlarged and expanded as determined by the Zoning Board of Adjustment.

A non-conforming use of a structure, a non-conforming use of land, or non-conforming use of a structure and land shall not be extended or enlarged after passage of this Ordinance by:

- 1. The addition of other uses, if such additions are of a nature which would be prohibited generally in the district.
- 2. Attachment of additional signs to a building.
- 3. The placement of additional signs or display devices on the land outside the building.

Nothing in this Ordinance shall be deemed to require a change in the plans, construction, or designated use of any building on which actual construction was lawfully begun prior to the effective date of adoption or amendment to this Ordinance and upon which actual building construction has been continuously carried on. <u>Actual construction</u> is defined to include the placing of construction materials in permanent position and fastened in a permanent manner, and demolition, elimination, and removal of an existing structure in connection with such construction, provided that the actual construction work shall be continuously carried on until the completion of the building involved.

# B. Non-Conforming Uses of Land

A pre-existing lot of record (as defined in Article III) which meets all requirements of the Zoning Ordinance except for lot size and frontage may be used for any permitted uses in the district. Where the lawful use of land exists that is no longer permissible under the terms of this Ordinance as enacted or amended, such use may be continued, subject to the following provisions:

1. No such non-conforming use shall be expanded, occupy a greater area of land than was occupied at the effective date of this Ordinance, except as specified by Article XIX.B.3 (Variance Provisions) of this Ordinance.

- 2. No such non-conforming use shall be moved to any other portion of the lot occupied by such use at the effective date of this Ordinance.
- 3. If any such non-conforming use of land ceases for a period of more than twelve (12) consecutive months, any subsequent uses of such land shall conform to the regulations for the district in which such land is located.

# C. Non-Conforming Structures

Where a lawful structure exists that could not be built under the terms of this Ordinance, such structure may be continued so long as it remains otherwise lawful, subject to the following provisions:

1. An existing structure which is non-conforming to this Ordinance, or that section or part of the structure which is determined to be non-conforming to this Ordinance, may be enlarged or extended upon granting of a Variance by the Zoning Board of Adjustment.

Where only a section or part of a structure is determined to be non-conforming, the remainder of the structure may be enlarged, extended, reconstructed or altered without a Variance if that change is determined to be conforming to this Ordinance.

- 2. Should such structure be destroyed by any means, it may be rebuilt provided the use and intensity of use is no more objectionable or no greater than existed prior to destruction. Application for permit to rebuild a nonconforming structure shall be filed within twelve (12) months of the date of destruction; otherwise it shall not be reconstructed except in conformity with the provisions of this Ordinance unless a Variance is granted by the Zoning Board of Adjustment.
- 3. Should such structure be moved for any reason, it shall thereafter conform to the regulations for the district in which it is located after it is moved.

## D. <u>Non-Conforming Uses of Structures</u>

If a lawful use of a structure or of a structure and premises in combination exists that would not be allowed in the district, the lawful use may be continued subject to the following provisions:

- 1. An existing structure devoted to a use not permitted in the district in which it is located may be enlarged, extended, constructed, reconstructed, or structurally altered upon granting of a Variance by the Zoning Board of Adjustment.
- 2. Any non-conforming use may be extended throughout any parts of a building, but no such use shall be extended to occupy any land outside such building.

- 3. If no structural alterations are made, any nonconforming use of a structure, or structure and premises, may be changed to another non-conforming use provided that the Zoning Board of Adjustment shall find that the proposed use is equally or more appropriate to the district than the existing non-conforming use. In permitting such change, the Zoning Board of Adjustment may require additional conditions and safeguards.
- 4. Once a non-conforming use is superseded by a permitted use, the non-conforming use shall not be resumed.
- 5. When a non-conforming use of a structure, or structure and premise in combination, is discontinued or abandoned for twelve (12) consecutive months, it shall not be used except in conformance with the regulations of the district in which it is located.
- 6. Where non-conforming use status applied to a structure and premises in combination, removal or destruction of the structure shall eliminate the non-conforming status.

# E. Repairs and Maintenance

On any building, devoted in whole or in part to any nonconforming use, work may be done on ordinary repairs, or on repair or replacement of non-bearing walls, fixtures, wiring or plumbing without the requirement of a building permit.

Nothing in this Ordinance shall be deemed to prevent the strengthening or restoring to a safe condition of any building or part thereof declared to be unsafe by any official charged with protecting the public safety, upon order of such official.

# F. Uses Granted Under Special Exception Provisions

Any use for which a Special Exception is granted shall be deemed a conforming use until it is discontinued or unless the use is changed to a permitted use.

Updated 12/2/03

#### ARTICLE XVII - SIGN ORDINANCE

(Adopted March 9, 1993 and Amended March 11, 2008, Amended March 9, 2010)

# A. <u>Purpose and Intent</u>

The purposes of this section are to protect and improve the community appearance and aesthetics and to protect the health, safety, and welfare of its citizens without inhibiting the vitality of the local business and organizations for whom adequate signage is of high importance. This section recognizes that establishments need identification and the public needs direction. This section aims to encourage the use of street graphics which are compatible with community characters, are legible and clear, and maintained in good repair. (Added March 9, 2010)

## B. Definitions

The following words and phrases, when used in this Ordinance, shall have the meaning given in this section:

- 1. <u>Sign</u>: A sign is any structure, device, light or natural object including the ground itself or any part thereof or any device attached thereto, or painted or represented thereon, which shall be used to identify, advertise, or attract attention to any object, product, place, activity, person, institution, organization, firm, group, commodity, profession, enterprise, industry, or business, or which shall display or include any letter, word, model, number, banner, flag, pennant, insignia, device or representation used as in announcement, direction or advertisement, and which is intended to be seen from off the premises or from a parking lot. The word sign shall not include the structure which supports the sign face but only the sign face itself. The word sign shall not include signs which are affixed to the inside of windows and glass doors of enclosed buildings except for illuminated signs.
- 2. <u>Free Standing Sign</u>: A sign supported by one or more uprights, poles, or braces placed in or upon the ground.
- 3. <u>Projecting Sign</u>: A sign which projects from, and is supported by a wall, porch of any other part of a building.
- 4. <u>Wall Sign</u>: A sign which is attached directly to, or painted upon a building wall and which does not extend more than ten (10) inches therefrom, nor extend above the roof line.
- 5. Roof Sign: Any sign erected and maintained upon or above the roof of any building.
- 6. Permanent Sign: Any sign which is not a temporary sign.

- 7. <u>Temporary Sign</u>: A sign constructed of plastic or plastic-like material, cloth, canvas, fabric, wood, paper, or other similar material with or without a structural frame and intended for a limited display. (Amended March 11, 2008)
- 8. <u>Illuminated Sign</u>: A sign that provides artificial light directly or through any transparent or translucent materials, from a source of light connected with such sign or a sign illuminated by a light focused upon or directed chiefly at the surface of the sign.
- 9. <u>Premises</u>: The area occupied by a business or other public enterprise. When more than one business occupies a single building or lot, each business area shall be considered a separate premise.
- 10. <u>Off-Premises Advertising Sign</u>: A sign which directs attention to a business, commodity, service or entertainment conducted, sold or offered at a location other than the premises on which the sign is located.
- 11. <u>Portable Signs</u>: Signs that are placed, erected or constructed on any movable or portable base, sled, trailer, vehicle, stand or device of any type where the principal use of such base, sled, trailer, vehicle, stand or device is for the purpose of displaying a sign face which is capable of being moved or transported from one location to another.
- 12. <u>Sign Area</u>: Sign area is the total area of the sign face including any framing surrounding the face. The area of the supports, posts, poles and braces or other supporting structure shall not be included as part of the sign area. On dual-faced signs only the area of one sign face (the largest face) shall be used in calculating the total sign area. When individual letters are mounted separately on the surface of a building wall, the spaces between the letters shall be included in calculating the area of the sign. When signs are constructed of separate parts, such as separate boards attached to a post or hung together by hooks, the space between the boards shall be included in calculating the total sign area.

# C. Signs Prohibited in All Districts

The following signs shall not be permitted, erected or maintained in any district, notwithstanding anything else contained in the Ordinance or elsewhere.

1. Signs which incorporate in any manner any flashing or moving illumination or with illumination which varies in intensity or which varies in color and signs which have any visible moving parts, visible revolving parts, or visible mechanical movement of any description, or other apparent visible movement achieved by electric pulsation or by actions of normal wind current, except when not visible from motor vehicles traveling on public roadways. Hanging signs which simply swing in the wind, clock and time and temperature signs and barber poles may be exempted provided they comply with all other provisions of the Ordinance. Time, date and temperature signs may include devices indicating digital time and temperature, but shall not change in any interval which indicates flashing.

- 2. Light sources which cast light on any sign shall be shielded by opaque material so that the bulbs, floodlights or tubes are not visible off the property on which the sign is located.
- 3. Any sign or sign structure which constitutes a hazard to public safety or health.
- 4. Signs, which by reason of size, location, content, coloring, or manner of illumination, obstruct the vision of drivers or obstruct or detract from the visibility or effectiveness of any traffic sign or control device on public streets and roads.
- 5. Any sign which obstructs free ingress to or egress from a fire escape, door, window or other required exit way.
- 6. Signs on public property or public rights-of-way, unless erected by a governmental body, or unless required to be so located by order of a governmental body. No sign located on public property or a public right-of-way shall bear any commercial advertising or announcement.
- 7. String lights or bare bulb illumination, other than temporary holiday decorations, which are unshielded from view from off the property on which they are located.
- 8. Flame as a source of illumination.
- 9. Oversized pennants, banners, spinners and streamers or balloons except for occasions such as grand openings and then only with special written permission of the Selectmen. Use shall be limited to a fifteen (15) day period and shall not be erected again for a period of thirty (30) days thereafter. This does not include banners containing the word "open" or some other salutation and less than fifteen (15) square feet in size which will be permitted at any time that the business is open.
- 10. No portion of any projecting sign shall be less than eight (8) feet above grade level.
- 11. No projecting sign shall have a vertical dimension greater than six (6) feet.
- 12. No sign, or any part thereof, including braces, supports, or light shall exceed a height of twenty-five (25) feet except by Special Exception. Height shall be measured from grade level directly below the face of the sign to the highest part of the sign.
- 13. No sign over nine (9) square feet will be permitted off the premises of the business, public enterprise, service or household it describes.

### D. Signs Permitted in All Districts Without Permit

1. Any sign six (6) square feet or under in area.

- 2. Real estate signs (for sale or for rent), under nine (9) square feet in area on the premises to be sold or rented. Such signs are not to be illuminated and shall be removed promptly when the property is sold or rented.
- 3. Temporary holiday decorations and lights unless determined by the Selectmen to constitute a hazard to public safety.

# E. Signs Permitted with Permit from the Building Inspector

- 1. Signs must be attractive and in keeping with the neighborhood.
- 2. Signs shall not be placed within fifteen (15) feet of side and rear lot lines.
- 3. All signs shall conform with all provisions of Section B of this Article (Signs Prohibited in All Districts).
- 4. Signs permitted in the Village Business District
  - a. Permanent signs sixteen (16) square feet and under.
  - b. One (1) common sign or directory sign, not to exceed twenty-five (25) square feet may be erected, using either the name of each of the businesses or an identifying common name (e.g. Antrim Plaza) or a combination of both.
  - c. No more than one (1) sign is permitted on a premise or no more than (3) signs are permitted on a lot except by Special Exception.
  - d. Only one freestanding sign is permitted on a lot except by Special Exception.

#### 5. Signs permitted in the Highway Business District

- a. Permanent signs twenty-five (25) square feet or under within the fifty (50) foot set back area.
- b. One (1) common sign or directory sign, not to exceed twenty-five (25) square feet may be erected, using either the name of each of the businesses or an identifying common name (e.g. Antrim Plaza) or a combination of both.
- c. Portable signs that conform to the same requirements as all other signs in the district in which they are to be used.
- d. No more than one (1) sign is permitted on a premise or no more than (3) signs are permitted on a lot except by Special Exception.
- e. Only one free-standing sign is permitted on a lot except by Special Exception.

6. Applications for sign must be co-signed by both the business owner and the property owner.

# F. Signs Permitted as Special Exceptions

- 1. Oversized signs in the Village Business and Highway Business Districts.
- 2. Additional signs in any district.
- 3. Roof signs.
- 4. Any sign which exceeds a height of twenty-five (25) feet.
- 5. Window signs that are brightly lighted from the rear.
- 6. Neon or similar type signs which are constructed of formed glass or similar tubing that is filled with a gas or vapor and where the discharge of electricity causes luminosity of the enclosed gas or vapor. A distinguishing characteristic of such signs is that the tubing is bent and/or formed into lettering and conveys a name, wording, trademark, logo, etc., and identifies a place of business, product, service etc.

# G. Additional Sign Requirements

- 1. Wall signs shall be subject to the same requirements as all other signs in the district in which they are located and including:
  - a. No wall sign shall extend above the top of the wall upon which it is mounted.
  - b. No wall sign, or any part thereof, shall project more than ten (10) inches from the wall upon which it is mounted.
  - c. No wall sign shall extend beyond the left and right extremities of the wall to which it is mounted.
- 2. Projecting signs: In addition to the general provisions of this Ordinance the following regulations shall apply to all projecting signs.

No projecting sign shall project more than five (5) feet beyond the wall, porch or edge of the building in the direction of the street, nor shall any portion of the projecting sign be closer than two (2) feet to the face of the street curb or curb line.

## H. <u>Non-Conforming Signs</u>

1. All signs that have been in the same location prior to March 14, 1989, and are non-conforming with respect to this Ordinance shall be allowed to continue and be maintained as a non-conforming sign.

- 2. Non-conforming signs that are proposed to be replaced, moved, or structurally altered shall be considered new signs and must conform in every respect to provisions of this Ordinance. Repair of non-conforming signs is permitted. This includes work necessary to maintain the safety of the sign, provided that such work will not increase the size or general appearance of the sign.
- I. <u>Requirements for Permit from the Building Inspector</u> Applications shall give the following information:
  - 1. Purpose of the sign.
  - 2. Zoning district in which sign is to be located.
  - 3. Location of sign on lot or on building.
  - 4. Design of the sign, materials used, method of construction and means and position of attachment to the building or the ground. Sketch must be drawn to scale.
  - 5. A description of any illumination to be used on or in the sign.

# L. Requirements for Special Exception Applications for Signs

- 1. Any person desiring consideration for a Special Exception by the Zoning Board of Adjustment shall file an application with the Board and attached to it the following information:
  - a. A map or site plan showing the location of the building, structure, position of the sign in relation to nearby buildings and public thoroughfares. Such a map or site plan must be to scale.
  - b. A plan (or picture) showing the design of the sign, materials used, method of construction, and means and position of attachment to the building or the ground. Plans must be drawn to scale.
  - c. A description of any illumination devices to be used on or in the sign.

## M. Exemptions

Official Town, State or Federal Government signs shall be exempt from these regulations.

Updated 4/5/10

# ARTICLE XVIII - ADMINISTRATION AND ENFORCEMENT (Adopted March 14, 1989, Amended March 9, 2010)

## A. <u>Authority</u>

The Board of Selectmen is hereby granted the power and authority to administer and enforce this Ordinance.

# B. Office of Zoning Officer

- 1. <u>Creation of Office</u>: The office of Zoning Officer may be created by the Board of Selectmen.
- 2. <u>Appointment</u>: The Zoning Officer shall be appointed by the Board of Selectmen and shall not hold any elective office in the Town.
- 3. <u>Official Records</u>: An official record shall be kept of all business of the Zoning Officer and shall be open to public inspection at all appropriate times.
- 4. <u>Compensation of the Zoning Officer</u>: The compensation of the Zoning Officer shall be determined by the Board of Selectmen.

# C. Duties and Powers of the Board of Selectmen or the Zoning Officer

The Board of Selectmen or the Zoning Officer shall interpret all provisions of the Zoning Ordinance and the Board of Selectmen shall be responsible for enforcing the provisions of this Ordinance.

- 1. Pursuant to RSA 155-A and RSA 674-51, building permits will be administered in accordance with State of New Hampshire Building Code. (Amended March 9, 2010)
- 2. <u>Permits and Certificates of Use and Occupancy</u>: The Board of Selectmen or the Zoning Officer shall issue Permits and Certificates of Occupancy. Permits and Certificates of Occupancy for buildings and uses which are permitted as a Special Exception, or by a Variance to the Zoning Ordinance, shall be issued only upon order of the Zoning Board of Adjustment.
- 3. <u>Annual Report</u>: The Board of Selectmen or the Zoning Officer shall prepare an annual report detailing the number and type of all Permits and Certificates of Occupancy, Notices and Orders issued during the year.
- 4. Registration of Non-Conforming Uses and Structures: The Board of Selectmen or the Zoning Officer shall register all non-conforming uses and structures that: (1) are identified through the administration of this Ordinance or that are brought to their/his attention, or (2) are created by subsequent amendment of the Ordinance.

- D. Application for a Building Permit and a Certificate of Use and Occupancy
  - 1. When a Building Permit is Required: It shall be unlawful to erect, enlarge, construct, reconstruct, demolish or structurally alter any building and/or other structure (except a sign as prescribed in Article XVII) or change the use of, intensity of use, or extend or displace the use of any building, other structure and/or land in the Town without filing an application with the Board of Selectmen or the Zoning Officer in writing and obtaining the required permit.
  - 2. When a Building Permit is not required No permit shall be required for any construction, repair, alteration or similar activity, for freestanding structures less than 200 square feet. New freestanding structures less than 200 square feet will require a zoning permit. (Amended March 9, 2010)
  - 3. When a Certificate of Use and Occupancy is Required: It shall be unlawful to use and/or occupy any building, other structure and/or land for which a Building Permit is required until 'a Certificate of Use and Occupancy for such building, other structure and/or land has been issued by the Board of Selectmen or the Zoning Officer. The application for issuance of a Certificate of Use and Occupancy shall be made at the same time an application for a Building Permit is filed with the Board of Selectmen or the Zoning Officer.
  - 4. <u>Forms of Application</u>: The Application for a Building Permit and a Certificate of Use and Occupancy shall be submitted in such form as the Board of Selectmen or the Zoning Officer may prescribe and shall be accompanied by the required fee as prescribed in Section F.
  - 5. <u>Plot Diagram</u>: Applications for permits shall be accompanied by a plot plan diagram (in duplicate), drawn to suitable scale and showing all dimensions of lands and/or buildings to provide an accurate means for reviewing the material in the application. Where necessary, the application shall be accompanied by properly documented copies of percolation tests, State approval of septic and sewer systems and/or other instruments of compliance.
    - Site Plan Approval by the Planning Board is required prior to application for a building permit for multi-family dwellings and/or non-residential developments excluding conversion apartments.
  - 6. <u>Amendments to a Permit</u>: Amendments to a permit or other records accompanying it may be filed at any time before the completion of the work. Such amendments should become a part of the original application.
  - 7. <u>Expiration of Permits</u>: If work described in any permit has not begun within one year from the date of issuance, it shall expire. A written notice may be given by

the Board of Selectmen or the Zoning Officer to the persons affected. A new permit shall be required in order for work to continue.

# E. Action on Building Permits and Certificates of Use and Occupancy

- 1. <u>Action on Permit Application</u>: The Board of Selectmen or the Zoning Officer shall act on all applications for permits and amendments thereto within fifteen (15) working days after filing. They/he shall conduct a preliminary inspection of all structures and/or land for which an application for a permit has been filed. If the application and preliminary inspection indicate compliance with the Zoning Ordinance, a permit shall be issued. If the permit is not approved, the applicant shall be notified in writing as to the reasons for disapproval.
- 2. <u>Posting of Permits</u>: The Permit shall be posted at the work site and be visible from the street until the completion of the permitted work.

If the Board of Selectmen or the Zoning Officer is satisfied that the completed work conforms with the Zoning Ordinance, they/he shall issue a Certificate of Use and Occupancy for the use indicated in the Building Permit.

## F. Fee Schedule

<u>Payment of Fees</u>: No Building Permit or Certificate of Use and Occupancy shall be issued until the fees prescribed by resolution of the Board of Selectmen have been paid.

## G. Notice of Violation

Where the Board of Selectmen or the Zoning Officer find that the provisions of this Ordinance are being violated, they/he shall notify in writing the person responsible for such violation, indicating the nature of the violation and ordering the necessary corrective action and specifying the maximum number of days permitted to correct the violation.

## H. Prosecution of Violation

If the Notice of Violation is not complied with, the Board of Selectmen or the Zoning Officer may request the Town Solicitor to institute the appropriate proceedings to correct or abate such violations.

- 1. <u>Notice to Owner</u>: Upon receipt of notice from the Board of Selectmen or the Zoning Officer that work on, or use of, any building, other structure and/or land is contrary to the Zoning Ordinance, such work shall stop immediately. The Stop-Work Order shall be made in writing to the owner of the property involved and shall state the conditions under which the work or the use may be resumed.
- 2. <u>Conditions of Discontinued Work</u>: Any person who has been served with a Stop-Work Order or discontinues or abandons work shall not leave any building, other

structure and/or land in such condition as to be a hazard to the public. The Board of Selectmen shall have the power to require that such building, other structure and/or land shall be put in such condition as they direct and the work required to do so shall be at the full expense of the person who has been served with the Stop-Work Order.

Updated 4/05/10

# ARTICLE XIX - ZONING BOARD OF ADJUSTMENT (Adopted March 14, 1989)

### A. Creation

A Zoning Board of Adjustment shall be created, under the provisions of RSA 673, for the purpose of reviewing applications for Variances or Special Exceptions to the Zoning Ordinance and deciding whether there is a legitimate reason for granting relief or exception to a specific provision or provisions of the Ordinance when requested.

### B. Powers of the Zoning Board of Adjustment

In accordance with the provisions or RSA 674:33, the Zoning Board of Adjustment shall have the power to:

- 1. <u>Hear and Decide Appeals from Administrative Decisions</u>: The Board shall hear and decide such appeals where or if it is alleged there is error in any order, requirement, decision, or determination made by an administrative official in the enforcement thereof of any ordinance adopted pursuant thereto.
- 2. <u>Grant Special Exceptions</u>: A local zoning ordinance may provide that the Zoning Board of Adjustment, in appropriate cases and subject to appropriate conditions and safeguards, make Special Exceptions to the terms of the Ordinance. All special exceptions shall be made in harmony with the general purpose and intent of the Antrim Zoning Ordinance and shall be in accordance with the general or specific rules contained in the Ordinance.

The proposed use shall also conform with all the provisions for the use in the particular Zoning District in which it is to be located and all other pertinent provisions of the Zoning Ordinance, including the conditions under which Special Exceptions are permitted (see Article XIII).

- 3. Grant Variances: The Zoning Board of Adjustment may authorize, upon appeal in specific cases, such variance from the terms of the Zoning Ordinance as will not be contrary to the public interest. A Variance may be granted if, owing to special conditions, a literal enforcement of the provisions of the ordinance will result in unnecessary hardship, and so that the spirit of the ordinance shall be observed and substantial justice done. In granting any Variance, the Board may attach such reasonable conditions and safeguards as it may deem necessary to implement this Ordinance and to protect the public interest. The board may grant a Variance provided the following conditions have been satisfied:
  - a. No diminution in value of surrounding properties would be suffered.
  - b. Granting the permit would be of benefit to the public interest.

- c. Denial of the permit would result in unnecessary hardship to the owner seeking it.
- d. By granting the permit substantial justice would be done.
- d. The use must not be contrary to the spirit of the Ordinance.

Updated 12/2/03

# ARTICLE XX – AMENDMENTS (Adopted March 14, 1989)

#### A. Procedure for Amending the Zoning Ordinance

This Ordinance may be amended by a majority vote of the local legislative body at any legal Town Meeting in accordance with the provisions of RSA 675:3 as amended except that a petition amendment shall be voted on only at the Annual Town Meeting (RSA 675:4 as amended).

Updated 12/2/03

# ARTICLE XXI - APPEALS TO THE BOARD OF ADJUSTMENT (Adopted March 14, 1989)

#### A. Procedure

Appeals to the Board of Adjustment shall be processed in accordance with the provisions of RSA 676:5 and 676:6 as amended.

- 1. Appeals to the Board of Adjustment may be taken by any person aggrieved or by any officer, department, board, or bureau of the municipality affected by any decision of the administrative officer. Such appeal shall be taken within a reasonable time thirty (30) days (Adopted March 10, 2005), as provided by the rules of the Board, by filing with the officer from whom the appeal is taken and with the Board a notice of appeal specifying the grounds thereof. The officer from whom the appeal is taken shall forthwith transmit to the Board all the papers constituting the record upon which the action appealed from was taken.
- 2. An appeal stays all proceedings under the action appealed from, unless the officer from whom the appeal is taken certifies to the Board of Adjustment, after notice of appeal shall have been filed with him, that, by reason of facts stated in the certificate a stay would, in his opinion, cause imminent peril to life or property. In such case, the proceedings shall not be stayed otherwise than by a restraining order which may be granted by the Board or by the Superior Court on notice to the officer from whom the appeal is taken and cause shown.

Updated 3/10/05

## ARTICLE XXII - VALIDITY/SEVERABILITY (Adopted March 14, 1989)

#### A. <u>Severance</u>

If any article, section, subsection, provision, regulation, limitation, restriction, sentence, clause, phrase, or word in the Zoning Ordinance or the Zoning District boundaries as shown in the Zoning Map, shall, for any reason, be declared to be illegal, unconstitutional, or invalid by any court of competent jurisdiction, such decision shall not affect or impair the validity of the Zoning Ordinance as a whole or of any remaining article, section, subsection, provision, regulation, limitation, restriction, sentence, clause, phrase, word, or remaining portion of the Zoning Ordinance. The remaining portions of the Ordinance shall remain in effect as though the part or section declared unconstitutional or invalid was never a part thereof.

Updated 12/2/03

# ARTICLE XXIII – REPEALER (Adopted March 14, 1989)

#### A. Ordinance Repealed

Any resolution or ordinance, or any part of any resolution or ordinance conflicting with the provisions, regulations, limitations and/or restrictions of the Zoning Ordinance is hereby repealed to the extent of such conflict.

Updated 12/2/03

# ARTICLE XXIV – REMEDIES (Adopted March 14, 1989)

#### A. Remedies

In case any building, structure or land is, or is proposed to be, erected, constructed, reconstructed, altered, repaired, converted or maintained, or used in violation of this Ordinance or prior enabling laws, the Board of Selectmen, in addition to other remedies provided by law, may institute in the name of the Town any appropriate action or proceeding to prevent, restrain, correct or abate such building, structure or land, or to prevent, in or about such premises, any act, conduct, business or use constituting a violation.

Updated 12/02/03

# ARTICLE XXV – PENALTIES (Adopted March 14, 1989)

#### A. <u>Penalties</u>

Any person, partnership or corporation who or which shall violate the provisions of this Zoning Ordinance shall be subject to the provisions of RSA 676:15 and 17, as amended relative to injunctive relief and fines and penalties.

Updated 12/02/03

# ARTICLE XXVI - EFFECTIVE DATE (Adopted March 14, 1989)

#### A. <u>Effective Date</u>

This Zoning Ordinance shall take effect upon the date of its adoption by the legislative body of the Town of Antrim.

12/02/03

## **ZONING ORDINANCE BALLOT – NOVEMBER 8, 2011**

Answer the questions below by marking a cross (x) in the square of your choice.

To see if the Town will vote to amend the Zoning Ordinance as proposed by the Planning Board.

Article #1: Are you in favor of the adoption of Amendment #1 as proposed by the Planning Board for the Antrim Zoning Ordinance as follows:

To adopt a Large Scale Wind Energy Facility Ordinance, the purpose and intent of which is to:

- 1. Establish a process for the Planning Board to issue Conditional Use Permits, in addition to Site Plan approval, for Large Scale Wind Energy Facilities (as defined in the ordinance) that would be allowed to be located anywhere in town;
- 2. Specify particular standards that address construction, public health and safety, noise, environmental issues, and visual impacts;
- 3. Require as part of the application various impact statements and assessments to help gauge impacts of a proposal; and
- 4. Establish a process and requirements, following an approval, whereby the Planning Board issues a Permit to Operate that must be renewed on a regular schedule?





Recommended by the Planning Board

Article #2: Are you in favor of the adoption of Amendment #2 as proposed by the Planning Board for the Antrim Zoning Ordinance as follows:

To amend Article #1, if it passes, so that Section 5.0 – Applicability, will read: "Wind Energy Facilities and Meteorological Towers as defined below are allowed to be constructed or operated in any district in the Town of Antrim, except for the Rural Conservation District where the construction and operation of large scale wind facilities shall be prohibited, after the effective date of this Ordinance, subject to all applicable federal, state, and local ordinances and regulations".?





Recommended by the Planning Board

## **ZONING ORDINANCE AMENDMENT BALLOT – MARCH 2012**

Answer the Questions Below by Marking a Cross (X) in the square of your choice

Article 2: To vote by ballot on the following amendments to the Antrim Zoning Ordinance as proposed by the Planning Board:

Amendment #1: Are you in favor of the adoption of Amendment No. 1 as proposed by the planning board for the Town of Antrim zoning ordinance as follows:

	To adopt a Large Scale Wind Energy Facility Ordinance, the purpose and intent of which is to:
	<ul> <li>Establish a process for the Planning Board to issue Conditional Use Permits, in addition to Site Plan approval, for Large Scale Wind Energy Facilities (as defined in the ordinance) that would be allowed to be located anywhere in town;</li> <li>Specify particular standards that address construction, public health and safety, noise, environmental issues, and visual impacts;</li> <li>Require as part of the application various impact statements and assessments to help gauge impacts of a proposal; and</li> <li>Establish a process and requirements, following an approval, whereby the Planning Board issues a Permit to Operate that must be renewed on a regular schedule?</li> </ul>
·	Amendment #2: Are you in favor of the adoption of Amendment No. 2 as proposed by the planning board for the Town of Antrim zoning ordinance as follows:
	Amend Article V – "Highway Business District" TO CORRECT REFERENCE under Section B, 1  Manufactured Housing Units (per Article XIV, Section U)  363 XYES NO 199
	Amendment #3: Are you in favor of the adoption of Amendment No. 3 as proposed by the planning board for the Town of Antrim zoning ordinance as follows:
	Amend Article III – "Definitions" - TO CORRECT REFERENCE under Section B  Cluster Housing Development: An area of land, controlled by landowner or landowners organization developed as a single entity for a number of dwelling units in accordance with Supplemental Regulations, Article XIV-A.1 (Amended March 11, 2003).  380 Pyes   NO 182
	Amendment #4: Are you in favor of the adoption of Amendment No. 4 as proposed by the planning board for the Town of Antrim zoning ordinance as follows:
	Amend Article XIV-B – "Personal Wireless Service Facility" (PWSF) CHANGE TO READ Section 4. DISTRICT REGULATIONS, a.: Location – PWSFs proposed to be located in or on existing structures shall be permitted in all zoning districts. PWSFs shall be an allowed use in the Highway Business district, and by a Special Exception from the Zoning Board in the Rural, Rural Conservation, and Lakefront District. Ground-mounted PWSFs will not be allowed in the Residential or Village

Residential Districts. In any district where ground mounted PWSFs are allowed by Special Exception no portion of the facility except roads, shall be located within 300 feet of any abutting structure.

□ NO 214

Amendment #5: Are you in favor of the adoption of Amendment No. 5 as proposed by the planning board for the Town of Antrim zoning ordinance as follows:

Amend Article XIV, Section 0, 7 - "Supplemental Regulations" ADD REFERENCE 7. Not show any exterior evidence of a home occupation except for signs as permitted in Article XVII, Section D - Signs Permitted in All Districts without Permit.

□ NO 227

Amendment #6: Are you in favor of the adoption of Amendment No. 6 as proposed by the planning board for the Town of Antrim zoning ordinance as follows:

Amend Article XVII Section E, 3 - "Sign Ordinance" CHANGE TO READ 3. All signs shall conform with all provisions of Section C of this Article (Signs Prohibited in All District)

☐ NO

## ABSENTEE OFFICIAL BALLOT TOWN OF ANTRIM, NEW HAMPSHIRE ZONING ORDINANCE AMENDMENT BALLOT **MARCH 12, 2013**



#### INSTRUCTIONS TO VOTERS

A. TO VOTE, completely fill in the OVAL to the RIGHT of your choice(s) like this:

#### ZONING AMENDMENTS

Article 2: To vote by ballot on the following amendments to the Antrim Zoning Ordinance as proposed 426 YES! by the Planning Board:

NO 317

Amendment #1: Are you in favor of the adoption of Amendment No. 1 as proposed by the Planning Board for the Town of Antrim zoning ordinance as follows:

To remove all references to "Public Utility" from the zoning ordinance?

Amendment #2: Are you in favor of the adoption of Amendment No. 2 as proposed by the Planning Board for the Town of Antrim zoning ordinance as follows:

575

195

NO

To amend Article XIV-B, Personal Wireless Service Facilities, Paragraph 5. Use Regulations by clarifying the application process for Ground Mounted Facilities as follows [new language is bold italic; language to be removed is shown as a etrikethrough]:

Ground Mounted Facility: A ground mounted PWSF (cell tower) may be constructed after obtaining approval by the Planning Board and, If necessary, a by Special Exception from the Zoning Board of Adjustment as outlined in Article XIII., after first obtaining approval from the Planning Board and after meeting all the previsions of this article and upon completion of a full site plan review. All provisions of this article must be met and a full site plan review is required.

## ABSENTEE **OFFICIAL BALLOT** TOWN OF ANTRIM, NEW HAMPSHIRE ZONING ORDINANCE AMENDMENT BALLOT

	VN CLERK	
INSTRUCTIONS TO VOTERS  A. TO VOTE, completely fill in the OVAL to the RIGHT of your choice(s) like this:	•	
ZONING AMENDMENTS	NDMENTS	
rticle 2: To vote by ballot on the following amendments to the Antrim Zoning Ordinance as roposed by the Planning Board:	50 € YES ●	
Amendment #1: Are you in favor of the adoption of Amendment No. 1 as proposed by the planning board for the Town of Antrim zoning ordinance as follows:	no ○ 1み5	
To amend the definition of Home Occupation contained in Article III, Definitions, by adding the <b>bold</b> italic language:		
HOME OCCUPATION: Any commercial activity carried on entirely within a dwelling or other structure accessory to the dwelling by the residents thereof and up to one non-resident employee and does not meet any of the criteria for a Home-Based Business listed in Article XIV Supplemental Regulations.		
<b>Explanation</b> : The existing definition of Home Occupation does not include the allowance of a non-resident employee, however, both the criteria and parking requirements for Home Occupations include provisions for a non-resident employee. This amendment is intended to make the definition consistent with these regulating provisions.		
Amendment #2: Are you in favor of the adoption of Amendment No. 2 as proposed by the planning board for the Town of Antrim zoning ordinance as follows:	525 YES 3	
To amend Article XIV, O. Home Occupations, by adding the following statement:	NO O	
O. <u>Home Occupations</u> . (Amended March 11, 2008) <i>Home Occupations are permitted in all districts subject to the following:</i>	, ,	
Explanation: This amendment is simply to make clear where Home Occupations are allowed.		
Amendment #3: Are you in favor of the adoption of Amendment No. 3 as proposed by the planning board for the Town of Antrim zoning ordinance as follows:	Д23 YES ●	
To amend Article VIII - Lakefront Residential District, by removing Home Occupations and Home-Based Businesses from the list of permitted uses.	NO O	
<b>Explanation:</b> Since these uses are addressed elsewhere in the ordinance, it is redundant to have them listed in this District.		
Amendment #4: Are you in favor of the adoption of Amendment No. 4 as proposed by the planning board for the Town of Antrim zoning ordinance as follows:	469 YES ●	
To amend Article VIII – Lakefront Residential District, by inserting the minimum lot frontage of 200 feet.	NO ○ 156	
<b>Explanation:</b> This amendment is to correct an omission that left the lot frontage out of the district requirements.		
Amendment #5: Are you in favor of the adoption of Amendment No. 5 as submitted by petition for the Town of Antrim Zoning Ordinance which would provide for the development of Wind Farms in the Rural Conservation District and the Highway Business District and establish specific development standards, including standards on proper construction, public health and safety, noise, environmental and visual impacts, and require operational agreements with the Town?	278 YES 0 NO • 390	
The Planning Board does not approve the petitioned amendment.		

# Antrim Open Space Committee

# Open Space Conservation Plan for Antrim

## FINAL REPORT

To the Antrim Selectmen

November 11, 2005

## **CONTENTS**

#### **Executive Summary**

- 1.0 Introduction
- 2.0 Charge to Committee and Process
- 3.0 Natural Resource Inventory
- 4.0 Public Involvement
- 5.0 Open Space Conservation Priorities for Antrim
  - 5.1 Background
  - 5.2 Land Conservation Priorities for Antrim
- 6.0 How to Complete Protection of Conservation Priorities and Costs
  - 6.1 Techniques for Permanent Land Conservation in Antrim
  - 6.2 Estimated Cost and Funding Sources
- 7.0 Recommendations Where We Go from Here

#### APPENDIX

Public Involvement Natural Resource Inventory maps

#### Acknowledgements:

The Antrim Open Space Committee would like to thank the Board of Selectmen, Town Manager Bill Prokop and Land Use Planner Paul Vasques for their support of the Committee's work.

The Committee recognizes and thanks committee chair Charles Levesque for his leadership and expertise in moving this project forward.

The Committee would also like to thank Committee member Melissa Chapman for completing all the Geographic Information System (GIS) work associated with the Natural Resource Inventory.

#### **Executive Summary**

The Antrim Selectmen appointed the Antrim Open Space Committee in the fall of 2004 with the following **purpose**:

To develop an Open Space Plan for Antrim that explores ways to preserve and enhance our open spaces, in conjunction with the development that is now taking place in our town, so as to protect the character of Antrim into the future. The plan will include recommendations for the permanent protection of priority open space areas in town, the suggested methods to accomplish this, and the probable cost and benefits associated with this open space protection.

Two recent publications help put Antrim's growth situation in context and the work of the Open Space Committee in perspective. *New Hampshire's Changing Landscape*<sup>1</sup> describes how rapidly New Hampshire is growing. Some key findings from that work confirm what we have started to see in Antrim in recent years:

- from 1990-2004, NH's population grew 17.2%, far outpacing any other state in the Northeast. The state's population is expected to grow more than 28% more by 2025 and 80% of this growth will occur in the Hillsborough, Merrimack, Rockingham and Strafford counties;
- New Hampshire is losing about 17,500 acres of forestland to development *each year* (about the size of a town in NH);
- NH is losing high quality farmland at a rapid pace Rockingham County lost onethird of its farmland from 1997-2002 alone;
- In 1970, 139 towns in NH were classified as rural and by 2025, this number will have dropped to 72.

These data show that New Hampshire is changing rapidly and we, in Antrim, cannot assume we will not change along with the rest of the state. Implementing the Open Space Plan assures we will have some say in how we change and in keeping what is special in our town.

A second publication brings some good news in a sense. *Managing Growth: The Impact of Conservation and Development on Property Taxes in New Hampshire*<sup>2</sup>, says, clearly, that permanent land conservation is good for the pocketbook, tax-wise. It shows that communities with more land permanently conserved have lower property tax rates. Other studies called *cost of community services* show that taxes paid on undeveloped land more than pays for the services required on those lands.

A key component of the Open Space Conservation Plan for Antrim is the Natural Resource Inventory (NRI) that was completed. Essential digital maps and data were developed to understand what natural resources are special in town, forming the basis for making decisions about priority areas to conserve.

Open Space Conservation Plan for Antrim Final Report 11/8/05

<sup>&</sup>lt;sup>1</sup> Society for the Protection of New Hampshire Forests, 2005 available at www.forestsociety.org.

<sup>&</sup>lt;sup>2</sup> The Trust for Public land, 2005, available at www.tpl.org.newhampshire.

As part of the Committee work, residents of Antrim were asked to participate in the process of developing a plan and did so enthusiastically. A written and web-based survey was initiated and two public meetings were conducted to hear what people in town feel is important to conserve.

After taking all the NRI and public comment info into account, the Open Space Committee developed the following priorities for permanent land conservation in Antrim:

#### Criteria -

- add to protected land to add to protected land enhances all the values already protected by these landscapes
- aquifers to protect drinking water supplies
- riparian areas (streams and lakes) to assure recreation resources and wildlife habitat
- > agricultural land to provide food, rare diversity, habitat mosaic
- > corridors to allow for wildlife movement from one conserved area to another
- unfragmented forest lands to provide a diversity of habitat for wildlife
- scenic values to enhance the aesthetic qualities & recreation values of the landscape for tourism
- ➤ historic lands to connect us to our roots, and provide for education & our cultural heritage

Based on these criteria, the following areas of Antrim are recommended for permanent land conservation:

#### 1. Adding to protected land:

- west Antrim
- Campbell Pond/East Antrim
- Gregg Lake/Central Antrim
- McCabe

#### 2. Aquifers:

- southern Contoocook
- northern Contoocook

#### 3. Riparian areas:

- Contoocook River Corridor
- Campbell Pond outflow (Cochran Brook)
- North Branch/Steele Pond
- Gregg Lake
- Great Brook
- Willard Pond

#### 4. Agricultural land (along the Contoocook River corridor)

#### 5. Wildlife corridors

- Cochran Brook (Campbell Pd. South)
- West Antrim the large block connecting with adjacent towns
- (Previously Denison) Pond to Contoocook
- Riley Mt. to Contoocook

#### 6. Unfragmented forestlands

- West Antrim
- Campbell Pond south
- Gregg Lake west

#### 7. Scenic areas

- other areas listed above that are accessible to people
- consideration for entry points to town

#### 8. Historic lands

- Meetinghouse Hill
- Greystone Lodge area

The Committee recommends that the primary tool that should be used to assure permanent conservation of these key areas in Antrim is **conservation easements** (permanent deeds restricting what can occur on land). This tool should be used only in a willing seller/willing buyer scenario. The decision to place a conservation easement on land in town should be solely up to the private landowner.

The priority areas listed above represent thousands of acres in Antrim. Using a combination of conservation easement donations and purchases, it is estimated that this effort will cost substantial sums over the next 20 years. These funds need to come from many sources – federal, state, town and private – in order for the task to be successful. A town bond to begin this work will be requested at town meeting in 2006.

The Open Space Committee met monthly since being appointed in the late fall of 2004. The Members of the Committee were:

Gil Geisz Loranne Carey Block Linda Bundy Ben Pratt Melissa Chapman Charles Levesque, Chair

Robert Edwards Eric Tenney Marshall Gale Rod Zwirner

#### 1.0 Introduction

It is unlikely that James Aiken, one of the first settlers in Antrim in 1766, or other Scotch-Irish brethren, could envision a day when concern for population growth would threaten the rural nature of the area. As they hacked farms and livings out of the wild forest-dominated landscape of the 23,367 acre town, they probably thought that nature would always dominate.

In 2004, the Antrim Selectmen appointed a first-ever Open Space Committee to look at the changes coming to Antrim as a result of the development boom being experienced in New Hampshire. They charged the committee with recommending areas that should be permanently conserved for this and future generations in order to maintain that character and culture so cherished by Antrim residents. This effort is not about stopping growth – instead, it seeks to understand what is important about the undeveloped open spaces in Antrim and create a plan to keep them that way – forever. An open space plan will provide a balance to the development that is ongoing in town. It will help determine what is important to keep undeveloped *as part of Antrim's development plan*.

A volunteer committee of ten Antrim residents has worked hard since late 2004 to deliver this report. They have learned about the issues surrounding growth and permanent land conservation and have listened to what people in town have to say about these issues.

Antrim is a great place to live, work and recreate. Preserving its rural character will not come about by accident. This report recommends a plan to be implemented that will keep the key open space areas in Antrim as they are – for today's and tomorrow's residents.

#### 2.0 Charge to Committee and Process

The Antrim Selectmen appointed the Open Space Committee with the clear intention of receiving a report with complete recommendations within a year.

The following is the amended charge to the committee adopted by the Antrim Open Space Committee (AOSC) at the organizational meeting on December 7, 2004 and subsequently approved by the Selectmen:

**PURPOSE:** To develop an Open Space Plan for Antrim that explores ways to preserve and enhance our open spaces, in conjunction with the development that is now taking place in our town, so as to protect the character of Antrim into the future. The plan will include recommendations for the permanent protection of priority open space areas in town, the suggested methods to accomplish this, and the probable cost and benefits associated with this open space protection.

**SCOPE:** Study the current open space land in the town of Antrim to determine the natural resource attributes of these lands and their current level of permanent protection. Look into the needs of the town and the cost associated with growth. Given that open space is usually an economic asset, determine the positive aesthetic, natural resource, recreational and economic values of having priority open space in Antrim permanently protected.

**COMPLETION OF TASK:** The committee will complete its task by December 1, 2005. They will present their findings and recommendations to the Board of Selectmen. Once the report is accepted, the committee will be disbanded.

Definitions:

Open space/open space lands: lands not currently developed.

**Permanent protection** (of land): Legal techniques such as conservation easements and public land purchases with deed restrictions or easements that assure the land will remain perpetually undeveloped (or where development will be very limited).

#### 3.0 Natural Resource Inventory

In order to make information-based decisions about the most important land areas for permanent conservation in Antrim, good natural resource information is essential. This information took the form of a Natural Resource Inventory (NRI). Open Space Committee member Melissa Chapman took the lead in compiling the information that formed the basis for discussions about potential priority areas for conservation.

Digital data formats used for the NRI were acquired through Southwest Regional Planning Commission in Keene, NH and from New Hampshire Fish and Game's Coarse Filter Analysis of Potentially Significant Wildlife Habitats. Maps are available in 3 forms:

- 30 x 40 inch maps accompany the report and are on deposit at the Antrim Town Hall
- 11 x 17 inch maps are available for inclusion in the appendix for the report
- a CD containing all maps saved in ArcMap format and as PDF's

All maps are at 1:18,000 scale except the Unfragmented Lands which was created at 1:24,000 scale to accommodate unfragmented land areas that overlap other surrounding towns. It is also important to understand that data used for these maps is the most current available, however, ground truth surveys may be needed to verify current status of land use and geographic features.

The map titles are:

- Town of Antrim Basemap
- Resource Extraction Potential
- Resource Extraction Potential Timber
- Sensitive Resource Areas
- Unfragmented Lands

These maps can be found in the Appendix of this report.

#### Town of Antrim Basemap – 1:18,000 scale

This map shows basic geographic features of the town and serves to orient the reader to these features. Geographic features included on this map are:

- Roads displayed as class I VI
- Topography -20 ft. contour interval
- Watershed Boundaries indicated as 3 sub-watersheds of the Contoocook River (the North Branch watershed and 2 sub-watersheds both having the name of Upper Contoocook River Watershed)
- Wetland clusters three or more wetland areas less than 5 acres in size, within 1 km of each other, and within the same unfragmented habitat block. This data was selected from a combination of National Wetlands Inventory (NWI) palustrine (vegetated) and hydric soils

- Palustrine Wetlands non-tidal wetlands dominated by trees, shrubs, and persistent emergent herbaceous plants
- Wetlands > 5 acres include palustrine wetlands and associated hydric soils
- Rivers/Streams
- Lakes/Ponds
- Palustrine Wetlands selected from NWI data and includes mixed wetlands with emergent vegetation
- Antrim Conservation Lands
- Town boundaries

The town of Antrim may be divided into an eastern and western half. Patten Hill and Meetinghouse Hill in the central to south central part of the town and Riley Mountain and Gibson Mountain in the north to northeastern part of town serve as the physical boundaries. The western side of this boundary has very hilly terrain while east of these hills and mountains the topography slopes toward the Contoocook River. There are only 2 Class I or primary roads running along the eastern border and northwest corner of the town. A majority of the population is located in the eastern and southeastern part of the town.

There are 2 major lakes, Greg Lake (200.8 acres) and Pierce Lake (483.4 acres) the latter extending across the town boundary into the adjacent town of Hillsborough. Three large ponds are located within the town including Willard Pond (110.4 acres) Steele Pond (36.2 acres) and Campbell Pond (16.6 acres). Both lakes and ponds provide habitat for wildlife as well as recreational use for the town. Campbell Pond serves as the back-up reservoir for the town's water supply. A conservation easement for Campbell Pond and the surrounding land is in the final stages of negotiation with The Monadnock Conservancy.

The Contoocook River runs north along the eastern border of the town. Within the river's fertile floodplain or riparian zone reside a variety of habitats including marshes, riparian forests, and agricultural fields. There are 4 stream tributaries that ultimately flow into the Contoocook River each serving a sub-watershed. These streams are Salmon Brook, Great Brook, Cochran Brook, and North Branch. Each of these streams and major river provide wildlife habitat and corridors between the surrounding upland forests. Palustrine (vegetated) wetlands along the river and the many stream tributaries support a rich diversity of plant and animal life.

Conservation and public lands within Antrim total 3,653.8 acres. These protected lands are 16% of the land area within the town.

#### Resource Extraction Potential Map - 1:18,000 scale

This map shows natural resource features used for extractive purposes. These features are or have been subject to human impact and have implications for future preservation and or management efforts. Geographic features included on this map are:

- Roads portrayed as a single class
- Topography 20 ft. contour interval
- Streams/Rivers
- Lakes/Ponds
- Open Habitat as either current agricultural lands or open fields. This data was selected from the 2001 Landcover Classification using 30m resolution Landsat (satellite) images. In this classification, there is no distinction between agricultural and open fields and therefore appear as the same feature. These features will also appear blocky or "pixelated" at certain scales due to the 30m resolution of Landsat data.
- Soils showing locations of prime farmland soils and farmland of local importance. Soil units are from USDA soil maps of Hillsborough County. These features only indicate the soil type not the actual land use in these locations.
- Stratified Drift Aquifer Sand/Gravel deposits with high transmissivity.

Antrim is blessed with several large stratified draft aquifers. These areas include the large corridor in the Contoocook River lowlands portion of town. Other areas containing these aquifers are located in the northern and northwestern part of the town. Several aquifers underlie the North Branch stream and the associated large wetlands adjacent to the stream. Another aquifer extends to the south beginning at the southern end of Pierce Lake. Stratified drift aquifers are extremely important because these are the areas that good quality groundwater is available in very large quantities, providing future opportunities for town owned drinking water wells for the developed downtown area of town.

Soils provide a valuable natural resource for Antrim. Prime farmland soils are those best for growing food, forage, fiber, and oilseed products. These soils are scarce and are primarily located within the Contoocook River Valley in the eastern portion of the town although a few other areas are indicated as well. Their presence doesn't necessarily indicate current land use as agricultural areas, but may indicate areas that were previously farmed. Antrim residents are familiar with the Contoocook River Valley farms as they are quite visible from Route 202. Other soils of local importance are scattered throughout the eastern portion of the town and extend south of Gregg Lake to the town border with Hancock.

#### Resource Extraction Potential - Timber Map - 1:18,000 scale

This map shows distribution and extent of timber resources. It also includes similar features found on the Resource Extraction Potential map which are subject to human impact. Timber data was selected from the 2001 Landcover Classification using 30m resolution Landsat images and has an overall accuracy of 82.2% at the full 23-class level. Again, these features will appear blocky or "pixelated" at certain scales. Geographic features included on this map are:

- Roads portrayed as a single class
- Stream/Rivers
- Lakes/Ponds
- Agriculture/Field see description for Open Habitat above

- Landcover shows location and extent of the dominant forest cover type including beach/oak, hemlock, mixed coniferous/deciduous forest, orchards, other hardwoods, paper birch/aspen, spruce/fir, and white/red pine
- Stratified Drift Aquifer sand/gravel deposits with high transmissivity

Antrim is covered with large tracts of second and third-growth forests comprised of mixed northern hardwood species and white pine. The mixed hardwoods are distributed throughout the town. A greater distribution of beech/oak forest and other northern hardwood forests can be found in the central to west central areas of the town. Timber management can occur anywhere in town since markets for all species of timber are available within trucking distance. Several practical and physical limitations do exist, however, that make it difficult to manage and harvest timber from certain areas in town. Access from public roads is a key factor in forest management since trees are all hauled to market via log truck. Some areas in the western portion of town, where public roads are few, are nearly inaccessible in that regard though anyone willing to spend the money could, theoretically, access these areas. This is unlikely to occur, however, unless the timber being harvested has enough value to pay for the access roads.

A second factor limiting timber management and harvesting are steep slopes. The Sensitive Resource Areas map in the next section highlights areas with over 25% slope associated with Willard, Robb and Bald Mountains. While not impossible to harvest timber in these areas, northeastern timber values do not allow access to such terrain in an economical way.

#### Sensitive Resource Areas Map - 1:18,000 scale

This map shows habitat areas that are highly sensitive to human impact. These areas provide wildlife habitat and therefore have implications for preservation, management and protection. Geographic features included on this map are:

- Roads portrayed as a single class
- Streams/Rivers
- Lakes/Ponds
- Slope > 25% these hill slopes may be sensitive erosional areas
- Significant Wetland Habitat this data includes NWI palustrine emergent, small wetland clusters (three or more wetland areas less than 5 acres in size, within 1 km of each other), and wetlands > 5 acres and riparian corridors identified by a 300 ft. buffer around perennial streams and surface waters. These areas serve as travel and movement corridors for wildlife.
- Stratified Drift Aquifer sand/gravel deposits with high transmissivity
- Topography 20 ft. contour interval
- South Facing slopes>10% These south, southwest, and southeast facing slopes tend to be drier sites and support forest cover types that are high mast (seeds, nuts) producing habitats for wildlife.
- Hydric soils these soils are associated with wetland areas

Roughly 4,500 acres of significant wetland habitat is distributed across Antrim and extend into surrounding towns as more extensive wetland systems. Wetlands are extremely important natural resources because of their capacity to support plant and animal biodiversity, act as a natural filtering systems for watersheds, prevent flooding by storing surface water, slow water runoff and retain sediments to keep streams and rivers clear, and provide recreational areas for hunting, fishing, bird watching, and boating. In conjunction with the roughly 1,300 acres of lakes and ponds as well as the numerous rivers and streams, Antrim is rich in aquatic resources.

Antrim's topography of hills, small mountains, and river/stream valleys are resources that are sensitive to factors contributing to erosion such as timber harvesting, construction, and sand/gravel excavation to name a few. Steep slope areas > 15% and rock outcrops are unique ecosystems of plants and animals. Most steep slope areas lie on the western half of Antrim with additional areas occurring along Riley and Gibson Mountains in the northeast corner of the town.

#### Unfragmented Lands Map - 1:24,000 scale

Unfragmented lands are areas that are relatively undeveloped and are free of fragmenting features such as roads and development. Data for this map are based on the 2001 Land Cover Classification provided by GRANIT. Approximately a 350 – 374 ft. buffer from each side of the centerlines was added to Legislative classes I-V roads and a 257 – 280 ft. buffer for private roads. Only private roads that intersect, or are extensions of a NHDOT class I-V road were included. The remaining areas outside these buffered areas are considered unfragmented lands. Unfragmented areas are displayed in 7 different classes, each class representing a range of size in acres. The larger areas provide significant wildlife habitat and have implications for protection. In addition to the unfragmented lands, prime farmland soils are included in this map as a resource that is on the decline in New Hampshire. Finally, conservation lands show areas that are currently in some type of protected status. Geographic features included on this map are:

- Streams/Rivers
- Lakes/Ponds
- Prime farmland soils Soil units from USDA soil maps of Hillsborough County
- Agriculture/Fields from 2001 Landcover Classification (Landsat images 30m pixel)
- Antrim Conservation Lands Updated Feb 7, 2005 (Includes new parcels not showing in Region Conservation Land layer
- Unfragmented Lands

Antrim's largest unfragmented land parcels are located in the western half of the town and extend into surrounding towns. Information about two of the largest unfragmented parcels is given in the table below. Many wildlife species require substantial undisturbed tracts of land with a variety of habitat types for food resources, shelter, and breeding territories. Fortunately, wildlife may also exploit some of the less extensive tracts of unfragmented lands as long as travel corridors are maintained for movement into adjacent tracts. These landscape linkages typically occur in riparian areas (floodplains), ridge tops, and forest galleries.

Conservation lands within the larger unfragmented land parcels are located primarily in the southwestern and northwestern part of the town. Several of these protected lands are parcels that extend across the town boundaries into Hancock and Stoddard. The total area protected as conservation and public lands in Antrim is 3,628.2.

#### Statistics of Interest - Antrim<sup>3</sup>

Land Area – 23,367.6 acres

Water Area – 715.7 acres

Population 1950 – 1,030

Population 2003 – 2,545

Total Land Value 1998 - \$28,518,730

Total Land Value 2003 - \$54,066,560 (90% change from 1998-2003)

Current Use Acres -15,951

Prime Agricultural Soils – 747.1 acres

Percentage of Prime Agricultural Soils Permanently Conserved – 9%

High Yield Aquifer Lands – 350.7 acres

Area of High Yield Aquifer Lands Permanently Conserved – 0 acres

Municipal Well-Head Area – 553.6 acres

Area of Well-Head Lands Permanently Conserved - 0 acres

Area of Permanently Conserved Land in Antrim – 3,626.2 acres

Percentage of Permanently Conserved Land - 16%

11/8/05

#### 4.0 Public Involvement

The Antrim Open Space Committee sought input from the citizens of Antrim to determine the general types of open space land that, left undeveloped, are important to preserving the town's character and specific sites in Antrim that are in those categories. In March of 2005, the AOSC set up an informational display in Town Hall on voting day and at Town Meeting. People were invited to mark places they felt important to preserve in Antrim on an aerial photo of the town and were also encouraged to complete a survey. The survey was widely announced in local media and The Limrik for any residents who wished to participate. The results, found in the Appendix, provided a wealth of information and residents' preferences for the Committee deliberations.

On June 14, 2005 the AOSC held a public meeting to inform people of the committee's purpose and progress and to seek input regarding the land types and specific areas residents believe are priorities for permanent conservation in Antrim. The Natural Resource Inventory maps were posted. After an explanation of the maps, attendees circulated to view them more closely. The group then came together to record suggestions from those present. Two questions were considered: 1. What kinds of open space land are most important to permanently conserve?; and 2. What specific places in Antrim should be permanently conserved? On July 12 a second public meeting having the same format was held to afford more townspeople and non-resident land owners the opportunity to add their suggestions.

Antrim residents voiced preference for a wide variety of land types and specific areas in town that should be permanently conserved. The results of the two public meetings can be found in the Appendix.

Once a draft report was available in late September, 2005, the Committee held one more public hearing, on October 11, 2005. The comments received at that hearing can be found in the Appendix.

#### 5.0 Open Space Conservation Priorities for Antrim

**5.1 Background** - Following months of work to: learn about growth and development in New Hampshire and Antrim, land conservation techniques available; and understand what Antrim residents' preferences are relative to permanent land conservation, the Open Space Committee convened on August 9, 2005 to develop the core components of Antrim's Open Space Plan – the criteria for land conservation priorities in Antrim along with the actual areas deemed essential for permanent land conservation.

Developing priorities for land conservation in Antrim is being proactive about Antrim residents' vision for the future of the town. Saying that we value the rural nature of the town and the open spaces that contribute to the culture and feel of the community means little if we have no plan to protect these values – or at least temper changes to them as time and development change the community. Developing open space conservation priorities demonstrates that we should work to keep certain areas of town perpetually undeveloped as Antrim continues to grow. In a nutshell, this plan is about "conserving what needs conserving" while we "build what needs to be built" in town.

Two recent publications help put Antrim's growth situation in context. *New Hampshire's Changing Landscape*<sup>4</sup> describes how rapidly New Hampshire is growing. Some key findings from that work confirm what we have started to see in Antrim in recent years:

- from 1990-2004, NH's population grew 17.2%, far outpacing any other state in the Northeast. The state's population is expected to grow more than 28% more by 2025 and 80% of this growth will occur in the Hillsborough, Merrimack, Rockingham and Strafford counties;
- New Hampshire is losing about 17,500 acres of forestland to development *each year* (about the size of a town in NH);
- NH is losing high quality farmland at a rapid pace Rockingham County lost one-third of its farmland from 1997-2002 alone;
- In 1970, 139 towns in NH were classified as rural and by 2025, this number will have dropped to 72.

These data show that New Hampshire is changing rapidly and we, in Antrim, cannot assume we will not change rapidly along with the rest of the state. Implementing the Open Space Plan assures we will have some say in how we change and how we permanently conserve special places in our town.

A second publication brings some good news. *Managing Growth: The Impact of Conservation and Development on Property Taxes in New Hampshire*<sup>5</sup>, says, clearly, that permanent land conservation is good for the pocketbook. It shows that communities with more land permanently conserved have lower property tax rates. Numerous *Cost of Community Services Studies* in the region confirm this – undeveloped land takes in more tax revenue than it costs in services.<sup>6</sup>

<sup>&</sup>lt;sup>4</sup> Society for the Protection of New Hampshire Forests, 2005 available at www.forestsociety.org.

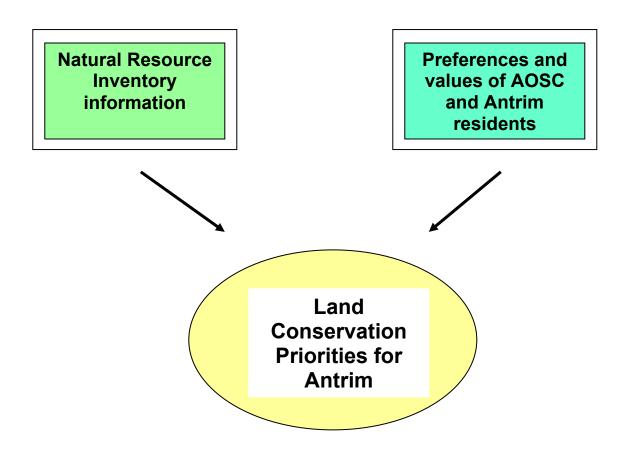
<sup>&</sup>lt;sup>5</sup> The Trust for Public land, 2005, available at www.tpl.org.newhampshire.

<sup>&</sup>lt;sup>6</sup> Cost of Community Services Studies – an economic study methodology developed by the American Farmland Trust that looks at the ratio of tax revenue to cost of services required from three land-use types: residential, commercial/industrial, open space.

#### 5.2 Land Conservation Priorities for Antrim

The AOSC combined what it learned from the Natural Resource Inventory, the committee members' personal values and priorities, and Antrim residents' preferences from the survey and public meetings. Using this information, the committee established priorities for land conservation in the town.

A diagram that helps to describe this is:



The Committee developed a set of principles with which to guide its recommendations about land conservation priorities:

- Land conservation decisions will be best for the future of the entire town.
- Conservation easements will be the primary tool or strategy for protecting land.
- Land conservation priorities cannot include all land. We can't save it all.
- Land conservation will consider the context beyond the town boundaries.
- Land conservation techniques will include only a willing seller/willing buyer & educated taxpayer.

A set of land conservation criteria from which specific land conservation priority decisions would be made were developed. The reason for the criteria (the objective of protecting this kind of land) is listed after each criteria. They are:

- ➤ add to protected land to add to protected land enhances all the values already protected by these landscapes
- aquifers to protect drinking water supplies
- riparian areas (streams and lakes) to assure recreation resources and wildlife habitat
- agricultural land to provide food, rare diversity, habitat mosaic
- > corridors to allow for wildlife movement from one conserved area to another
- > unfragmented forest lands to provide a diversity of habitat for wildlife
- scenic values to enhance the aesthetic qualities & recreation values of the landscape for tourism
- historic lands to connect us to our roots, and provide for education & our cultural heritage

Based on these criteria, the following areas of Antrim are recommended for permanent land conservation (also see map on Page 20):

#### 1. Adding to protected land:

- West Antrim the large unfragmented and remote area west of Gregg Lake to the northern boundary of the town.
- Campbell Pond/East Antrim the unfragmented area surrounding Campbell Pond.
- Gregg Lake/Central Antrim west and east shores of Gregg Lake including Patten Hill area to the east.
- McCabe Forest area surrounding the Forest Society McCabe Forest in east Antrim.

#### 2. Aquifers:

- southern Contoocook land area east of Route 202 south of the Elm Ave & Route 202 intersection along the Contoocook River.
- northern Contoocook land area east of Route 202 from the Hillsborough border south to the Elm Ave. intersection of Route 202.

#### 3. Riparian areas:

- Contoocook River Corridor the entire western shore of the Contoocook River in Antrim.
- Campbell Pond outflow (Cochran Brook) the stream flowage area from Campbell Pond to the Contoocook River.
- North Branch/Steele Pond area immediately adjacent to the North Branch of the Contoocook River in North Antrim.
- Gregg Lake Lake shore area.
- Great Brook Great Brook flowage through town.
- Willard Pond those few areas surrounding Willard Pond in south Antrim that are not already permanently conserved.

4. Agricultural land (along the Contoocook River corridor) – the farmland in and near the floodplain of the Contoocook River east of Route 202.

#### 5. Wildlife corridors

- Cochran Brook (Campbell Pd. South) same as the Cochran Brook drainage described above.
- West Antrim the large block of remote lands connecting with adjacent towns west of Gregg Lake.
- (Previously Denison) Pond to Contoocook East Antrim drainage to the Contoocook River.
- Riley Mt. to Contoocook -

#### 6. Unfragmented forestlands

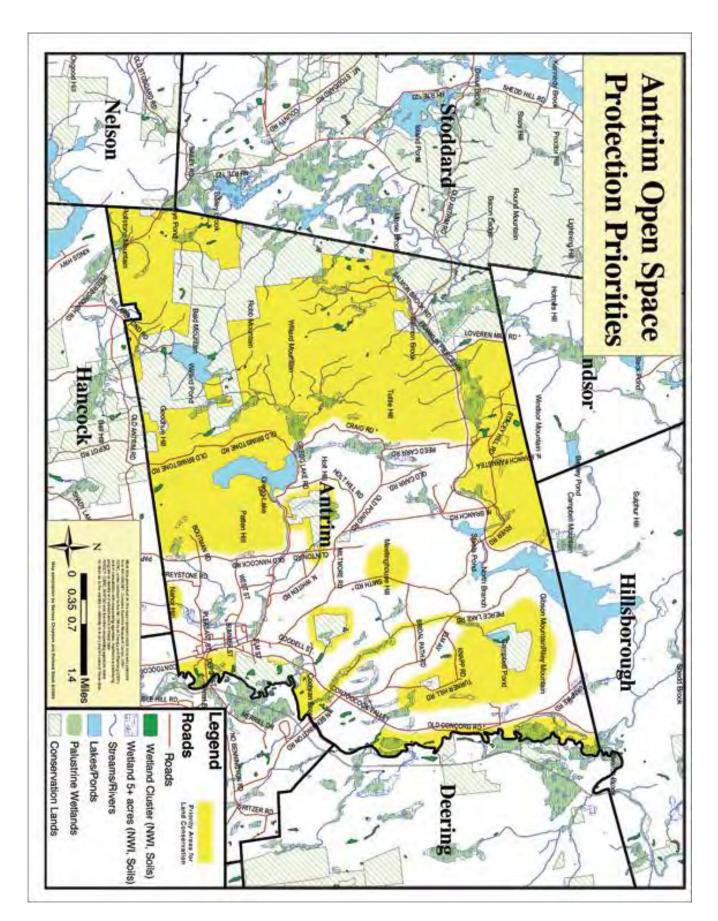
- West Antrim see above for description.
- Campbell Pond south the area immediately surrounding Campbell Pond.
- Gregg Lake large area surrounding Gregg Lake to east and west.

#### 7. Scenic Areas

- other areas listed above that accessible to people
- consideration for entry points to town from Route 202 in the north and south.

#### 8. Historic lands

- Meetinghouse Hill north of Antrim Grange.
- Greystone Lodge area near the Hancock border in the southeast part of town.



#### 6.0 How to Complete Protection of Conservation Priorities and Costs

#### 6.1 Techniques for Permanent Land Conservation in Antrim

The Committee recommends that permanent conservation of the priority areas be accomplished through the use of **conservation easements**<sup>7</sup> as the primary tool. Land under conservation easement remains in private ownership and on the property tax rolls but is prevented from being developed. Conservation easements can be held by the town or private land conservation organizations. The Committee recommends that conservation easements be held by qualified non-profit conservation organizations that have the expertise and resources to carry on the responsibility in perpetuity of assuring these lands are not developed. Conservation easements can be acquired through purchase or donation from landowners. This tool should be used only in a willing seller/willing buyer scenario. The decision to place a conservation easement on land in town should be solely up to the private landowner.

All the tools to be used to permanently conserve the areas listed above include:

- Conservation easement acquisition by town or conservation organization Priority method
  - o donation
  - o purchase
- Fee<sup>8</sup> acquisition by town or conservation organization
  - donation
  - o purchase
- Planning/zoning/regulation

While planning/zoning/regulation are viable sets of tools to conserve some areas as part of development projects, they should not be considered as a substitute for the use of conservation easements to permanently conserve land in Antrim. Despite this, we recommend that the Planning and Zoning Boards learn about the Priority Areas for permanent land conservation identified in this report and urge developments in those areas to use conservation development techniques and conservation easements as part of approval processes. It should be noted that the Priority Areas identified fall in all the zoning categories in Antrim.

11/8/05

<sup>&</sup>lt;sup>7</sup> Conservation easement – a perpetual legal deed that runs with the land, regardless of the owner, that limits or completely restricts the use of the land by the landowner. Generally, conservation easements allow for forestry and agricultural uses but not development.

<sup>&</sup>lt;sup>8</sup> Fee acquisition refers to acquiring land outright.

#### **6.2 Estimated Cost and Funding Sources**

While specific boundaries have not been developed for the areas recommended for permanent land conservation in Antrim, these areas collectively total in the thousands of acres. Some conservation easement acquisitions will occur through donations made by landowners. Some of the conservation easements already in existence in Antrim came about in this fashion. Others require funds to purchase along with acquisition costs associated with these real estate transactions (surveys, title searches, legal fees, etc.).

Present cost estimates associated with conservation easement acquisition range from \$200.00 to \$1,000.00 per acre in the Monadnock Region. Over the next twenty-years, it is reasonable to conclude that today's conservation easement acquisition cost will only continue to escalate. In order to accomplish the goal of permanent land conservation that is articulated in this report, the town must design and implement an action plan to begin the process of conserving the thousands of acres recommended in this report for conservation. This is in addition to donated land value that will result directly from landowners who are willing to donate conservation easements or portions of the value of easements.

Sources of funding for this important work includes: town appropriations, state grants, federal grants, private foundation sources, and private donations.

#### **7.0 Recommendations -** Where We Go from Here

Based on the original charge given the committee by the Selectmen, the work of the Antrim Open Space Committee is complete with the issue of this report. The work of implementing the Open Space Conservation Plan, however, has not begun.

The Open Space Committee ends its work with several recommendations:

1. That the Selectmen create a permanent Open Space Committee whose charge is to implement the *Open Space Conservation Plan*. All land conservation work in Antrim should be under the jurisdiction of the permanent Open Space Committee. This work should include educating Antrim residents about land conservation and growth issues. The Committee, in carrying out its charge, should also seek out and raise as much funding as possible from all sources, including town, state, federal and private sources.

The Committee recommends that this new permanent Open Space Committee be a direct adjunct to the Board of Selectmen, being responsible to and reporting directly to the Board. The Committee further recommends that, in order to facilitate good communication between the permanent Open Space Committee and the Conservation Commission, that at least one member of the Conservation Commission be appointed to the permanent Open Space Committee.

2. A bond article should be placed on the warrant in 2006 requesting \$ 500,000 to be used to begin implementation of the *Open Space Conservation Plan*. This bond can be structured so that the issuance only occurs when needed (when money is to be spent on acquisition) and interest and principle payments begin only then. This kind of bond will require a 2/3 majority vote the first time it is placed on the warrant and, when subsequent portions are placed on the warrant in future years for appropriation purposes, a simple majority vote is required.

#### **APPENDIX**

#### 1. Open Space Public Involvement

#### **A. Survey** (55 responses received)

Question 1. Do you have suggestions for additional ways to use open space?

Numbers indicate how many surveys had that same response.

Education 4

Just leave it the way it is 2

Protect historically significant sites such

as old mills, cemeteries 2

Star gaze; astronomy 2

Sunrise

Sunset

Natural landscape features

Keep land natural

Town events/activities

Hiking

Biking

Fishing

Hunting

Ski/snowshoe

Picnic area

Dog park

Land management

Logging

Nature tours

Wildlife management

Habitat preservation

Gardens

**Botany** 

Forestry

Farming

**Fields** 

Roadways

No hunting

Protect land that abuts or links with

protected land in neighboring towns to

create tracts and greenways

Don't allow too much commercial or

real estate development, yet allow individuals to subdivide their large parcels of land with limits of size of

building lots(10-15 acres)

Cross country ski trail where

snowmobiles and ATV's are not

allowed; could be through developed

and undeveloped land

Prohibit all use of off-road vehicles,

including snowmobiles.

Old roadways and trails: access with

low impact

Limit hunting to nowhere near

residences

More recreational programs for adults

and seniors: guided walks, tennis lessons,

softball league

Question 2. Do you presently use open space land for any purposes? If so, what are they? Where is the land you use? (Either your own land or owned by others)

#### Purpose

Hike **10** Walk 6

Cross country ski 4

Snowshoe 3

Run 2

Mountain bike 2 Recreation 2

Nature observation 2

Hunt 2

Wildlife observation 2

Fish 2

Bird watching 2 Agriculture Gardening

#### Location

McCabe Forest 6 Gregg Lake 5

Willard Pond 3

Girl Scout Property 2 Meetinghouse Hill 2

Bridle Road 2

Balancing Rock area 2 White Cedar Swamp 2

And adjacent non-public land

Nahor/Patten Hill Cutter Land/West St. Whittemore Property Old railroad bed

Prospect St. Windsor Mountain Bald Mountain Robb Mountain Willard Mountain

Old Pound Road Hattie Brown Road

Campbell Pond/ Ashley Road

#### Question 3. What do you see as the three most important uses for open space?

Wildlife habitat 8

Recreation 6

Keep it open 3

Preserve rural character of town 3

Conservation 3
Education 3
Hiking 3
Beauty 3

Clean water 2

Non-motored recreation 2

Hunting 2

Clean air 3

(Doing) Nothing

Open land

Management

Maintain quality of life

Support property values by keeping

Antrim a desirable place to live

Nature preservation Protect environment

Encouraging healthy, active lifestyle Maintain clean air with forest cover

Mountain biking Snowmobiling Wildlife observation Community stability

Limit growth

Buffer

Wetlands protection

Maintain contiguous corridors of open

space

Question 4. Please indicate any specific areas in Antrim that you believe should be protected as open space and why.

#### General Categories:

Wetlands 7

Buffers around wetlands

Watersheds

Farmlands 5

Forest 4

Keeping a balance (ecologically) 3

Mountain areas 2

**Fields** 

Land that could be developed for housing and residential

Lakes

The most walkable land

No ATV's or snowmobiles: too traumatic for plants and animals

#### Specific Sites:

Corridor from Pierce Lake down to Rt. 202 including Campbell Pond and Cochran Brook, beaver ponds, and wetlands. 2

Cutter property off West St., originally targeted by Conservation Committee Antrim Woods Project

Open space along Rte 202 between Hillsboro and Antrim (Platt Farm, Chauncey

Farm) Should be a green buffer between the two towns to keep the villages distinct and separate

Platt's farmland

Chauncey's farmland

Tenney's farmland

Wetlands off Rt. 9

Open space on Rt. 9

Girl Scout camping area

North Branch River

Stacy Hill Rd. extension toward Loveren Mills Rd.

Former Hawthorne College

Open space around river

Gregg Lake

Empty lot in front of Post Office should be preserved as green space.

Gibson Mountain

Riley Mountain

#### **B. Public Meetings**

Results of Two Public Meetings on Open Space Priorities:

Mtg. #1 June 14, 2005 (11 non-committee members present plus two from press) Results:

Open Space Type Preferences

(\* indicates more than one person had this response)

Wetlands and watersheds

Stratified aquifers

- \* Farmland in river valley
- \* Forest for wildlife (larger game and travel corridors) accessible to people

Higher elevations- for vistas and as corridors and links between conserved lands Bottom lands

South facing slopes

Large blocks of undeveloped land (with no large structures in view)

Mountain tops (as energy spots)

Large blocks of forest for forest management

Cellar holes, mill sites, and other historical sites and accessibility to those sites

Prehistoric sites

It was also stated that:

growth should be near town to allow other areas to be protected land should be protected to attract business and recreation

#### **Specific Sites** in Antrim

Meeting House Hill

Area around Gregg Lake (the watershed)

West side of Antrim (rural conservation area)

**Great Brook** 

Contoocook River corridor land

North Branch corridor

Girl Scout property at Gregg Lake

Lovern Mills, white cedar swamp

North Branch Village

Education property/ North Branch (former college)

Campbell Pond

Route 9 business corridor

Whiting's property on Route 202

Peter Moore's backyard

Mtg #2 July 12, 2005 (9 non-committee members present plus two from press)

#### Results:

1: What kinds of land (open space) are most important to permanently protect? Input:

Significant wildlife habitat areas of town. Free from residential development.

Connecting Corridors between bodies of water

Areas of historical significance

Watershed recharge areas that empty into lakes and ponds

Playgrounds/recreation areas-hiking trails

Flood plain areas

Preserve or create attractive entrances to Antrim-green belt areas-positive first impressions for visitors to our community.

Agricultural land preservation

#### 2: What specific places in Antrim should be protected?

#### Input:

Route 9 and the entire North Branch Area-Educate people as to its great attributes.

Gibson Mountain/Campbell Pond/Pierce Lake Road area-whatever remains that is not for sale.

Gregg Lake and its surrounding large land parcels presently privately owned.

Girl Scout Camp-if it became available for sale.

Tuttle Mountain area

Revisit Rte 9 and its General Highway Business Zoning Classification

Consider the future impact of housing development(s) and commercial business that may spread toward Antrim on Rte 202.

Identify "springs" in wetland areas noted on Sensitive Resource Map

Protect the views from Cedar Swamp

Protect our night sky from light pollution

Develop and/or protect green space within the downtown-Town Pond, so-called (Great Brook behind Antrim Marketplace area). Preserve the aesthetic charm of our New England community.

Protect the scenic views that presently exist from Elm Avenue.

#### Comments on Antrim Open Space Committee draft report Public hearing - October 11, 2005

- 1. Zoning how does the Open Space Plan fit in with zoning?
- 2. Priorities within the yellow areas (what should be worked on first, etc)?
- 3. How do Open Space Committee and Conservation Commission work together on implementing the Plan?
- 4. Need to educate folks in Antrim about conservation easements and land protection.
- 5. Report says non-profits should hold conservation easements resulting from efforts to protect the priority lands in the report town should also be able to hold conservation easements too.

### Natural Resource Inventory maps

