SEACOAST RELIABILITY PROJECT AREA FORM



Photo 044) Madbury Road-Emerson Road Neighborhood – 4 Scotland Road ID: D-07, photo taken November 2015

Direction: W



Photo 045) Madbury Road-Emerson Road Neighborhood – 6-8 Scotland Road ID: D-07, photo taken November 2015

Direction: NW

SEACOAST RELIABILITY PROJECT AREA FORM




Photo 046) Madbury Road-Emerson Road Neighborhood – 8 Hampshire Avenue ID: D-07, photo taken November 2015

Direction: SW



Photo 047) Madbury Road-Emerson Road Neighborhood – 10 Hampshire Avenue ID: D-07, photo taken November 2015

Direction: W

SEACOAST RELIABILITY PROJECT AREA FORM



Photo 048) Madbury Road-Emerson Road Neighborhood – 7 Hampshire Avenue ID: D-07, photo taken November 2015

Direction: SE



Photo 049) Madbury Road-Emerson Road Neighborhood – 5 Emerson Road ID: D-07, photo taken November 2015

Direction: SE

SEACOAST RELIABILITY PROJECT AREA FORM



Photo 050) Madbury Road-Emerson Road Neighborhood – 7 Emerson Road ID: D-07, photo taken November 2015

Direction: SE



Photo 051) Madbury Road-Emerson Road Neighborhood – 17 Emerson Road ID: D-07, photo taken November 2015

Direction: NE

SEACOAST RELIABILITY PROJECT AREA FORM



Photo 052) Madbury Road-Emerson Road Neighborhood – 49 Edgewood Road ID: D-07, photo taken November 2015

Direction: WNW



Photo 053) Madbury Road-Emerson Road Neighborhood – 48 Edgewood Road ID: D-07, photo taken November 2015

Direction: SE

SEACOAST RELIABILITY PROJECT AREA FORM



Photo 054) Madbury Road-Emerson Road Neighborhood – 59 Edgewood Road ID: D-07, photo taken November 2015

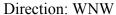




Photo 055) Madbury Road-Emerson Road Neighborhood – 61 Edgewood Road ID: D-07, photo taken November 2015

Direction: NW

SEACOAST RELIABILITY PROJECT AREA FORM



Photo 056) 22 Emerson Road – Fitts Farm ID: D-08, photo taken November 2015



Photo 057) Edgewood Road Area – Edgewood Road north of Davis Avenue ID: D-09, photo taken January 2016

Direction: N

SEACOAST RELIABILITY PROJECT AREA FORM



Photo 058) Edgewood Road Area – Davis Avenue ID: D-09, photo taken January 2016





Photo 059) Edgewood Road Area – Davis Avenue ID: D-09, photo taken January 2016

Direction: W



Photo 060) Edgewood Road Area – Davis Avenue ID: D-09, photo taken January 2016

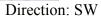




Photo 061) Edgewood Road Area – Meadow Road ID: D-09, photo taken January 2016



Photo 062) Edgewood Road Area – Meadow Road ID: D-09, photo taken January 2016





Photo 063) Edgewood Road Area – Meadow Road ID: D-09, photo taken January 2016



Photo 064) Edgewood Road Area – Meadow Road ID: D-09, photo taken January 2016

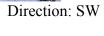




Photo 065) 1 Fairchild Drive ID: D-10, photo taken January 2016



Photo 066) Madbury-Bagdad Road Area – Madbury Road ID: D-11, photo taken January 2016





Photo 067) Madbury-Bagdad Road Area – Madbury Road ID: D-11, photo taken January 2016



Photo 068) Madbury-Bagdad Road Area – Madbury Road ID: D-11, photo taken January 2016

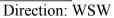




Photo 069) Madbury-Bagdad Road Area – Madbury Road ID: D-11, photo taken January 2016

SEACOAST RELIABILITY PROJECT AREA FORM



Photo 070) Madbury-Bagdad Road Area – Madbury Road ID: D-11, photo taken January 2016



Photo 071) Madbury-Bagdad Road Area – Madbury Road ID: D-11, photo taken January 2016

Direction: SE

Direction: SE

SEACOAST RELIABILITY PROJECT AREA FORM



Photo 072) Fraternity, Sorority, and Student Housing Area – Madbury Road at Garrison Avenue

Direction: SE

ID: D-12, photo taken January 2016



Photo 073) Fraternity, Sorority, and Student Housing Area – Garrison Avenue at Strafford Avenue
Direction: S

ID: D-12, photo taken January 2016

SEACOAST RELIABILITY PROJECT AREA FORM



Photo 074) Fraternity, Sorority, and Student Housing Area – Strafford Avenue ID: D-12, photo taken January 2016





Photo 075) Fraternity, Sorority, and Student Housing Area – Strafford Avenue ID: D-12, photo taken January 2016

Direction: SW

SEACOAST RELIABILITY PROJECT AREA FORM

University of New Hampshire



Photo 076) UNH Woodman Horticultural Farm – 10 Spinney Lane ID: D-13, photo taken August 2015





Photo 077) UNH Woodman Horticultural Farm, Woodman cemetery ID: D-14, photo taken August 2015

Direction: SSE

SEACOAST RELIABILITY PROJECT AREA FORM



Photo 078) UNH Thompson – School Greenhouses from Mast Road Extension ID: D-17, photo taken June 2015

Direction: W



Photo $0\overline{79}$) UNH Thompson School – Putnam Hall, Mast Road Extension ID: D-17, photo taken June 2015

SEACOAST RELIABILITY PROJECT AREA FORM



Photo 080) Mast Road Extension – UNH Transit and Visitor Center ID: D-17, photo taken June 2015



Photo 081) UNH Thompson School – Cole and Barton Halls, Mast Road Extension ID: D-17, photo taken June 2015

Direction: E

SEACOAST RELIABILITY PROJECT AREA FORM



Photo 082) UNH Thompson School from Main Street-North Drive rotary ID: D-17, photo taken June 2015

Direction: NW



Photo 083) UNH Thompson School – Skogland Livestock Activities Center and Horse Barn

Direction: NE

SEACOAST RELIABILITY PROJECT AREA FORM



Photo 084) UNH Thompson School – Greenhouses from Main Street ID: D-17, photo taken December 2015



Photo 085) UNH Thompson School – Old Dairy Barn ID: D-17, photo taken December 2015

Direction: ENE



Photo 086) UNH Thompson School – Smith Equine Center from Main Street ID: D-17, photo taken June 2015

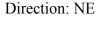




Photo 087) UNH Thompson School – Spinney Lane and Mast Road Extension – Mast Road Apartments
Direction: NNE



Photo 088) UNH Thompson School – Light Horse Classroom, Mast Road Extension ID: D-17, photo taken December 2015

Direction: SW



Photo 089) UNH Thompson School – Farm Services Buildings, Mast Road Extension ID: D-17, photo taken December 2015

Direction: N

SEACOAST RELIABILITY PROJECT AREA FORM



Photo 090) Woodman Cemetery ID: D-18, photo taken December 2015



Photo 091) Main Street Bridge over Railroad, Boston and Maine Railroad Western Division Historic District Direction: S

ID: D-19, photo taken June 2015

Direction: N

Direction: NNE

AREA **F**ORM



Photo 092) Durham UNH Railroad Station Boston and Maine Railroad Western Division Historic
District Direction: NW
ID: D-20, photo taken June 2015



Photo 093) Durham-UNH Railroad Station, from Main Street Bridge ID: D-20, photo taken June 2015

SEACOAST RELIABILITY PROJECT AREA FORM



Photo 094) Durham-UNH Railroad Station and Main Street Bridge ID: D-20 (and bridge D-19), photo taken June 2015



Photo 095) UNH – 145 Main Street – Fieldhouse/Lundholm Gymnasium ID: D-21, photo taken January 2016

Direction: SW

Direction: SSW

Direction: ESE

AREA FORM



Photo 096) UNH – Stadium and Field House ID: D-21, photo taken June 2015



Photo 097) UNH – Stadium and football field ID: D-21, photo taken June 2015



Photo 098) UNH – 131 Main Street – Nesmith Hall ID: D-21, photo taken June 2015



Photo 099) UNH – Nesmith Hall ID: D-21, photo taken June 2015



Photo 100) UNH – 124 Main Street – New Hampshire Hall ID: D-21, photo taken December 2015





Photo 101) UNH – Main Street – Congreve Hall ID: D-21, photo taken December 2015

SEACOAST RELIABILITY PROJECT AREA FORM



Photo 102) UNH – Quadrangle Main Street – Thompson Hall, Murkland Hall ID: D-21, photo taken December 2015



Photo 103) UNH – Main Street – Thompson Hall (DUR0010, on National Register) ID: D-22, photo taken December 2015

Direction: S



Photo 104) UNH – Main Street – Smith Hall to right; Scott to left ID: D-21, photo taken December 2015





Photo 105) UNH – Main Street – Hamilton Smith Hall ID: D-21, photo taken December 2015



Photo 106) UNH – Main Street – Fairchild Hall ID: D-21, photo taken December 2015





Photo 107) UNH – College Road – Taylor Hall ID: D-21, photo taken December 2015

SEACOAST RELIABILITY PROJECT AREA FORM



Photo 108) UNH – Library Way – Service Building and Heating Plant ID: D-21, photo taken June 2015



Photo 109) UNH – Rear of Heating Plant, railroad tracks at right ID: D-21, photo taken June 2015

Direction: S

SEACOAST RELIABILITY PROJECT AREA FORM



Photo 110) UNH – College Road – Zais Hall ID: D-21, photo taken January 2016



Photo 111) UNH – College Road – Service Building ID: D-21, photo taken January 2016

Direction: SW



Photo 112) UNH – College Road – Service Building ID: D-21, photo taken January 2016






Photo 113) UNH – College Road – Zais Hall to left, Rudman right ID: D-21, photo taken December 2015

SEACOAST RELIABILITY PROJECT AREA FORM



Photo 114) UNH – College Road – Hewitt Hall ID: D-21, photo taken December 2015

Direction: NE



Photo 115) UNH – College Road – Morse Hall ID: D-21, photo taken June 2015

Direction: NE



Photo 116) UNH – Handler Hall, railroad tracks at right ID: D-21, photo taken June 2015





Photo 117) UNH – McDaniel Drive – Forest Park Apartments ID: D-21, photo taken December 2015



Photo 118) UNH – Academic Way – Kingsbury Hall ID: D-21, photo taken December 2015





Photo 119) UNH – McDaniel Drive – Parsons Hall ID: D-21, photo taken December 2015

SEACOAST RELIABILITY PROJECT AREA FORM



Photo 120) UNH – Academic Way – Paul Creative Arts ID: D-21, photo taken January 2016



Photo 121) UNH – Academic Way – McConnell Hall ID: D-21, photo taken December 2015

Direction: W



Photo 122) UNH – corner of Academic Way and Quad Way – Hitchcock Hall ID: D-21, photo taken December 2015





Photo 123) UNH – Colovos Road – Chase Ocean Engineering ID: D-21, photo taken December 2015

SEACOAST RELIABILITY PROJECT AREA FORM



Photo 124) UNH – 22 Colovos Road – Ritzman Hall ID: D-21, photo taken December 2015



Photo 125) Waterworks Road – Waterworks ID: D-25, photo taken December 2015

Direction: W

SEACOAST RELIABILITY PROJECT AREA FORM



Photo 126) Waterworks Road – Waterworks ID: D-25, photo taken December 2015



Photo 127) Main Street – Downtown Durham Outside Project Area, photo taken December 2015

Direction: E

SEACOAST RELIABILITY PROJECT AREA FORM



Photo 128) Mill Road Historic Area – 15 and 17 Mill Road ID: D-27, photo taken December 2015



Photo 129) Mill Road Historic Area – 20, 18, 14 Mill Road ID: D-27, photo taken December 2015

Direction: NNE

SEACOAST RELIABILITY PROJECT AREA FORM




Photo 130) Mill Road Historic Area – 28 Mill Road ID: D-27, photo taken December 2015



Photo 131) Mill Road Historic Area –Mill Road ID: D-27, photo taken December 2015

Direction: SW

SEACOAST RELIABILITY PROJECT AREA FORM



Photo 132) Mill Road Historic Area – 48 Mill Road corner McDaniel Drive ID: D-27, photo taken December 2015

Direction: NE



Photo 133) Mill Road Historic Area – 50 Mill Road ID: D-27, photo taken December 2015

Direction: NW

SEACOAST RELIABILITY PROJECT AREA FORM



Photo 134) Mill Road Historic Area – 63 Mill Road ID: D-27, photo taken December 2015



Photo 135) Mill Road Historic Area – 68 Mill Road ID: D-27, photo taken December 2015

Direction: NW



Photo 136) Mill Road Historic Area – 70 Mill Road ID: D-27, photo taken December 2015

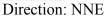




Photo 137) 74 Mill Road ID: D-29, photo taken December 2015

SEACOAST RELIABILITY PROJECT AREA FORM



Photo 138) 74 Mill Road – Mill Site ID: D-29, photo taken December 2015





Photo 139) Faculty Housing Development – Thompson Lane ID: D-30, photo taken December 2015

Direction: N

SEACOAST RELIABILITY PROJECT AREA FORM



Photo 140) Faculty Housing Development – 13 Garden Lane ID: D-30, photo taken December 2015





Photo 141) Faculty Housing Development – 17 Thompson Lane ID: D-30, photo taken December 2015

Direction: SE



Photo 142) Faculty Housing Development – 46 Oyster River Road ID: D-30, photo taken December 2015

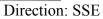




Photo 143) Faculty Housing Development – 34 Oyster River Road ID: D-30, photo taken December 2015

SEACOAST RELIABILITY PROJECT AREA FORM



Photo 144) Faculty Housing Development – 15 Oyster River Road ID: D-30, photo taken December 2015



Photo 145) Faculty Housing Development – 5 Valentine Hill Road ID: D-30, photo taken December 2015

Direction: NE

Direction: ESE



Photo 146) Faculty Housing Development – 17 Valentine Hill Road ID: D-30, photo taken December 2015





Photo 147) 3 Foss Farm Road – Stevens House ID: D-31, photo taken December 2015



Photo 148) 3 Foss Farm Road – Stevens House and barn ID: D-31, photo taken December 2015





Photo 149) Mill Road/Woodridge Development – 87 Mill Road ID: D-32, photo taken December 2015

SEACOAST RELIABILITY PROJECT AREA FORM



Photo 150) Mill Road/Woodridge Development – 89 Mill Road ID: D-32, photo taken December 2015



Photo 151) Mill Road/Woodridge Development – 2 Woodridge Road ID: D-32, photo taken December 2015

Direction: N

SEACOAST RELIABILITY PROJECT AREA FORM



Photo 152) Mill Road/Woodridge Development – 44 Woodridge Road ID: D-32, photo taken December 2015

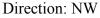




Photo 153) Mill Road/Woodridge Development – 33 Woodridge Road ID: D-32, photo taken December 2015

Direction: SW



Photo 154) Woodridge/Mill Road Development – 21Woodridge Road ID: D-32, photo taken December 2015





Photo 155) Mill Road/Woodridge Development – 93 Mill Road ID: D-32, photo taken December 2015

SEACOAST RELIABILITY PROJECT AREA FORM



Photo 156) Mill Road/Woodridge Development – 95 Mill Road ID: D-32, photo taken December 2015





Photo 157) 90 Bennett Road – Thompson Inn (Highland Farm) ID: Outside Project Area, photo taken December 2015

Direction: NE

SEACOAST RELIABILITY PROJECT AREA FORM



Photo 158) 90 Bennett Road – Thompson Inn (Highland Farm) ID: Outside Project Area, photo taken December 2015



Photo 159) 64 Bennett Road ID: D-40, photo taken January 2016

Direction: N

SEACOAST RELIABILITY PROJECT AREA FORM




Photo 160) 62 Bennett Road ID: D-41, photo taken November 2015



Photo 161) Bennett Road Railroad Bridge, B&M Railroad Western Division Historic District

Direction: N

SEACOAST RELIABILITY PROJECT AREA FORM



Photo 162) Newmarket-Bennett Road Farms Historic District – 3 Bennett Road, Mooney-Beaudette Farm Direction: SW

ID: D-44, photo taken August 2015



Photo 163) Newmarket-Bennett Road Farms Historic District – 4 Bennett Road, Mooney-Moriarty House Direction: N

ID: D-44, photo taken November 2015

SEACOAST RELIABILITY PROJECT AREA FORM




Photo 164) Newmarket-Bennett Road Farms Historic District – Longmarsh Road – Mooney Cemetery Direction: NNW

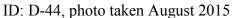




Photo 165) Newmarket-Bennett Road Farms Historic District – 181 Newmarket Road, Dame-Beddard Farm Direction: ENE

ID: D-44, photo taken August 2015

SEACOAST RELIABILITY PROJECT AREA FORM



Photo 166) Newmarket-Bennett Road Farms Historic District – 127 Newmarket Road (DUR0013)

Direction: NE

ID: D-45, photo taken August 2015



Photo 167) Newmarket-Bennett Road Farms Historic District – 110 Newmarket Road (DUR0012)

Direction: W



Photo 168) Newmarket-Bennett Road Farms Historic District – 97 Newmarket Road – Thompson-Pierre Hamel Farm (DUR0011)

Direction: SE ID: D-48, photo taken January 2016



Photo 169) Newmarket-Bennett Road Farms Historic District – 97 Newmarket Road – Thompson-Pierre Hamel Farm (DUR0011)

Direction: SE ID: D-48, photo taken January 2016

SEACOAST RELIABILITY PROJECT AREA FORM



Photo 170) 125 Longmarsh Road ID: D-49, photo taken November 2015



Photo 171) 229 Longmarsh Road ID: D-50, photo taken November 2015

Direction: N

SEACOAST RELIABILITY PROJECT AREA FORM



Photo 172) Wedgewood Development – 29 Pinecrest Lane ID: D-51, photo taken November 2015



Photo 173) Wedgewood Development – 33 Pinecrest Lane ID: D-51, photo taken November 2015

Direction: SE

Direction: ESE



Photo 174) Wedgewood Development – 2 Denbow Road ID: D-51, photo taken November 2015

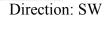




Photo 175) 26 Mathes Cove Road ID: D-53, photo taken November 2015

SEACOAST RELIABILITY PROJECT AREA FORM



Photo 176) 15 Langley Road ID: D-55, photo taken November 2015



Photo 177) 15 Langley Road ID: D-55, photo taken November 2015

Direction: NNW

SEACOAST RELIABILITY PROJECT AREA FORM



Photo 178) 50 Langley Road ID: D-56, photo taken November 2015



Photo 179) Colony Cove Area – 28 and 26 Colony Cove Road ID: D-57, photo taken November 2015

Direction: SW

Direction: ENE

SEACOAST RELIABILITY PROJECT AREA FORM




Photo 180) Colony Cove Area – 20 Colony Cove Road ID: D-57, photo taken November 2015



Photo 181) 38 and 40 Durham Point Road ID: D-58, photo taken November 2015

Direction: SSE

SEACOAST RELIABILITY PROJECT AREA FORM



Photo 182) 129 Durham Point Road ID: D-60, photo taken November 2015





Photo 183) 177 Durham Point Road ID: D-61, photo taken November 2015

Direction: NE

SEACOAST RELIABILITY PROJECT AREA FORM




Photo 184) 177 Durham Point Road ID: D-61, photo taken November 2015



Photo 185) Durham Point Historic Area – 250 Durham Point Road – Durham Point Schoolhouse

Direction: W

SEACOAST RELIABILITY PROJECT AREA FORM



Photo 186) Durham Point Historic Area – 247 and 253 Durham Point Road ID: D-62, photo taken November 2015

Direction: SSE



Photo 187) Durham Point Historic Area – 247 Durham Point Road – Langley House ID: D-62, photo taken November 2015

Direction: NE



Photo 188) Durham Point Historic Area – 253 Durham Point Road – Colony Cove House Direction: NE ID: D-62, photo taken November 2015



Photo 189) Durham Point Historic Area – 260 Durham Point Road ID: D-62, photo taken November 2015